

CITY COUNCIL Regular Meeting

City Councillor Joseph A. DelGrosso City Council Chamber – 2nd Floor Revere City Hall Revere, MA 02151 Calendar Monday, February 26, 2024, 6:00 PM

5:00PM Zoning Sub-Committee Meeting

Salute to the Flag

1.

Roll Call of Members

- 2. Approval of the Journal of the Regular Meeting of February 12, 2024
- 3. **<u>24-056</u>** The Revere Police Traffic Division will appear before the City Council to discuss the regulations concerning small motorized bikes and scooters. The vehicles have become a serious safety hazard to drivers and pedestrians.

Public Hearings

- 4. **24-081** Hearing called as ordered on the application of Arfaat S. Ali, 35 Francis Street, Revere, MA 02151 requesting a special permit from the Revere City Council to enable the appellant to modify an existing non-conforming 4-family structure by increasing the number of bedrooms in each unit at 35 Francis Street, Revere, MA 02151.
- 5. <u>24-082</u> Hearing called as ordered on the application of Jewel Saeed, 55 Berkshire Street, Swampscott, MA 01907, requesting a special permit from the Revere City Council to reconstruct and expand an existing non-conforming structure, by razing the existing structure and constructing a 5-story boutique hotel containing approximately 104 rooms and 32 parking spaces at 185 Squire Road, Revere, MA 02151.
- 6. <u>24-061</u> Hearing called as ordered on An Ordinance Providing for Interpretation Services for Public Meetings and Public Documents. (language attached)
- 7. **<u>24-083</u>** Hearing called as ordered on the application Kevin Roseberg, Expose Signs & Graphics, 3 Landing Lane, Hopedale, MA 01747 requesting permission to install awning at 250 Broadway, Revere, MA 02151.
- 8. **24-064** Hearing called as ordered on an emergency loan order in the amount of \$3,000,000 for the Oak Island / MBTA Railroad Crossing Project CWSRF No. 18903
- 9. <u>24-084</u> Hearing called as ordered on petition submitted by National Grid and Verizon to install a jointly owned pole on Washburn Avenue in accordance with Plan #29154577.
- 10. **24-085** Hearing called as ordered on a petition submitted by National Grid to install three poles on Washburn Avenue for future MBTA station supply primary risers in accordance with Plan #29154577.

Zoning Sub-Committee Report

- 11. **24-028** Zoro, LLC, 1040-1048 North Shore Road, Unit B2, Revere, MA 02151 requesting a special permit from the Revere City Council for the reconstruction, alteration, and extension of the preexisting non-conforming residential use and structure for the purpose of constructing a four-story, eleven unit residential apartment building at 1473 North Shore, Revere, MA 02151.
- 12. **<u>24-022</u>** Motion presented by Councillor Silvestri, Councillor McKenna: That the City Council order to a public hearing, A Zoning Ordinance Relative to Home-Based Childcare. (see attachment for language)

Communications

- 13. **24-086** Communication from the City Policy Writer and Analyst relative to an ordinance amending the term of the Superintendent of Public Works of the City of Revere.
- 14. **<u>24-087</u>** Communication from the City Auditor relative to the transfer of Free Cash to RHS Stabilization Fund.
- 15. **<u>24-088</u>** Communication from the City Auditor relative to the Certification of Free Cash June 30th 2023.

Motions

- 16. **24-089** Motion presented by Councillor Guarino-Sawaya: That the Mayor be requested to direct the City's Communications Liason to translate all pamphlets and public notification documents into Italian.
- 17. **24-090** Motion presented by Councillor Guarino-Sawaya: That the City Council award a Certificate of Commendation to Officer Peachey Chhom and Officer Kenan Resic in recognition of their quick thinking actions to track down an individual involved in a financial scam aimed at senior citizens and return thousands of dollars in stolen money to a local couple.
- 18.24-091Motion presented by Councillor Argenzio: That the City Council order to a public
hearing, An Ordinance Further Amending Food Truck Regulations. (attached)
- 19. **24-092** Motion presented by Councillor Argenzio: That the Mayor and Chief of Infrastructure Don Ciaramella be requested to return the Water & Sewer discount program for seniors to last year's rate structure as follows: 30% discount for consumption of 30,000 gallons or less, 20% discount for consumption of 30,001 to 70,000 gallons, and 10% discount for consumption of 70,001 gallons or more.

City Council – Regular Meeting

- 20. **24-093** Motion presented by Councillor Zambuto: That the City Council President be requested to direct all sub-committee chairs to limit deliberations at their sub-committee meetings to only members of the sub-committee and the participating public so as not to violate the Open Meeting Law. When Councillors, who are not members of a sub-committee, are allowed by a sub-committee chair to deliberate at sub-committee meetings they are effectively creating a quorum of the City Council as opposed to a quorum of the sub-committee. The appropriate time for a Councillor to deliberate on a matter not within their sub-committee's jurisdiction is when a sub-committee report is given by a chair during a regular City Council meeting.
- 21. **<u>24-094</u>** Motion presented by Councillor Guarino-Sawaya: That the Mayor request the Traffic Division to investigate the feasibility of installing a speed bump on Oak Island Street as a matter of public safety.
- 22. **<u>24-095</u>** Motion presented by Councillor Guarino-Sawaya: That the Mayor request the Police Department to install a traffic camera at the end of Oak Island Street at Revere Beach Boulevard to deter motorists from making an illegal left turn from the boulevard onto Oak Island Street.
- 23. **<u>24-096</u>** Motion presented by Councillor Haas, Councillor McKenna: That the Mayor request the Police Department to place a portable speed radar sign (for the span of one month while switching directions after two weeks) on Winthrop Avenue along the stretch that runs from Sonny Myer's Park to Broadway to collect data to see if a digital speed limit sign is necessary.
- 24. **<u>24-097</u>** Motion presented by Council President Cogliandro: That the City Council award Certificates of Commendation to the Middle School Girls' Basketball team and their coach for winning this year's GBL Championship with an undefeated record of 12-0.

Late Communications

- 25. **<u>24-098</u>** Late Communication from Julie DeMauro requesting a letter from the City Council in support of the City of Revere's application to the American Infrastructure With Sustainability and Equity Grant Program.
- 26. **<u>24-099</u>** Late Communication from Brian Dakin, Senior Project Manager, LeftField providing an update on the Revere High School project schedule summary.

CITY COUNCIL Regular Meeting

City Councillor Joseph A. DelGrosso City Council Chamber Journal Monday, February 12, 2024

Regular Meeting of the City Council was called to order at 6:00 PM. City Council President Anthony Cogliandro presiding.

Salute to the Flag

1 Roll Call of Members

Attendee Name	Title	Status	Arrived
Paul Argenzio	Councillor	Present	
Chris Giannino	Councillor	Present	
Angela Guarino-Sawaya	Councillor	Present	
Robert J. Haas	Councillor	Present	
Juan Pablo Jaramillo	Councillor	Late	6:02 PM
Michelle Kelley	Councillor	Present	
Joanne McKenna	Councillor	Present	
Ira Novoselsky	Councillor	Late	6:09 PM
Marc Silvestri	Councillor	Present	
Anthony T. Zambuto	Councillor	Present	
Anthony Cogliandro	City Council President	Present	

2 Approval of the Journal of the Regular Meeting of January 29, 2024

RESULT: ACCEPTED

Communications

Council President Cogliandro requested suspension of rules for the purpose of taking up Council Order 24-063 out of order.

3 <u>24-063</u> Communication from the Election Commissioner requesting approval of the warrant for March 5, 2024 Presidential Primary.

Election Commissioner Paul Fahey addressed the City Council.

"SHALL THE CITY COUNCIL APPROVE THE WARRANT FOR THE MARCH 5, 202 PRESIDENTIAL PRIMARY?"

RESULT: ORDERED - VOICE VOTE

Certificate Presentations

2

4 <u>24-047</u> Motion presented by Councillor Guarino-Sawaya: That the City Council award a Certificate of Commendation to Lisa Cutting, owner of Oceanview Kennel, for her dedication to the animals of our community. Lisa is always available when the Police Department calls for assistance in picking up stray dogs and even wildlife.

Councillor Guarino-Sawaya presented the Certificate of Commendation to Lisa Cutting.

RESUI	L T:	PLACED ON FILE
5	<u>24-053</u>	Motion presented by Councillor Jaramillo, Councillor Haas: That the City Council award a Certificate of Commendation to Carol A. Tye in recognition of her life-long dedication to the City of Revere, its students, civic life, and public education throughout her career as a school teacher, union president, Superintendent of Public Schools, and School Committeewoman. Ms. Tye has exhibited selfless and tireless devotion to the City's public education system, and has built the foundation for educational and civic progress in the City.

Councillors Haas and Jaramillo presented the Certificate of Commendation to Carol A. Tye.

RESULT: PLACED ON FILE

Communications

Councillor Novoselsky requested suspension of the rules for the purpose of taking up Council Orders 24-064 and 24-065.

6 <u>24-064</u> Communication from the Chief Financial Officer requesting a public hearing on an emergency loan order in the amount of \$3,000,000 for the Oak Island / MBTA Railroad Crossing Project CWSRF No. 18903

Rich Viscay, Director of Finance addressed the City Council on the loan order.

Proposed Loan Order Oak Island / MBTA Railroad Crossing Construction Project - CW 18903

That \$3,000,000 is appropriated to pay costs of the Oak Island / MBTA Railroad Crossing Construction Project (CW 18903), including the removal and replacement of the existing water main and sewer line located directly below this MBTA crossing, including the payment of all costs incidental and related thereto and any other related costs or expenses thereof as defined in G.L. c.29C, Section 1; that to meet this appropriation the Treasurer, with the approval of the Mayor, is authorized to borrow said amount under and pursuant to G.L. c.44, Section 7(1) or Section 8(14) and/or G.L. c.29C, or pursuant to any other enabling authority, and to issue bonds or notes of the City therefor; that the Treasurer with the approval of the Mayor is authorized to borrow all or a portion of such amount from the Massachusetts Clean Water Trust (the Trust") established under G.L. c. 29C and in connection therewith to enter into a financing agreement

and/or security agreement with the Trust and otherwise to contract with the Trust and the Department of Environmental Protection ("DEP") with respect to such loan and for any federal or state aid that may be available for the project or for the financing thereof; and that the Mayor is authorized to enter into any agreements with the DEP, to expend all funds available for the project, and to take any other actions necessary to carry out the project.

That the Treasurer is authorized to file an application with the appropriate officials of The Commonwealth of Massachusetts (the "Commonwealth") to qualify under G.L. c. 44A of any and all bonds of the City authorized to be borrowed pursuant to this loan order, and to provide such information and execute such documents as such officials of the Commonwealth may require in connection therewith.

RESULT:	ORDERED TO PUBLIC HEARING - CC	Next: 2/26/2024 6:00 PM

7 <u>24-065</u> Communication from the Chief Financial Officer requesting approval of a Resolution relative to the Lead Service Line Inventory & Replacement Program.

Nick Rystrom, City Engineer addressed the City Council on the Resolution

A RESOLUTION TO FILE AND ACCEPT GRANTS WITH AND FROM THE COMMONWEALTH OF MASSACHUSETTS, DEPARTMENT OF ENVIRONMENTAL PROTECTION AND THE MASSACHUSETTS CLEAN WATER TRUST FOR THE CITY'S LEAD SERVICE LINE INVENTORY AND REPLACEMENT PROGRAM

WHEREAS, the City of Revere (the "City") is developing its Lead Service Line Replacement Program (the Project");

WHEREAS, the Project entails developing a service line inventory for the City's approximately 12,000 service lines by gathering, reviewing, and compiling the City's existing electronic service line material information;

WHEREAS, The Massachusetts Department of Environmental Protection ("MassDEP") and the Massachusetts Clean Water Trust (the "Trust"), pursuant to M.G.L. c. 21 and c. 29C are authorized to make loans and grants to municipalities for the purpose of funding planning and construction activities relative to Water Pollution Abatement Projects and Drinking Water Projects; and

WHEREAS, the City believes it would be in the public interest to file a loan or grant application (each, an "Application");

NOW, THEREFORE, BE IT RESOLVED:

1. That the Mayor is hereby authorized on behalf of the City to file applications and execute agreements for grant and/or loan assistance as well as furnishing such information, data and documents pertaining to the City for a grant(s) and/or Loan(s) as may be required;

and otherwise to act as the authorized representative of the City in connection with the Application;

- 2. That the purpose of said loan(s)/grant(s), if awarded, shall be to fund planning activities; and
- 3. That if said award is made the City agrees to pay those costs which constitute the required City's share of the project cost; and
- 4. That this resolution shall take effect upon passage.

RESULT: ORDERED - VOICE VOTE

Motions

Councillor Kelley requested that Council Order 24-072 be taken out of order as a constituent is in the Chambers who may wish to speak on the matter.

8 <u>24-072</u> Motion presented by City Councillor Kelley, City Councillor Giannino: That the Mayor be requested to take by eminent domain, Lot 131 at 71 Sherman Street (Map 29, Block 433C, Parcel 6) as a matter of public safety.

Councillor Kelley requested that this matter be taken up tonight for a vote.

Councillor Zambuto offered a substitute motion to refer the matter to a joint committee of Zoning and Ways & Means for further discussion on the potential cost.

Councillor Zambuto's substitute motion is now on the floor:

Councillors Argenzio, Giannino, Haas, McKenna, Novoselsky, Zambuto, and President Cogliandro voting "YES". Councillors Guarino-Sawaya, Jaramillo, Kelley, and Silvestri voting "NO".

Councillor Zambuto's substitute motion prevails and matter is referred to a joint committee of Zoning and Ways & Means.

Unfinished Business

9 <u>24-033</u> Petition by National Grid and Verizon to install a jointly owned pole on Winthrop Avenue near Revere Beach Parkway in accordance with the plan on file. (Plan #30867366)

"SHALL THE CITY COUNCIL GRANT THE RELIEF REQUESTED BY NATIONAL GRID AND VERIZON?"

Zoning Sub-Committee Report (Feb. 5, 2024)

10 <u>23-263</u> Nicholas Giacobbe, 164 Harris Street, Revere, MA requesting a special permit from the Revere City Council to modify a nonconforming use by restoring an abandoned pre-existing dwelling unit in the rear of the property at 164 Harris Street, Revere, MA 02151.

"SHALL THE CITY COUNCIL ALLOW THE PETITIONER TO WITHDRAW THE SPECIAL PERMIT APPLICATION WITHOUT PREJUDICE?"

RESULT:	WITHDRAWN WITHOUT PREJUDICE [UNANIMOUS]
AYES:	Argenzio, Giannino, Guarino-Sawaya, Haas, Jaramillo, McKenna, Novoselsky, Zambuto,
	Cogliandro
ABSENT:	Kelley, Silvestri

11 <u>24-029</u> Parkway Homes Owner, LLC, 300 Washington Street, Suite 850, Newton, MA 02458 requesting a Planned Unit Development special permit and a special permit for the increase in Floor Area Ratio of up to 3.0 within the TED District to enable the appellant to construct a mixed-used development consisting of 250 residential apartment units and 1 commercial unit at 418 Revere Beach Parkway, and 2, 12, 16 Pratt Street, Revere, MA 02151. (application is available for public inspection in the Office of the City Clerk, 281 Broadway, Revere, MA 02151 or www.revere.org/departments/city-clerk)

"SHALL THE CITY COUNCIL GRANT THE RELIEF REQUESTED SUBJECT TO THE PROJECT REVIEW BOARD CONDITIONS AS AMENDED BY THE ZONING SUB-COMMITTEE?"

RESULT:	ORDERED - ROLL CALL [10 TO 1]
AYES:	Argenzio, Giannino, Guarino-Sawaya, Haas, Jaramillo, McKenna, Novoselsky, Silvestri,
	Zambuto, Cogliandro
NAYS:	Kelley

Appointments Sub-Committee Report

12 <u>24-008</u> Communication from the Mayor relative to the reappointment of various board & commission members.

It is noted that the following re-appointments have been withdrawn as the individuals have either resigned or cannot commit to the appointment at this time: Qin Li, Asmaa Abou-Fouda, Robert Brown, and Kirsten Green.

Councillor Argenzio is recorded as recused on the re-appointment of Savanah Carlson, Cultural Council.

RESULT: AYES: ABSENT:		ORDERED - ROLL CALL [UNANIMOUS] Argenzio, Giannino, Guarino-Sawaya, Haas, Jaramillo, Kelley, McKenna, Novoselsky, Silvestri, Cogliandro Zambuto
13 <u>2</u> 4	<u>4-009</u>	Communication from the Mayor relative to the appointment of Don Martelli to the Library Board of Trustees.
RESULT: AYES: ABSENT:		ORDERED - ROLL CALL [UNANIMOUS] Argenzio, Giannino, Guarino-Sawaya, Haas, Jaramillo, Kelley, McKenna, Novoselsky, Silvestri, Cogliandro Zambuto
14 <u>2</u>	<u>4-010</u>	Communication from the Mayor relative to the appointment of Somaya Laroussi to the Human Rights Commission.
RESULT: AYES: ABSENT:		ORDERED - ROLL CALL [UNANIMOUS] Argenzio, Giannino, Guarino-Sawaya, Haas, Jaramillo, Kelley, McKenna, Novoselsky, Silvestri, Cogliandro Zambuto
15 <u>2</u> 4	<u>4-011</u>	Communication from the Mayor relative to the appointment of Hector Rivera to the Planning Board.
RESULT: AYES: ABSENT:		ORDERED - ROLL CALL [UNANIMOUS] Argenzio, Giannino, Guarino-Sawaya, Haas, Jaramillo, Kelley, McKenna, Novoselsky, Silvestri, Cogliandro Zambuto
16 <u>2</u>	<u>4-012</u>	Communication from the Mayor relative to the appointment of Hal Abrams to the Planning Board.
RESULT: AYES: ABSENT:		ORDERED - ROLL CALL [UNANIMOUS] Argenzio, Giannino, Guarino-Sawaya, Haas, Jaramillo, Kelley, McKenna, Novoselsky, Silvestri, Cogliandro Zambuto
17 <u>2</u> 4	<u>4-013</u>	Communication from the Mayor relative to the appointment of Herby Jean-Baptiste to the Human Rights Commission.

RESULT AYES: ABSENT		ORDERED - ROLL CALL [UNANIMOUS] Argenzio, Giannino, Guarino-Sawaya, Haas, Jaramillo, Kelley, McKenna, Novoselsky, Silvestri, Cogliandro Zambuto
18	<u>24-014</u>	Communication from the Mayor relative to the appointment of Wilson Correa to the Conservation Commission.
RESULI AYES: ABSENI		ORDERED - ROLL CALL [UNANIMOUS] Argenzio, Giannino, Guarino-Sawaya, Haas, Jaramillo, Kelley, McKenna, Novoselsky, Silvestri, Cogliandro Zambuto
19	<u>24-015</u>	Communication from the Mayor relative to the appointment of Matt Wolfer to the Affordable Housing Trust Fund Board of Trustees.
RESULI AYES: ABSENI		ORDERED - ROLL CALL [UNANIMOUS] Argenzio, Giannino, Guarino-Sawaya, Haas, Jaramillo, Kelley, McKenna, Novoselsky, Silvestri, Cogliandro Zambuto
20	<u>24-026</u>	Communication from the Mayor relative to the appointment of John Stamatopoulos to the Planning Board.
RESULT AYES: ABSENT		ORDERED - ROLL CALL [UNANIMOUS] Argenzio, Giannino, Guarino-Sawaya, Haas, Jaramillo, Kelley, McKenna, Novoselsky, Silvestri, Cogliandro Zambuto
21	<u>24-037</u>	Communication from the Mayor relative to the appointment of Derek Martinez to the Public Art Commission.
RESULT	ſ:	REFERRED TO APPOINTMENTS
22	<u>24-042</u>	Communication from the Mayor relative to the appointment of Fr. Wellington to the Human Rights Commission.
RESULT AYES: ABSENT		ORDERED - ROLL CALL [UNANIMOUS] Argenzio, Giannino, Guarino-Sawaya, Haas, Jaramillo, Kelley, McKenna, Novoselsky, Silvestri, Cogliandro Zambuto
23	<u>24-041</u>	Communication from the Mayor relative to the appointment of Kathy Savage to the Board of Health.

Packet Pg. 10

RESULT: AYES: ABSENT:	ORDERED - ROLL CALL [UNANIMOUS] Argenzio, Giannino, Guarino-Sawaya, Haas, Jaramillo, Kelley, McKenna, Novoselsky, Silvestri, Cogliandro Zambuto
24 <u>24-040</u>	Communication from the Mayor relative to the appointment of Liliana Monroy to the License Commission.
RESULT: AYES: ABSENT:	ORDERED - ROLL CALL [UNANIMOUS] Argenzio, Giannino, Guarino-Sawaya, Haas, Jaramillo, Kelley, McKenna, Novoselsky, Silvestri, Cogliandro Zambuto
25 <u>24-039</u>	2 Communication from the Mayor relative to the appointment of Lori Manzo to the Affordable Housing Trust Fund Board of Trustees.
RESULT: AYES: ABSENT:	ORDERED - ROLL CALL [UNANIMOUS] Argenzio, Giannino, Guarino-Sawaya, Haas, Jaramillo, Kelley, McKenna, Novoselsky, Silvestri, Cogliandro Zambuto
26 <u>24-038</u>	Communication from the Mayor relative to the appointment of Kathryn Schulte-Grahame to the Library Board of Trustees.
RESULT: AYES: ABSENT:	ORDERED - ROLL CALL [UNANIMOUS] Argenzio, Giannino, Guarino-Sawaya, Haas, Jaramillo, Kelley, McKenna, Novoselsky, Silvestri, Cogliandro Zambuto
27 <u>24-043</u>	Communication from the Mayor relative to the appointment of Annmarie Fiore to the Commission on Disabilities.
RESULT:	REFERRED TO APPOINTMENTS
28 <u>24-062</u>	2 Communication from the Mayor relative to the appointment of Peggy Pratt as the alternate member to the Zoning Board of Appeals.
RESULT: AYES: NAYS: ABSTAIN: ABSENT:	ORDERED - ROLL CALL [7 TO 2] Argenzio, Giannino, Guarino-Sawaya, Haas, Jaramillo, Novoselsky, Silvestri McKenna, Cogliandro Kelley Zambuto

Communications

29 <u>24-066</u> Communication from the Revere High School Student Senate requesting time to provide the City Council with the current state and needs of students at Revere High School.

Matthew Terrel, President, Student Senate addressed the City Council. Presentation attached to minutes.

RESULT: PLACED ON FILE

Motions

30 <u>24-067</u> Motion presented by Councillor Jaramillo: That the City Council President be requested to establish a "Climate, Sustainability, and Workforce" Sub-Committee. The purpose of this sub-committee will be to focus on any motion or ordinance change proposals relative to short and long-term effects of climate change, the solutions needed to address climate change from a systemic approach, from climate resiliency to the energy transition, and the important role that workers play in the development and sustainability of our city as a whole and in the just transition toward a greener future.

31 <u>24-068</u> Motion presented by Council President Cogliandro: That the Mayor request his Chief of Planning and Community Development to investigate the feasibility of creating a pocket park, walking path with lighting, and/or trees using city property located at the corner of East Mountain Avenue and School Street.	RESULT:	ORDERED - VOICE VOTE
	31 <u>24-068</u>	request his Chief of Planning and Community Development to investigate the feasibility of creating a pocket park, walking path with lighting, and/or trees using city property located at the corner of East Mountain Avenue

32 <u>24-069</u> Motion presented by Council President Cogliandro: That the Mayor request the DPW to install bike racks at City Hall for residents and employees who commute for work or business. The availability of bike racks would decrease the number of vehicles on the road and parked in the City Hall lot.

RESULT: ORDERED - VOICE VOTE

ORDERED - VOICE VOTE

RESULT:

33 <u>24-070</u> Motion presented by City Councillor Giannino: That the Mayor request the Traffic Division and DPW to install traffic calming measures at the following locations: 1.) solar powered speed limit sign on Oakwood Avenue, 2.) bollards or guardrail at 375 Washington Avenue at the intersection of Washington Avenue and Sargent Street, and 3.) three bollards at 87 Beach Street.

RESULT: ORDERED AS AMENDED VOICE VOTE

34 <u>24-071</u> Motion presented by Councillor Guarino-Sawaya, City Councillor Giannino: That the Mayor request Mass DOT to examine all poles and lights for deficiencies on Squire Road from Copeland to Butler Circle. Many of the lights are not functioning causing a public safety hazard for pedestrians and vehicular traffic.

Councillor Zambuto is recorded as recused from this motion.

RESULT: ORDERED - VOICE VOTE

35 <u>24-073</u> Motion presented by Councillor Guarino-Sawaya: That the Mayor be requested to establish a program in which residents, developers, corporations, etc. can purchase an engraved walkway paver for the purpose of raising funds to be deposited into the Revere High School Stabilization Fund. The program could offer pavers in assorted colors and materials to coincide with a tiered donation level (i.e. red \$100, white \$250, blue \$500, gold \$1,000, glass \$5,000, metal \$10,000). The pavers to be used should be included in the union's bulk purchase of the materials used to construct the high school.

RESULT: ORDERED - VOICE VOTE

36 <u>24-074</u> Motion presented by Councillor Guarino-Sawaya: That the Mayor be requested to submit an appropriation request to the City Council for the purpose of transferring all revenue generated from the parking lot leases at Wonderland to the Revere High School Stabilization Trust Fund beginning July 1, 2023 to present and throughout the life of the leases.

RESULT: ORDERED - VOICE VOTE

37 <u>24-075</u> Motion presented by Councillor Guarino-Sawaya: That the Mayor request DCR to erect a temporary reflective road cone barrier for the entire length of 548 Revere Beach Boulevard 24/7 until construction has been completed on the new residential development as a matter of public safety. Currently, lane changes are signified by only two street cones which is wholly insufficient for ensuring the safety of motorists as there have been reports of near head-on collisions.

RESULT: ORDERED - VOICE VOTE

38 <u>24-076</u> Motion presented by Councillor McKenna, Council President Cogliandro: That the Mayor be requested to hire an independent environmental assessment company for the purpose of conducting a full and complete

environmental assessment and thorough geotechnical testing of the proposed high school site at Wonderland to ensure that there are no hidden site development costs associated with the existence of soil conditions, hazardous materials, wetlands, and other environmentally sensitive considerations. The results of the assessment and testing shall be provided to the City Council in a timely manner to allow for public review and a reasonable opportunity for public comment thereon prior to the anticipated public hearing for the bond authorization request.

RESULT: ORDERED - VOICE VOTE

39 <u>24-077</u> Motion presented by City Councillor Kelley: That the City Council order to a public hearing, An Ordinance Requiring the Publication of Certain Records of the Police Department. (attached)

RESULT: REFERRED TO HEALTH & HUMAN SERVICES

40 <u>24-078</u> Motion presented by Councillor Haas, Councillor Guarino-Sawaya: That the Mayor, in conjunction with the Youth Works Department, investigate the feasibility of establishing a Teen Shoveling Program which would pair students with seniors and disabled residents (based on location) who have trouble maintaining their property during the winter months. The program would provide students monetary compensation and/or community service hours.

RESULT: ORDERED - VOICE VOTE

41 <u>24-079</u> Motion presented by Councillor Haas: That the Mayor be requested to hire a full-time custodian or station an existing DPW employee full-time at the Rossetti-Cowan Senior Center.

RESULT: ORDERED - VOICE VOTE

42 <u>24-080</u> Motion presented by Councillor Jaramillo, Councillor Guarino-Sawaya: That the City Council approve the attached Resolution in honor of Patty Wallach-Knickle, a beloved caregiver who served the residents of the Jack Satter House. (refer to attached Resolution)

Anthony Parziale, 51 Arcadia Street, Revere, MA addressed the City Council on this motion.

RESOLUTION

Whereas, Patty Wallach-Knickle (Levy) of Danvers, passed away unexpectedly after caring for residents at the Jack Satter House on January 19, 2024 at the age of 59.

City Council – Regular Meeting

advocacy for her clients.

Whereas, Patty was dedicated to the work of caring for older adults in our city as a caregiver and an advocate for them. She was graceful in navigating complex challenges, particularly in her

Whereas, Patty will be sorely missed by her family, friends, and of course, the people she care for at the Jack Satter House.

Whereas, the clients Patty cared for are served by the 411 MBTA bus line which has two stops near the Jack Satter, and the MBTA had threatened to end service of this line and recognizing that this decision has been extended until next year;

Whereas, this important bus line is vital for the social, emotional, and physical well-being of the residents of the Jack Satter and all older adults in Revere;

Whereas, this bus line is the most affordable transportation option for residents of the Jack Satter House and surrounding communities; used for grocery shopping, doctor's appointments, and go to events for older adults that allows them independent living and connection to our community at-large;

Moved, in honor of Patty's advocacy for older adults and her memory, that a Plaque with her name is fixed at the 411 bus stop located on the south side of Oak Island Street, reading the words " In loving memory of Patty Wallach-Knickle for her unwavering dedication to residents' mental health and overall well-being at the Jack Satter House", and further directs the Mayor to study the cost of a fare-free program for the 411 bus line's stops in Revere and work with the state to establish such a program with city, state, and or private funds."

RESULT: ORDERED - VOICE VOTE

Regional School Committeeman Anthony Caggiano Presentation

Regional School Committeeman Anthony Caggiano provided an update on the new vocational high school construction project. Completion of the project is anticipated in 2026. Revere was able to attain additional seating for Revere students. Due to the MSBA's increase in its reimbursement rates, there will now be a cost saving of approximately \$5.1 million to the City of Revere. Revere's initial contribution was set at \$59,272,995 and has been reduced to \$54,107,858.

Ordered adjourned at 8:02 PM.

Attest:

February 12, 2024

PUBLIC HEARING

Notice is hereby given in accordance with the provisions of Chapter 40A of the Massachusetts General Laws and Section 17.40.030 of the Revised Ordinances of the City of Revere that the Revere City Council will conduct a public hearing on Monday evening, February 26, 2024 at 6:00 P.M. in the City Councillor Joseph A. DelGrosso City Council Chamber, Revere City Hall, 281 Broadway, Revere, MA 02151 on the application of Arfaat S. Ali, 35 Francis Street, Revere, MA 02151 requesting a special permit from the Revere City Council to enable the appellant to modify an existing non-conforming 4-family structure by increasing the number of bedrooms in each unit at 35 Francis Street, Revere, MA 02151.

A copy of the aforementioned application (C-24-03) is on file and available for public inspection in the office of the City Clerk, Revere City Hall, Revere, Massachusetts, Monday through Thursday from 8:00AM to 5:00PM and on Friday 8:00AM-12:00PM. Proponent/opponent testimony will be accepted in writing on or before February 20, 2024. Testimony can be submitted via email to <u>amelnik@revere.org</u>.

Attest:

Ashley E. Melnik City Clerk

Revere Journal Check attached #130 02/07/2024 02/14/2024 FORM B

APPLICATION NO. <u>C-24-03</u>

DATE: 130/24

City of Revere, Massachusetts Revere City Council Application For Special Permit

All parts of this application and the attached documents shall be completed and submitted under the pains and penalties of perjury. Incomplete filings may be rejected.

The applicant must be prepared to present data that tends to indicate that the public convenience and welfare will be substantially served by granting the exception or permission requested. That the exception or permission requested will not tend to impair the status of the neighborhood; that the exception or permission requested will be in harmony with the general purposes and intent of the Revised Ordinances of the City of Revere.

I hereby request a hearing before the Revere City Council for the following:

- A. Application for Planned Unit Development Title 17, Chapter 17.20, Section 17.20.010, 17.20.200 (Revised Ordinances of the City of Revere),
- B. Application for Special Permit (Revised Ordinances of the City of Revere), Title 17, Chapter 17.16, Section
- C. <u>Application for Special Permit for Alteration and Extension of Nonconforming Uses (Revised Ordinances of the City of Revere)</u>, Title 17, Chapter 17.40, Section 17.40.020.
- 1. Applicant submitting this application is:

Name: Arfaat S. Ali

Address: 35-37 Francis Street. Revere, MA 02151

Tel. #: 781-298-1577

2. Applicant is: _____ Tenant ____ Licensee ____ Prospective Purchaser

3. The following person is hereby designated to represent the applicant in matters arising hereunder:

Name: <u>Arfaat S. Ali</u>			
Title: <u>Owner</u>			
Address: <u>35 Francis</u>	Street, Revere, MA, 02151_		
Tel. #: <u>781-298-1577</u>			
4. The land for which thi	s application is submitted is owned by	y: <u>Same as Above</u>	
Name:			
Address:			
Tel. #:			
5. The land described in t	this application is recorded in Suffolk	County Registry of <u>694</u> E	look <u>89</u> ,
Page Co	ertificate # (if registered)	ر	
Book, Pa	ge		
Permit For Alteration a are titled and dated:	efining the Exception to Use Regulation and Extension of Nonconforming Use	· -	-
Lot #	Sq. Ft	5188	
7. A map describing the l	and uses of adjacent and nearby prope	erties is included and made a p	eart of this application.
8. A locus map (8½" x 11	") copy of City of Revere or USGS top is reques	ographic sheet with site mark ted is included and made a par	-
9A. Is the site of this app 130, Sec. 105)?	lication subject to the Wetland Protec	tion Act (M.G.L., Chapter 13)	l, Sec. 40A or Chapter
yes	no	do not kr	low
9B. Is the location of the	site of this application within 100 fee	t of:	
a coastal b	each; salt marsh; land u	nder the ocean;	
do not kno	w;no.		

, a

- 4.a
- 10. Describe the property for which this application is being submitted (including dimensions of land, existing buildings, if any, availability of utilities, sewer, water, etc.):

The property is parcel 7-124-13, which consists of a lot that measures 5,188 sq. ft. with a wood-framed building. The structure has a finished living area of 4,008 sq. ft.

...

11. What is the nature of the exception or special permit requested in this application? Minor exterior alteration

Date of denial by Building Inspector and/or Planning Board

I hereby certify under the pains and penalties of perjury that the foregoing information contained in this application is true and complete.

.,

DocuSigned by: Arfaat Ali	1/16/2024
BD96163683C14A0	
Signature of Applicantsland by: Urfast ali BD98163683C14A0	Date 1/16/2024
Signature of Owner	Date
Signature of Designated Representative	Date
Received from above applicant, the sum of \$ costs.	to apply against administrative and mailing
Relative to Applications Subm For Authorizations, Permits, Special Permits, Lic <u>Modifications and Amendments Which are Subj</u> 1. Name and residential address of party submittin Name: <u>Arfaat S. Ali</u> Address: <u>35-37 Francis Street. Revere, MA 02151</u>	
2. Name and residential address of each landowner (Attach additional pages, if necessary.) Same as Above	r on whose property subject matter will be exercised:
Name:	
Address:	
3. If the party is a partnership, state the name and r this application: <u>NA</u>	residential address of all partners within sixty (60) days of
Partner's Name:	Address:

Name and residential address of each party to whom subject authorization will be issued: <u>None</u>
Jame:
Address:
If the party is a trust, provide the name and residential address of each trustee and beneficiary within size 60) days of this application: <u>NA</u>
Trustee's Name:
Address:
The trust documents are on file at and will be delivered upon request.
. If the party is a joint venture, state the name and residential address of each person, form of company that is arty to the joint venture within sixty (60) days of the filing of this application. <u>NA</u>
oint Venture Name:
Address:
and will be delivered upon request.
General Disclosure Form
If the party is a corporation, provide the name and residential address of each officer, director and hareholder owning more than 50% of the interest in the Corporation within sixty (60) days of the date of this pplication: <u>NA</u>
Officer's Name:
Address:
Director's Name:
Address:
hareholder's Name:(50% or more) Address:
If the party is a General Partnership, provide the name and residential address of each partner in the partnership within sixty (60) days of the date of this application. <u>NA</u>
General Partner's Name: <u>NA</u>

Address:

.4

....

9. If the party is a Limited Partnership, provide the name and residential address of each General Partner of the Limited Partnership within sixty (60) days from the date of this application. <u>NA</u> General Partner's Name

of Limited Partnership: <u>NA</u>
Address:

10. If the business is conducted under any title other than the real name of the owner, state the time, when and place where the certificate required by Mass. General Law, Chapter 110, Section 5, is on file: <u>NA</u>

The foregoing information is provided under the Pains and Penalty of Perjury. Signature of each party and landowner:

Request for Finding of Fact Special Permit

Now comes the applicant ______Arfaat S. Ali __ who has applied to this Honorable City Council for a special permit for property located at 35-37 Francis Street, Revere, MA 02151 _____ and asks that said Council make the following findings of fact:

1. That the proposed use would be in harmony with the general purpose and intent of the Zoning Ordinance for the following reasons:

(a) <u>The alteration is a remodeling of the same existing space without change of use.</u>

- (b)
- (c)
- 2. That the specific site is an appropriate location for such use for the following reasons:
 - (a) Existing use remains.
 - (b) The alteration is a remodeling of the same existing space without change of use.
 - (c)

- 3. That the specific site has adequate public sewerage and water facilities and water systems for the following reasons:
 - (a) Utilities remain as existing.
 - (b)
 - (c)
- 4. That the use as developed will not adversely affect the neighborhood for the following reasons:
 - (a) Existing use remains.
 - (b) The alteration is remodeling the existing four residential units.
 - (c)

Finding of Fact Form

- 5. That there will not be a nuisance or serious hazard to vehicles or pedestrians using for the following reasons: (streets)
 - (a) Existing use remains.
 - (b)
 - (c)
- 6. That adequate and appropriate facilities will be provided for the proper use for the following reasons:
 - (a) Existing use remains.
 - (b)
 - (c)

Date: _____

Respectfully submitted by:

To: George Anzuoni, Director of Finance From: Ashley E. Melnik, City Clerk Subj: Review of Taxes, Assessments, Betterments and Other Municipal charges Relative to an Application for a City of Revere License and/or Permit.

Date:

Reques	ted Return	
Date: _		

Hearin	g		
Date:		 	

In accordance with the provisions of Section 57(a), of Chapter 40 of the Massachusetts General Laws, and Title 3, Chapter 3.04, Section 3.04.020 of the Revised Ordinances of the City of Revere, I herewith request information relative to the payment of the City of Revere real estate taxes, assessments, betterments and other municipal charges concerning the following persons, corporations or business enterprises who have made application for a City of Revere license or permit or renewal thereof:

Address of Applicant: <u>35-37 Francis Street, Revere, MA 02151</u> (business address of above person, corporation or business enterprise)

Location Address: <u>35-37 Francis Street, Revere, MA 02151</u> (location of property for which license or permit is required.

Certification

Pursuant to M.G.L. Chapter 62C, Sec. 49A, I certify under the penalties of perjury that I, to my best knowledge and belief, have filed will state tax returns and paid all state taxes required by law.

llrfaat lli —BD98163683C14A0...

Signature of Individual or Corporate Name

by:

Corporate Officer (if applicable)

Certification

Pursuant to M.G.L. Chapter 40, Section 57(a), and Title 3, Chapter 3.04, Section 3.04.020 of the Revised Ordinances of the City of Revere, Massachusetts, I hereby certify, under penalties of perjury, that I have paid all City of Revere real estate taxes, water and sewer assessments and any other municipal charges required under blat Mgned by:

Signature of Individual or Corporate Name

by: _

Corporate Officer (if applicable)



35-37 Francis St Revere MA Use: R-2 Step by step performance compliance evaluation per section	on 1401.6	1/15/2024
1401.6.1 Building Height		
Height value, feet = ((AH-EBH)/125)*CF (Equation 14-1))	
Height value, stories = (AS-EBS)*CF (Equation 14-2)		
AH = Allowable height in feet from Table 504.3 of IBC	R-2	40
EBH= Existing building height in feet. AS = Allowable height in stories from Table 504.4 of the I		24.00 2
 EBS = Existing building height in stories. CF = 1 if (AH) - (EBH) is positive. CF = Construction-type factor shown in Table 1401.6.6(2) - (EBH) is negative. Note: Where mixed occupancies are separated and individue evaluated as indicated in Section 1401.6, the values AH, A and EBS shall be based on the height of the occupancy bei evaluated. 	ually .S, EBH,	2 1
Therefore the Height value, feet = ((AH-EBH)/125)*CF	e is R-2	0.13
1401.6.2.1 Allowable area formula. The following formula be used in computing allowable area: $Aa = At + (NS \times If)$ (Equation 14-3) where: Aa = Allowable area.	ıla shall	
At = Tabular area per story per Table 506.2 (s. f.) of the IE At0s-2 At1r-2 At2r-2	S-2 1 R-2 7	3500 7000 7000
NS = Tabular Allowable area factor (Section 506.2 of the NSs-2	·	3500

4.a

NSr-2	R-2 R-2	7000 7000			
If = Area increase due to frontage (Section 506.3 of the IBC)	K-2	7000			
[B] 1401.6.2.2 Area formula. The following formula shall be used in computing the area value. Determine the area value for each occupancy floor area on a floor-by-floor basis. For each occupancy, choose the minimum area value of the set of values obtained for the particular occupancy.					
Area value i=[Aa i/1200 sq. ft.]*[1-(Ae i/Aa i ++ Ae n/Aa n)] (Equation 14-4) where:					
i = Value for an individual separated occupancy on a floor $n = Number$ of separated occupancies on a floor.					
I f =[$F/P - 0.25$]*W/30 (Equation 5-5) where: I f = Area increase due to frontage. F = Building perimeter that fronts on a public way or open space having 20 feet open minimum width (feet).		130			
P = Perimeter of entire building (feet). W = Width of public way or open space (feet) in accordance with Section 506.2.1.		180 30			
I f =[F/P - 0.25]*W/30					
$Aa = At + (NS \times If) (Equation 14-3) Aa = Allowable area/story Aa = Allowable area. Aa = At + (NS \times If) (Equation 14-3) Aa0 s-2 Aa1 r-2 Aa2 r-2 Therefore Floor Area Value [Aa i/1200sq.ft.]*[1-(Aaci i/Aa i +$	R-2 19875 10305.556 10305.556 .+ Aacn/Aa n	10305.556)			
Aaci Aac1/Aa1 Aai/1200=	l-(Aaci/Aai)	Avi			
Aa0=(1+If)* Basement S-2 2000 0.1006289 16.5625	0.8993711	14.895833			
Aal=(1+If)* 1st fl B 2000 0.1940701 8.587962963	0.8059299	6.9212963			
Aa2=(1+If)* 2nd fl R-2 2000 0.1940701 8.587962963	0.8059299	6.9212963			
Minimum Floor Area Value [Aa i/1200sq.ft.]*[1-(Aaci i/Aa i ++ Aacn/Aa n) 6.921					
I choose the minimum area value 6.921					

IEBC 1401.6.3 Compartmentation.

4.a

0.472

6.921

Evaluate the compartments created by assemblies which comply with Section and which are exclusive of the wall ele Sections 1401.6.4 and 1401.6.5. Using Table 1401.6.3, determine the ap value (CV) and enter that value into Ta Parameter 1401.6.3, Compartmentation egress, and general safety. For S-2 Use on the first floor CV=	ements consid ppropriate con able 1401.7 u	und 1401.6.3.2 ered under npartmentation nder Safety	
I choose the minimum CV=	20	and enter it intoTable 1401.7	20
1401.6.4 Tenant and dwelling unit soresistance rating of floors and walls sedwelling units, and not evaluated unde1401.6.5.I choose as value0	parating tenar	nts, including 01.6.3 and	0
1401.6.5 Corridor walls. Evaluate the degree of completeness of walls which floor and that are constructed in accord the IBC. This evaluation shall not inclu considered under Sections 1401.6.3 an	i create corrid dance with Se ude the wall e	ors serving the ction 1018 of	
I choose as value 0 since it has been considered above 140	for category 1.6.3 Compar		0
1401.6.6 Vertical openings. Evaluate exit enclosures, hoistways, escalator op enclosures within the building, and ope floors. Table 1401.6.6(1) contains the values. Multiply that value by the cons Table 1401.6.6(2). Enter the vertical o (positive or negative) in Table 1401.7 1401.6.6, Vertical Openings, for fire sa general safety.In this category I take into account the I choose $CF=$ 1 I choose $CF=$ I calculate the Vertical opening value $VO = PV \times CF=$ 1	penings, and o enings betwee appropriate pro- struction type pening value under Safety afety, means o front stair from Table from Table	other shaft en two or more rotection factor found in and its sign Parameter of egress, and 1401.6.6(1) 1401.6.6(2)	

	_
For one-story building use max avlue enter it into Table 1401.7	7
1401.6.7 HVAC systems. Evaluate the ability of the HVACsystem to resist the movement of smoke and fire beyond the pointof origin. Under the categories in Section 1401.6.7.1, determine theappropriate value and enter that value into Table 1401.7 underSafety Parameter 1401.6.7, HVAC Systems, for fire safety, meansof egress, and general safety.Categoryeapplies. Then I choose5For Systems serving 1 story	5
1401.6.8 Automatic fire detection. Evaluate the smoke detection capability based on the location and operation of automatic fire detectors in accordance with Section 907 of the International Building Code and the International Mechanical Code. Under the categories and occupancies in Table 1401.6.8, determine the appropriate value and enter that value into Table 1401.7 under Safety Parameter 1401.6.8, Automatic Fire Detection, for fire safety, means of egress, and general safety.	
Category e Applies —Smoke detectors installed throughout the floor area. I choose the value from category d within table 1401.8 as 6 For R	2
1401.6.9 Fire alarm systems. Evaluate the capability of the fire alarm system in accordance with Section 907 of the International Building Code. Under the categories and occupancies in Table 1401.6.9, determine the appropriate value and enter that value into Table 1401.7 under Safety Parameter 1401.6.9, Fire Alarm System, for fire safety, means of egress, and general safety. Category a: there is none.	10
Therefore I choose from Table 1401.6.9 the value based on Category a 1401.6.10 Smoke control. Evaluate the ability of a natural or	-10
mechanical venting, exhaust, or pressurization system to control themovement of smoke from a fire. Under the categories and occupancies in Table 1401.6.10, determine the appropriate value and enter that value into Table 1401.7 under Safety Parameter 1401.6.10, Smoke Control, for means of egress and general safety. I choose category that assign a value. Category a—None.	
0	

0

Packet Pg. 29

Attachment: PH.C2403.35FrancisStreet (24-081 : Special Permit, C-24-03, 35 Francis Street)

1401.6.11 Means-of-egress capacity and numbermeans-of-egress capacity and the number of exitbuilding occupants. Sum of Doors widths in inclCapacity =36072OccupantThere are two means of egress.Categoryb,applies. Then I choose	ts availab hes are: ncy=		72 200	20	0
1401.6.12 Dead ends. In spaces required to be so one means of egress, evaluate the length of the e path in which the building occupants are confine of travel. Under the categories and occupancies determine the appropriate value and enter that va 1401.7 under Safety Parameter 1401.6.12, Dead egress and general safety.	exit access ed to a sin in Table 1 alue into 1	s travel ngle path 1401.6.12, Table			
IBC 1018.4: Dead ends. Where more than one ex doorway is required, the exit access shall be arra there are no dead ends in corridors more than 20 length. Category c—No dead ends;	anged suc	h that			
Category c—No dead ends; or ratio of length to					
width (l/w) is less than 2.5:1.					
Based on category c I choose value:2from Table1406.12 and enter that value into Tab	ole 1401.7	7			2
1401.6.13 Maximum exit access travel distance Evaluate the length of exit access travel to an ap Determine the appropriate points in accordance of equation and enter that value into Table 1401.7 of Parameter 1401.6.13, Maximum Exit Access Tra- means of egress and general safety. The maximum access travel distance shall be determined in acc Section 1016.1 of the International Building Coor Since There is <u>not Sprinkler</u> System: Da = Maximum allowable travel distance = De = Actual (Existing) travel distance =	proved ex with the f under Saf avel Dista um allowa cordance v	xit. following fety ance for able exit			
Points =20 x (Da-De)/Da	(Equa	tion 14-6)			15
1401.6.14 Elevator control. Evaluate the passer	nger eleva	ator			

1401.6.14 Elevator control. Evaluate the passenger elevator equipment and controls that are available to the fire department to reach all occupied floors. Elevator recall controls shall be provided in accordance with the International Fire Code. Under the categories an occupancies in Table 1401.6.14, determine the

Packet Pg. 30

appropriate value and enter that value into Table 1401.7 under Safety Parameter 1401.6.14, Elevator Control, for fire safety, means of egress, and general safety. The values shall be zero for a single story building.

values shall be zero for a single-story building.

1401.6.15 Means-of-egress emergency lighting. Evaluate the presence of and reliability of means-of-egress emergency lighting. Under the categories and occupancies in Table 1401.6.15, determine the appropriate value and enter that value into Table 1401.7 under Safety Parameter 1401.6.15, Means-of-Egress Emergency Lighting, for means of egress and general safety.

Based on the Number of Exits Required By Section 1015 of the IBC [F] 2702.2.3 Exit signs. Emergency power shall be provided for exit signs in accordance with Section 1011.5.3. [F] 2702.2.4 Means of egress illumination. Emergency power shall be provided for means of egress illumination in accordance with Section 1006.3.

Category c applies. Then I choose 4 from Table 1601.6.15

1401.6.16 Mixed occupancies. Under the categories and occupancies in Table 1401.6.16, determine the appropriate value and enter that value into Table 1401.7 under Safety Parameter 1401.6.16, Mixed Occupancies, for fire safety and general safety assemblies, or both. For buildings without mixed occupancies, the value shall be zero. Category b—Separations between occupancies in

accordance with Section 508.4 of the International Building Code.

1401.6.17 Automatic sprinklers. Evaluate the ability to suppress a fire based on the installation of an automatic sprinkler system in accordance with Section 903.3.1.1 of the International Building Code. "Required sprinklers" shall be based on the requirements of this code. Under the categories and occupancies in Table 1401.6.17, determine the appropriate value and enter that value into Table 1401.7 under Safety Parameter 1401.6.17, Automatic Sprinklers, for fire safety, means of egress divided by 2, and

Attachment: PH.C2403.35FrancisStreet(24-081:Special Permit, C-24-03, 35 Francis Street)

4.a

4

general safety. Sprinkler system requirements as set forth in Section 903.2.11.6 of the International Fire Code 3. Category c—Sprinklers are not required; none are provided.

Category C applies. Then I choose 0 from Table 1401.6.17and enter that value into Table 1401.7

[B] 1401.6.18 Standpipes. Evaluate the ability to initiate attack on a fire by making a supply ofwater available readily through the installation of standpipes in accordance with Section 905 of the International Building Code. "Required Standpipes" shall be based on the requirements of the IBC

Category b—Standpipes are not required; none are provided. Enter that value into Table 1401.7 under Safety Parameter 1401.6.18, Standpipes, for fire safety, means of egress, and general safety. Category b applies. Then I choose 0

1401.6.19 Incidental accessory occupancy. Evaluate the protection of incidental accessory occupancies in accordance with Section 508.2.5 of the International Building Code. Do not include those where this code requires suppression throughout the building including covered mall buildings, high-rise buildings, public garages and unlimited area buildings. Assign the lowest score from Table 1401.6.19 for the building or floor area being evaluated and enter that value into Table 1401.7 under Safety Parameter 1401.6.19, Incidental Accessory Occupancy, for fire safety, means of egress and general safety. If there are no specific occupancy areas in the building or floor area being evaluated, the value shall be zero.

1401.6.20 Smoke compartmentation. Evaluate the smoke compartments for compliance with Section 407.5 of the International Buliding Code. Under the categories and occupancies in Table 1401.6.20, determine the appropriate smoke compartmentation value (SCV) and enter that value into Table 1401.7 under Safety Parameter 1401.6.20, Smoke compatmentation, for fire safety, means of egress and general safety. Facilitys in Group I-2 occupancies meeting Category b or c shall be considered to fail the eveluation.

1401.6.21 Patient ability, concentration, smoke compartment location and ratio to attendent. In I-2 occupancies, the ability of N/A

0

0

0

0

patients, their concentration and ratio to attendants shall be evaluated and applied in accordance with this section. Evaluate each smoke compartment using the catigories in Sections 1401.6.21.1, 1401.6.21.2 and 1401.6.21.3 and enter the value in Table 1401.8. To determan the safety factor, multiply the three values together, if the sum is 9 or greater, complience has failed.		
	N/A	0
1401.6.21.1 Patient ability for self-preservation. Evaluate the ability of the patient fot self-preservation in each smoke compartment in sn emergency. Under the categories and occupancies in Table 1401.6.21.1 determeane the appropriate value and enter that value and enter that value in Table 1401.7 under Safety Parameter 1401.6.21.1, Patient Ability for Salf-preservation, for means of egress and general safety.	N/A	0
1401.6.21.2 Patient concentration. Evaluate concentration of pateients in each smoke conpartment under Section 1401.6.21.2. Under the categories and occupancies in Table 1401.6.21.2 determan the appropriate value and enter that value in Table 1401.7 under Safety Parameter 1401.6.21.2, Paatrent Comcentration, for mean of egress and general safety.		
	N/A	0
1401.6.21.3 Attendent-to-patient ratio. Evaluate the attendent-to patient ratio for each compartment under Section 1401.6.21.3. Under the categories and occupancies in Table 1401.6.21.3 determane the appropriate value and enter that value in Table 1401.7 under Safety Parameter 1401.6.21.3, Attendant-to-patient Ratio, for means of egress and general safety.		
	N/A	0



PERFORMANCE COMPLIANCE METHODS TABLE 1401.8 MANDATORY SAFETY SCORES

35-37 Francis St Revere MA

OCCUPANCY	FIRE SAFETY (MFS)	MEANS OF EGRESS (MME)	GENERAL SAFETY (MGS)
A-1	20	31	31
A-2	21	32	32
A-3	22	33	33
A-4	29	40	40
E	29	40	40
В	30	40	40
F	24	34	34
М	23	40	40
R	21	38	38
S-1	19	29	29
S-2	29	39	39

PERFORMANCE COMPLIANCE METHODS TABLE 1401.9 EVALUATION FORMULAS 35-37 Francis St Revere MA

OCCUPANCY	FORMULA	T1401.7	T1401.8 E	SCORE	PASS	FAIL			
R-2	FS - MFS > 0	31.05	21	10.05	Ok				
R-2	ME - MME > 0	50.05	38	12.05	Ok				
R-2	GS - MGS > 0	50.05	38	12.05	Ok				

a. FS = Fire Safety ME = Means of Egress GS = General Safety

b. MFS = Mandatory Fire Safety MME = Mandatory Means of Egress MGS = Mandatory General Safety

Packet Pg. 35

Performance Compliance Methods Table 1407.7 Summary Sheet - Building Code 35-37 Francis St Revere MA

	00-0	/ Francis St I				
Existing occupancy: R-2			Proposed occupancy: R-2			
Year building was constructed: 1975		Number of stories: 2		Height in feet: 24.0		
Type of construction III-A		Area per floor: 2,000 sq. ft.				
Percentage of open perimeter increase: 0 %		Corridor wall rating: 1-Hr.				
Completely suppressed: Yes No X		Type: Drywall, firerated sheetroch				
Compartmentation: Yes X No		Required door closers:		Yes X No		
Fire-resistance rating of vertical opening en		NA				
Type of HVAC system:		serving number of floors:		t		
Automatic fire detection: Yes X		No	Type and location:			
Fire alarm system: Yes X		No	Туре:			
Smoke control: Yes X		No	Туре:		i3 Photoelectric	
Adequate exit routes: Yes X		No	Dead ends:		Yes No X	
Maximum exit access travel distance:	50 feet		Elevator controls:		Yes No X	
Means of egress emergency lighting:	Yes X	No	Mixed occupancies:		Yes No X	
Standpipes:	Yes	No X	Patient abilitry for self-			
Incidental use:				preservation: NA		
Smoke copartmentation less than 22,500	No	Patient c	Patient concentration: NA			
sq. feet.		Attendent-to-patient ratio: NA				
SAFETY PARAMETERS		FIRE SAFETY (FS)		MEANS OF EGRESS	GENERAL SAFETY	
				(ME)	(GS)	
1401.6.1 Building Height	0.13		0.13	0.13		
1401.6.2 Building Area	6.92		6.92	6.92		
1401.6.3 Compartmentation	20		20	20		
1401.6.4 Tenant and Dwelling Unit Separa	0		0	0		
1401.6.5 Corridor Walls	0		0	0		
1401.6.6 Vertical Openings	7.0		7.0	7.0		
1401.6.7 HVAC Systems	5		5	5		
1401.6.8 Automatic Fire Detection	2		2	2		
1401.6.9 Fire Alarm System	-10		-10	-10		
1401.6.10 Smoke control	****		0	0		
1401.6.11 Means-of-Egress	****		0	0		
1401.6.12 Dead ends	****		0	Û		
1401.6.13 Maximum Exit Access Travel D	****		15.00	15.00		
1401.6.14 Elevator Control	0		0	0		
1401.6.15 Means of Egress Emergency Lig	****		4	4		
1401.6.16 Mixed Occupancies	0		****	***		
1401.6.17 Automatic Sprinklers	0		0	0		
1401.6.18 Standpipes	0		0	0		
1401.6.19 Incidental Use	0		0	0		
1401.6.20 Smoke compartmentation	0		0	0		
1401.6.21.1 Patient ability for self-preserva	****		0	0		
1401.6.21.2 Patient concentration	****		0	0		
1401.6.21.3 Attendant-to-patient Ratio		****		0	0	
Building score — total value		31.05		50.05	50.05	
Dunning score total value	31.03	1	30,03	30.02		

* * * *No applicable value to be inserted.



1/15/2024

To: City of Revere Building Inspector City Hall, Revere, MA

RE: Four-family Building Alteration 35-37 Francis St

Existing Buildings Chapter 34 Investigative Review

The building under evaluation due to alteration consists of a two-story wood-framed building that is to continue its R-2 use per the provisions of the 2015 IEBC Code Sections 1401.4 through 1401.9

Repairs and remodeling will alter the building without changing its occupancy classification. The main items considered to provide the structure with performance compliance as per the IEBC code are already existing, including the following:

1. Two-story Type VB construction

2. It has a fire detection system. It does not have a Fire alarm or automatic fire sprinkler system.

3. Two Means of egress with a capacity of 360 evacuees with a building occupation of 15.

The undersigned chose one of the three methods suggested in Sections 101.5.1 through 101.5.3, considering that they do not apply in combination. Section 101.5.3 of the 2015 IEBC Performance compliance method states that the building will comply if the existing building conditions and proposed upgrade are per the 2015 IEBC Chapter 14 provisions. Section 1401.1.1 of 2015 IEBC says that the permit applicant shall submit proposed changes that comply with the provisions of Chapter 14 or with one of the compliance methods provided in Section 101.5 of 2015 IEBC.

2015 IEBC Chapter 14 applies to the *alteration, repair, addition, and change of occupancy of existing structures.* It intends to maintain or increase the current degree of public safety, health, and general welfare in existing buildings. The provisions specifically require compliance with the 2015 IEBC chapter 14, *repair, alteration, addition,* and *change of occupancy* without requiring full compliance with Chapters 4 through 12.

The undersigned evaluated the compliance with Fire safety means of egress and General Safety scores for each category indicated in Section 1401.6.16. He further determined the score for each section of the evaluation process, chose it, and recorded it on Table 1401.7 -summary sheet.

The undersigned used the following sections to calculate and obtain the safety parameters for the scores.

1401.6.1 Building Height, 1401.6.2 Building Area,

- 1401.6.3 Compartmentation, 1401.6.4 Tenant and Dwelling Unit Separations, 1401.6.5 Corridor Walls, 1401.6.6 Vertical Openings, 1401.6.7 HVAC Systems, 1401.6.8 Automatic Fire Detection, 1401.6.9 Fire Alarm Systems, 1401.6.10 Smoke Control. 1401.6.11 Means of Egress Capacity, 1401.6. 12 Dead Ends. 1401.6.13 Maximum Exit Access Travel Distance,
- 1401.6.14 Elevator Control, 1401.6.15 Means of Egress Emergency Lighting,
- 1401.6.16 Mixed Occupancies,
- 1401.6.17 Automatic Sprinklers.
- 1401.6.18 Standpipes,
- 1401.6.19 Incidental accessory occupancy.


The step-by-step performance compliance evaluation includes calculating and tabulating safety scores per section 1401.6 to determine the total building scores entered in Table 1401.7. The undesigned compared them with mandatory compliance scores for fire safety, means of egress, and general safety in Table 1401.8 by solving the evaluation formulas in Table 1401.9.

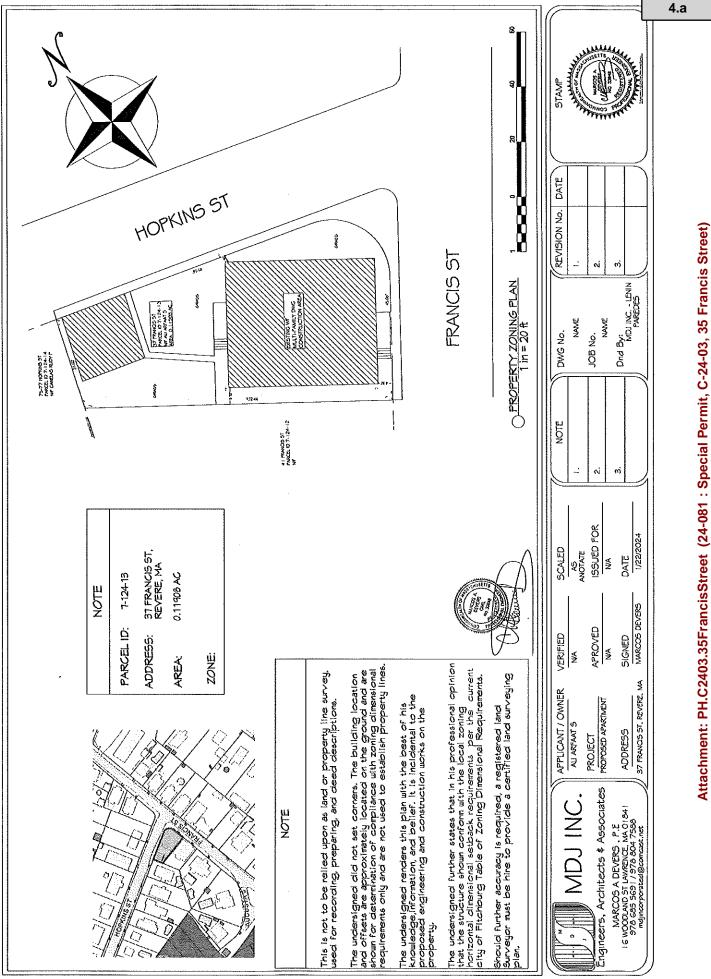
Based on the existing and proposed assemblies, means of egress, and fire detection, the safety scores for each category are better than the mandatory safety scores without Fire alarms and automatic fire sprinkler systems.

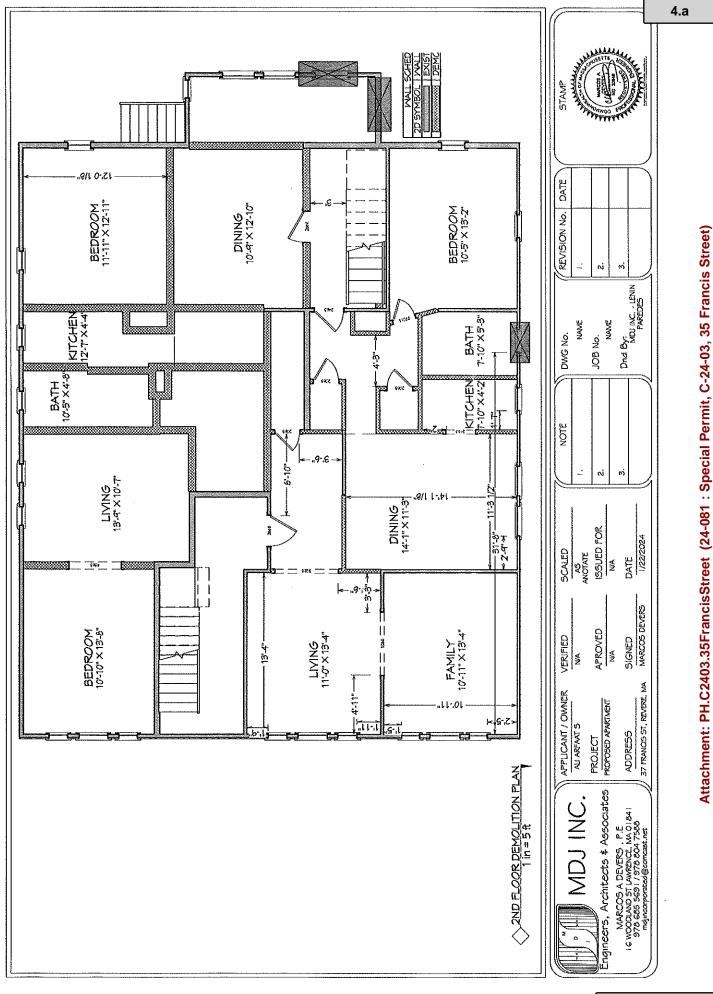
Therefore, the undersigned certifies that this code compliance evaluation demonstrates that the existing use, and proposed improvement works comply with the Commonwealth of Massachusetts 9th Edition Base Building Code.

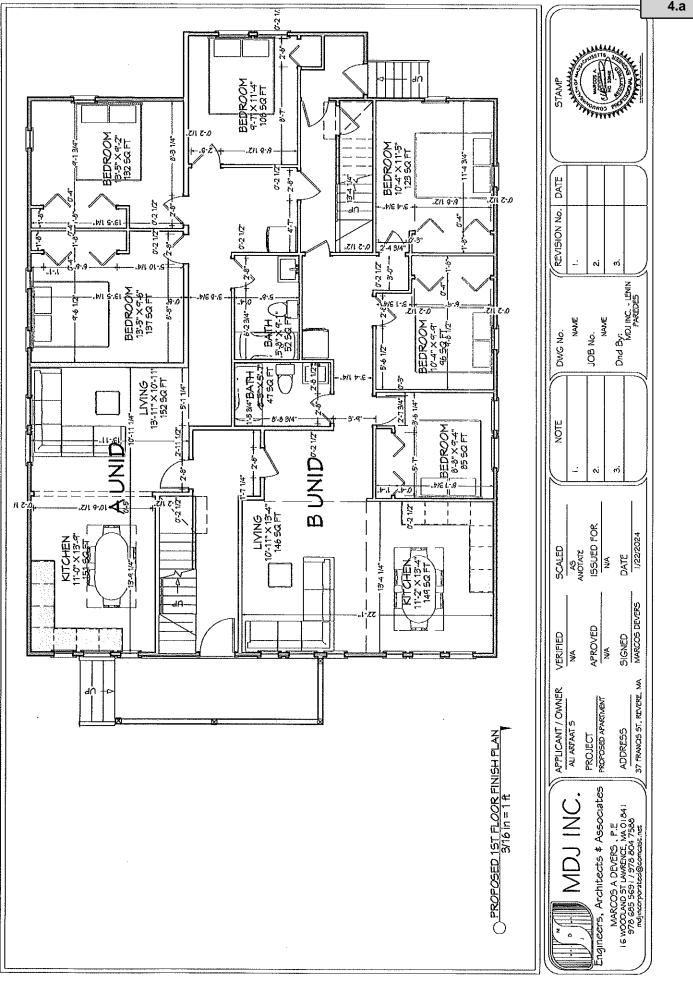
Marcos Devers, R.P.E. 16 Woodland St. Lawrence, MA 01841-2315 mdjincorporated@comcast.net

4.a



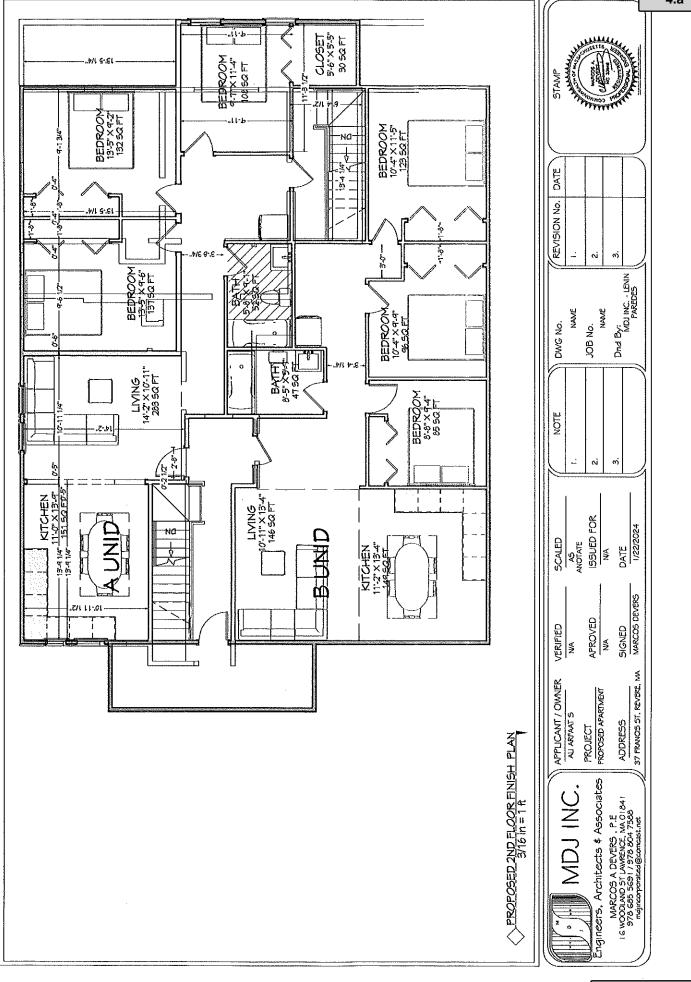






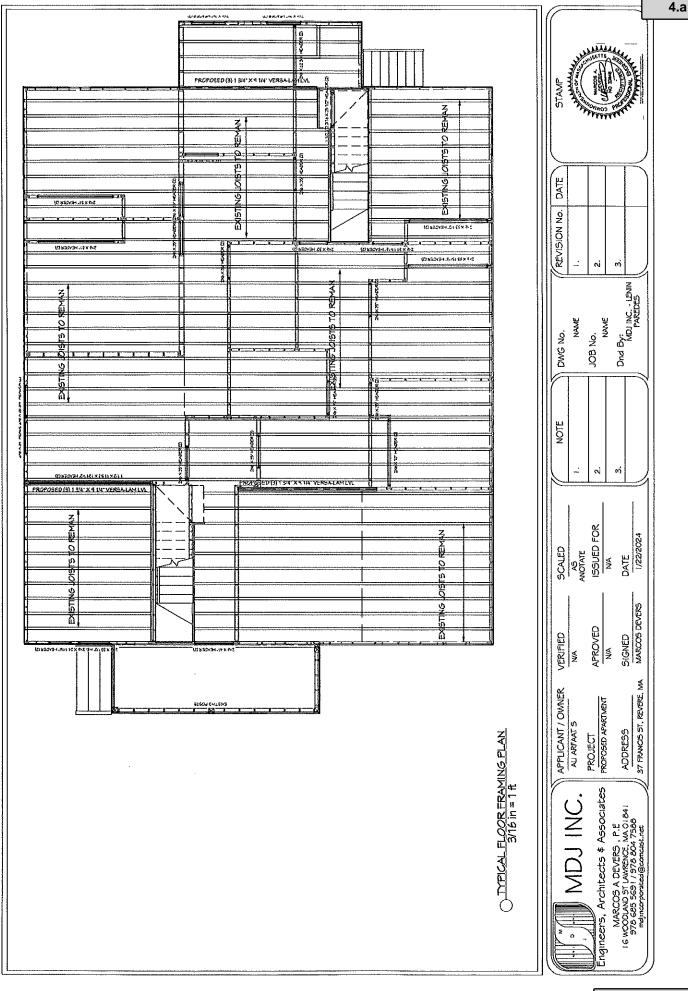
4.a

Attachment: PH.C2403.35FrancisStreet (24-081 : Special Permit, C-24-03, 35 Francis Street)



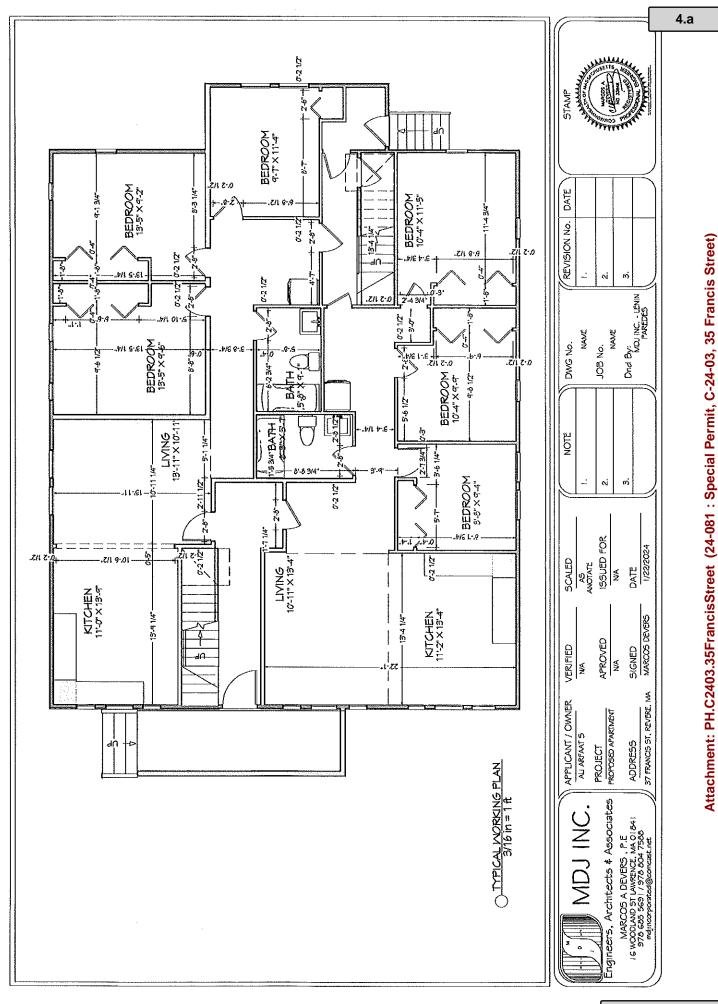
4.a


Attachment: PH.C2403.35FrancisStreet (24-081 : Special Permit, C-24-03, 35 Francis Street)

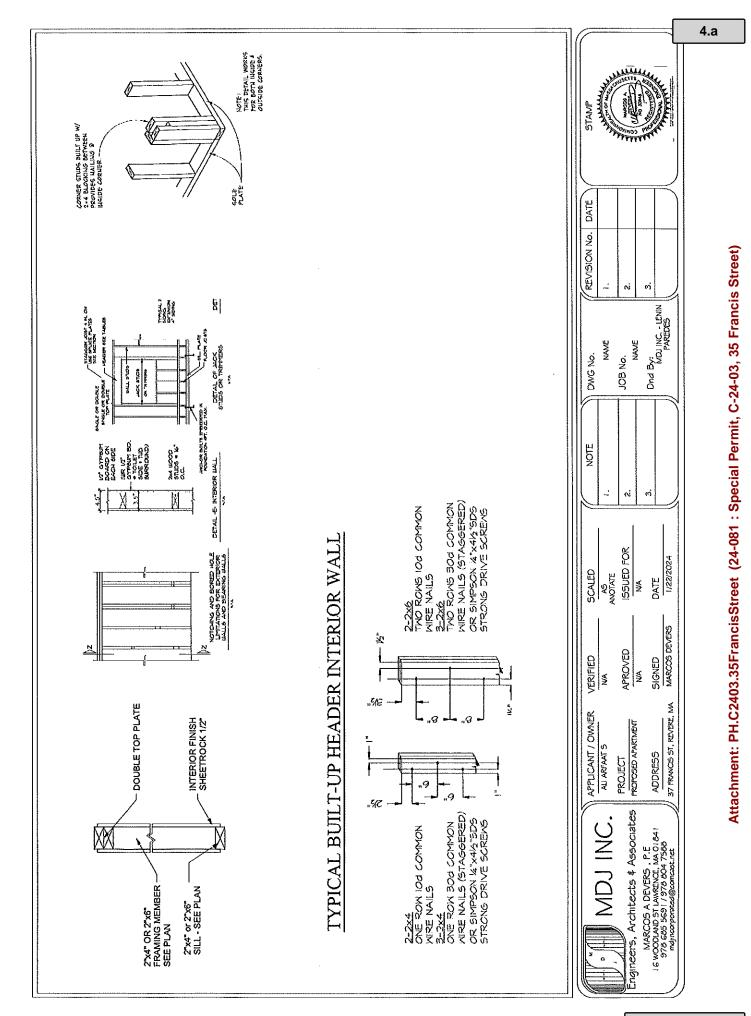


4.a

Attachment: PH.C2403.35FrancisStreet (24-081 : Special Permit, C-24-03, 35 Francis Street)







TOE INML (3)-64 TOE INML (3)-64 TOE INML (4)-64 FACE NUL (4)-64 (5) (5)-64 FACE NUL (4)-64 (5) (5)-164 END NUL (4)-64 (5)-164 END NUL (2)-164 TOE NUL (3)-164 TOE NUL (3)-164	STANP STANP
	REVISION NO. DATE
	DWC No. NAME JOB No. Dnd By: NAME Dnd By: NAME
 I. POSIS, BEANG, FIEDERGY, JON RATTES TO BE DIFF. I. POSIS, BEANG, FIEDERGY, LORIS, AND RATTES TO BE DIFF. S. SILS, TANTES BELOZONG, AND BROGING TO BE DIFF. S. ALLS TONST DE UPPER OF DIFF. S. FULZ STATES BELOZONG, AND BROGING TO BE DIFF. S. FULZ STATES BELOZONG, AND BROGING TO BE DIFF. S. FULZ STATES BELOZONG, AND BROGING TO BE DIFF. S. FULZ STATES BELOZONG, AND BROGING TO BE DIFF. S. FULZ STATES BULZ DIFF. S. FULZ STATES SHULL RE 34" T 4 G INT-APA RATED 2391/G GCB. S. KOOT FIERTITING SHULL RE 24" T 4 G INT-APA RATED 2391/G GCB. S. KOOT FIERTITING SHULL RE 24" T 4 G INT-APA RATED C393/G GCB. S. KOOT FIERTITING SHULL RE 24" T 4 G INT-APA RATED C393/G GCB. S. KOOT FIERTITING SHULL RE 24" T 4 G INT-APA RATED C393/G GCB. S. KOOT FIERTITING SHULL RE 24" T 4 G INT-APA RATED C393/G GCB. S. KOOT FIERTITING SHULL RE 24" T 4 G INT-APA RATED C393/G GCB. S. KOOT FIERTITING SHULL RE 24" T 4 G INT-APA RATED C393/G GCB. S. KOOT FIERTITING SHULL RE 24" T 4 G INT-APA RATED C39. S. KOOT FIERTITING SHULL RE 24" T 4 G INT-APA RATED C39. S. KOOT FIERTITING SHULL RE 24" T 4 G INT-APA RATED C39. S. KOOT FIERTITING SHULL RE 24" T 4 G INT-APA RATED C39. S. KOOT FIERTITING SHULL RE 24" T 4 G INT-APA RATED C39. S. KOOT FIERTITING SHULL RE 24" T 4 G INT-APA RATED C39. S. KOOT FIERTITING SHULL RE 24" T 4 G INT-APA RATED C30. S. KOOT FIERTITING SHULL RE 24" T 4 G INT-APA RATED C30. S. LUCK STALL RE 24" T 4 G INT-APA RATED C30. S. KOOT FIERTIGA AND IDCOULCODES. S. MILLE RE 24" T 4 G INT-APA RATED C30. S. LUCK STALL RE 24" T 4 G INT-APA RATED C30. S. LUCK STALL RE 24" T 4 G INT-APA RATED C400 C400 C400 C400 C400 C400 C400 C40	SCALED NOTE AGE I. NOTE AGE I. NOTE AGE I. NOTE 3. NOTE 3. NOTE 1. NOTE 3. NOT
	APPLICANT / OWNER VERIFIED AU ARFANT S VA PROJECT APROVED PROPOSED APARTMENT APROVED ADDRESS SIGNED 37 FRANCIS SIT, REVERE, MA
 GENERAL NOTES. THE BUILDER SHAL VERY THAT SITE CONDITIONS ARE CONSISTENT WITH THESE THE UNLOSE SHALL DE CONSISTENCIES DI THAT SITE CONDITIONS ARE CONSISTENT THAT SITE CONDITIONS ARE CONSISTENT AND SECTION OF THAT SITE CONDITIONS ARE CONDITIONS AND SECTION OF THAT SITE CONDITIONS ARE INCLUDING CODES SHALL PERVISE SHALL DE CONSISTENCIES STATE CONDITIONS ARE INCLUDING CODES SHALL PERVISE SHALL DE CONSISTENCIES STATE CONDITIONS ARE INCLUDING CODES SHALL PROVIDES SHALL PERVISE SATE CONDITIONS ARE INCLUDING CONSTRUCTOR SHALL DE CONDITION RESISTENTIAL DE CONDITION OF THE PLANS CONSTRUCTOR SHALL DER CONDITION OF THE PLANS CONSTRUCTOR SHALL DER CONDITION OF THE PLANS CONSTRUCTOR SHALL DES COLON NEESS ONER THE INTERVICE AND FROMALINI OF MARE CONSTRUCTOR SHALL DE CONDITION OF THE PLANS CONSTRUCTOR SHALL DE CONTRACTOR SHALL DE C	Engineers, Architects & Associates MARCOS A DEVERS, P.E. MARCOS A DEVERS, P.E. MARCOS S581, 978 804 7566

Attachment: PH.C2403.35FrancisStreet (24-081 : Special Permit, C-24-03, 35 Francis Street)

4.a

Ashley Melnik

From: Sent: To: Subject: fstringi@revere.org Friday, January 26, 2024 5:30 PM mdjincorporated@comcast.net; Ashley Melnik; Louis Cavagnaro Application Review Comments

CITY OF REVERE APPLICATION REVIEW

City of Revere Site Plan Review Review Comments

From:	Frank Stringi
Date:	January 26, 2024
Application #:	SPR24-000005
Address:	35 FRANCIS ST
Description:	Renocation to 4 unit multifamily home updating inside units
Review Status:	Denied

Thank you for your recent permit application for Renocation to 4 unit multifamily home updating inside units. I have completed my initial review and my comments are listed below, you can view marked up plans on our <u>CLICK HERE TO</u> <u>VIEW YOUR APPLICATION</u>. Please note that you may receive additional comments from other city departments as your application is reviewed. You can follow the progress of your application by clicking on the link to the online portal above and signing into your account.

Reviewer: Frank Stringi, Community Development, Denied

1. This plan has been denied for the following reasons: In accordance with Section 17.40.030, the extension of a nonconforming use (adding more bedrooms) may only be allowed by special permit of the City Council.

NOTE: If your application is marked "Resubmittal Required", you do not need to submit a new application. Log back into your account and edit either your Registration or Permit as requested in the comments.

Please do not reply to this automated email. All resubmittals should be done using our online portal at <u>www.citizenserve.com/revere</u> re-review. Furnishing the above requested information will help expedite the approval of your application.

7	124	13				-	1 of 1 RES	RESIDENTIAL		ADDAICED.	Total Card /	Total Parcel
Map	Block	Lot	Lot2		Lot3	ບັ	CARD	4	Revere USE	USE VALUE:	1,103,600/ 1,183,600/	1,183,600
PROPERTY LOCATION	N Direction/Street/City	ity	IN PROCESS APPRAISAL SUMMARY Use Code Land Size Building Value	RAISAL SUM Size Building		Yard Items Land	Land Value To	Total Value		ASSESSED: 1,11	1,183,600/	1,183,600
35 ERSHIP CT: ALI ARFAA	FRANCIS ST, REVERE			6	903,400	8	8	000	SW COR HOPKINS ST LOT A	7/124/13/ GIS Ref	/13/ Ref	
Owner 2: Owner 3:			Total Card	0.119	903,400	7,800	272,400	1,183,600	Entered Lot Size	GIS Ref		•
Street 1: 37 FRANCIS ST Street 2:			1 001al rarce 0.119 Source: Market Adj Cost	U.119 Adj Cost	Total Value pe	7/2/400 / 2000 / 2000 2/2/40 Total Value per SQ unit /Card: 295.31		7,183,600 /Parcet: 295.31	Total Land: 5187 Land Unit Type SF	Insp Date	** ** 	Properties Inc.
REVERE			PREVIOUS ASSESSMENT					Parcel ID 7	7-124-13	120311]	USER DEFINED
	Critry Own Occ	.00	Tax Yr Use Cat	100	Land \$	<u>e</u>	den -	Asses'd Value	S.			Prior Id # 1: KB
PREVIOUS OWNER	-24(I		2024 111 FV	903,400 903,400		1	1,183,600 1,183,600	1,183,600 Year End Roll	ar End Roll 11/20/2023	PRINT	Time Prior 1d # 3:	0#3
Owner 1: REQUARTH - J	- YOUK			008'6/2	•••	.119 227,500	4	Ye			17:13:36 Prior 1d # 1:	2 # 0
Owner 2: -			2022 111 FV	621,400		119 216,300	845,500	Te Ye	Year End Roll 12/30/2021	ן עו		0#2. d#3:
Twn/City/REVERE			Ħ	621,400		i.		, Ke		Date	1	ld # 1:
	Cnty		- 2021 111 FV 2021 111 PTCH	571,900 522,500	7800	119 200,300	730.600	730.600 patch	Year End Roll 1/2/15/2020 batch 8/19/2020	08/07/23	10:09:29 Prior Id # 2:	0 # 5
Postal: 02151				LION					.vd	2031		ASR Man: 7
NARRATIVE DESCRIPTION	TION we of land mainly class	نارما عد	Grantor	egal Ref	Type Date	Sale Code	Sale Price	V Tst Verif	Ē			Fact Dist
APT 4-8 with a APT 4-8 Bui	liding built about 1920. h	aving aving	REQUARTH JUDY		8/3/2023			Ŷ			Reva	Reval Dist
primarily VINYL Exterior and 4008 Square Feet, with 4 Units,	d 4008 Square Feet, with	h 4 Units, 4	SILVERMAN ROSA	630-175 /	12/1/2009	FAMILY						Year
Baths, 0 3/4 Bath, 0 HalfBath, 16 Rooms, and 4 Bdms.	th, 16 Rooms, and 4 Bdr	ms.		.	1/1/1900						LandF	LandReason:
OTHER ASSESSMENTS					A 101		NOT BE AVAILABLE AVAI	1 1 1 1 1 1 1 1 1 1 1 1 1 1 1 1 1 1 1			Bid	BidReason:
Code Descrip/No	Amount	Com. Int		-							CMIUISING	JISTICE Dation
a construction and family sets to a construction of the formation of the set	A set of a set of the theorem is the set of the set								and a consider a state of the s			Nauo.
			BUILDING PERMITS	IS		-			ACTIVITY INFORMATION	MATION		
			Date Number	Descrip	Amount C/O 1	Last Visit Fed C	Fed Code F. Descrip	Comment		Result	By	Name
PROPERTY FACTORS Item Code Description	% Item	Code Description				1				ED		ROBBIE MC
	water	indinana l							4/18/2001 MEAS & INSP		330 MAL	MALE MUGKALH
0	Sewer											
L L	Electri			·····					1 and 1.1 When the Manual Control of Section 1.1 and 1.1 an	tener i de la sub-tener tener i		
Census: Firm Haz			· · · · · · · · · · · · · · · · · · ·						A D SHIP CARE AND A D SHIP CAR	and a second second second second		
	Tono			:	:							
9	Street								· · · · · · · · · · · · · · · · · · ·			
									Sign.	1997 - 1997 - 1997 - 1997 - 1997 1997 - 1997 - 1997 - 1997 - 1997 - 1997 - 1997 - 1997 - 1997 - 1997 - 1997 - 1997 - 1997 - 1997 - 1997 - 1997 -	11 13 14 1 1	/ /
D SECTION	(7 lines only)									5		
tad Fad		Unit Type Lar	Land Type LT Base	Price ,	Neigh	h Neigh Infi 1 Mod Infi 1	% inf2	% Im13 %	₹_	Code Fact 1	Use Value	Notes
111 APT 4-8	1	Sq Feet SITE	1.0	0 8.5	6.18 5 1.00				272,409 0		272,400	
Pac		· · ·				-					•	
cke												
et P												
	-] ۱				4.
	Total SF/SM:15187	5187	Parcel LUC: 111 APT 4-8	APT 4-8	Prime NB Descl5				Totat: 272.409 Spi Credit	Ĕ	Total: 272.400	a
laime		Attachi	Attachment: PH.C2403.35FrancisStr	3.35Franci	sStreet (24-081		: Special Permit,	it, C-24-03	C-24-03, 35 Francis Street)			

EXTERIOR INFORMATION	BATH FEATURES	COMMENTS	<u></u>	SKETCH			
Type:96 - APT 4-8	4				EFP	EFP	
Sty Ht/2 - 2 STORIES	A Bath: Rating:			-	•		
					ا رعها کے لیے لیے لیے لیے لیے لیے لیے لیے لیے لی	, 0, , 0,	
2						4	
Drime Mall-1 - WOOD	1/2 Bath: Rating:						-
Ł	% OthFix Ratino:	RESIDENTIAL GRID					
Roof Struct 4 - FLAT	OTHER FEA	1st Res Grid Desc Line	# Units 4				
Roof Cover 4 - TAR+GRAVEL	Kits: 4 Rating: AVERAGE	Level FY LR DRID K	FR RR BR FB HB L 20				
Color: CREAM		Other					
View / Desir					SFL SFL	Ş	
GENERAL INFORMATION	WSFlue: Rating:						
₹ſ	CONDO INFORMATION				BMI 1 200	BMI 1 2000 1	
1920	Location	RMs: 16 BRs: 4	Baths: 4 HB		ļ 		
	2001-100-1				EFP		
	Name	2	BRS		FFL		
	DEPRECIATION	4 4	4 J M		(e) 		
INTERIOR INFORMATION	wa-Good	25 % Additions:			4	14	
_		<u>انامی</u> ۲			ģ		
- PLASTER	A 1997	w Baths					
X	50%					0FP	
- 1	1 Trovemdes		f / Totals / / / / / / /				
Prim Floors: 3 - HARDWOOD		25.6 % 25.6 % 25.6 %	16 4	CIIB ADEA		CIR APEA DETAIL	·····
				Code Description Area - SO	Rate - AV	Inden Value Sub %	
SEMULTETZ - CUNCKELE	Basic \$ / SQ: 325.00	COMPARABLE SALES		臣	239.610	Area Usbl Descrip	
Sublioor	Size Adj.: 0.79940116	Rate A Parcel ID V I J M Cate A	Sale Price	BMT BASEMENT		119,806	
	Constradi. 0.92227602					479,225	
						7,790	
	Other Features: 123500			OFP OPEN FRM PRC		2,331	
STREET - OIL	Grade Factor: 1.00			STG STORAGE	51 9.920	206	
E	NBHD Inf 1.0000000				والمحافظة والمحافظ		
THEAT LYPE	NBHD Mod	WtAV\$/SQ: AVRate:	Ind.Val	Net Sketcher Area 6 459		1.090.799	
W. Hoatot- 400	A REAL OF FACTOR 1.00			Size Ad 4008 Gree Area	6459	4008	
	T		Valiou(Nee 133.6/		IMAGE	AcceceDro Patriot Pronerties. Inc	es. Inc
						1.200	
		Serial #		uolor] 			
	13		PARC	7-124			
Code 1: Description A Y/S Cth	SizeDim (SizeDim (SizeDim (Size)) Con (Year, SizeDim)	SizeDim and Qual Con A earling Unit Price D/S. Dep (2010) (Fact INB Factoria)	Appr.Valt	Juńs: Value	A.		
2 CARAGE	1/22X20 A AV 1920	19.3/1 30 111	/,800	/ 800			
						đ	
				and the second se			
		and a second					
Pa			÷-				
						「「「「「「「「「「「「」」」」」」」「「「「」」」」」」」」「「「」」」」」」	
ket						あって、 した。 ない、 たいで、 ない、 たいで、 ない、 たいで、 ない、 たいで、 ない、 たいで、 ない、 たいで、 ない、 たいで、 ない、 たいで、 ない、 たいで、 ない、 たいで、 ない、 たいで、 ない、 たいで、 ない、 たいで、 ない、 たいで、 ない、 たいで、 ない、 たいで、 ない、 たいで、 ない、 たいで、 ない、 たいで、 ない、 たいで、 ない、 たいで、 ない、 たいで、 ない、 たいで、 ない、 たいで、 ない、 たいで、 ない、 たいで、 ない、 たいで、 たいで、 たいで、 たいで、 たいで、 たいで、 たいで、 たいで、 たいで、 たいで、 たいで、 たいで、 たいで、 たいで、 たいで、 たいで、 たいで、 たいで、 たいで、 たいで、 たいで、 たいで、 たいで、 たいで、 たいで、 たいで、 たいで、 たいで、 たいで、 たいで、 たいで、 たいで、 たいで、 たいで、 たいで、 たいで、 たいで、 たいで、 たいで、 たいで、 たいで、 たいで、 たいで、 たいで、 たいで、 たいで、 たいで、 たいで、 たいで、 たいで、 たいで、 たいで、 たいで、 たいで、 たいで、 たいで、 たいで、 たいで、 たいで、 たいで、 たいで、 たいで、 たいで、 たいで、 たいで、 たいで、 たいで、 たいで、 たいで、 たいで、 たいで、 たいで、 たいで、 たいで、 たいで、 たいで、 たいで、 たいで、 たいで、 たいで、 たいで、 たいで、 たいで、 たいで、 たいで、 たいで、 たいで、 たいで、 たいで、 たいで、 たいで、 たいで、 たいで、 たいで、 たいで、 たいで、 たいで、 たいで、 たいで、 たいで、 たいで、 たいで、 たいで、 たいで、 たいで、 たいで、 たいで、 たいで、 たいで、 たいで、 たいで、 たいで、 たいで、 たいで、 たいで、 たいで、 たいで、 たいで、 たいで、 たいで、 たいで、 たいで、 たいで、 たいで、 たいで、 たいで、 たいで、 たいで、 たいで、 たいで、 たいで、 たいで、 たいで、 たいで、 たいで、 たいで、 たいで、 たいで、 たいで、 たいで、 たいで、 たいで、 たいで、 たいで、 たいで、 たいで、 たいで、 たいで、 たいで、 たいで、 たいで、 たいで、 たいで、 たいで、 たいで、 たいで、 たいで、 たいで、 たいで、 たいで、 たいで、 たいで、 たいで、 たいで、 たいで、 たいで、 たいで、 たいで、 たいで、 たいで、 たいで、 たいで、 たいで、 たいで、 たいで、 たいで、 たいで、 たいで、 たいで、 たいで、 たいで、 たいで、 たいで、 たいで、 たいで、 たいで、 たいで、 たいで、 たいで、 たいで、 たいで、 たいで、 たいで、 たいで、 たいで、 たいで、 たいで、 たいで、 たいで、 たいで、 たいで、 たいで、 たいで、 たいで、 たいで、 たいで、 たいで、 たいで、 たいで、 たいで、 たいで、 たいで、 たいで、 たいで、 たいで、 たいで、 たいで、 たいで、 たいで、 たいで、 たいで、 たいで、 たいで、 たいで、 たいで、 たいで、 たいで、 たいで、 たいで たいで、 たいで たいで たいで たいで、 たいで たいで たいで たいで たいで たいで たいで たいで	r T
t P				a construction of the second		「なない」のないには、「「「「「「」」」のないで、「」」	
g.							4.
51						「「一般の小事子」」にも認知していたとうない	a
rein	Attachment: PH	Attachment: PH.C2403.35FrancisStreet (24-081 : Special Permit, C-24-03, 35 Francis Street)	24-081 : Specia	al Permit, C-24-03, 3	35 Francis Street)		
]							

45 FRANCIS ST	7-124-11	21 FRANCIS ST	7-125-20	26 FRANCIS ST	7-126-4
	LUC: 104		LUC: 104		LUC: 104
HENRIQUEZ MARCO E		21 FRANCIS REALTY TRUST			
PORTILLO ELSA NOELIA N		XHENGO ALKETA TRUSTEE		PORTILLO GERSON VILLEDA	
45 FRANCIS ST		76 CENTRAL AVE		26 FRANCIS ST	
REVERE, MA 02151		Revere, MA 02151		REVERE, MA 02151	
41 FRANCIS ST	7-124-12	80 HOPKINS ST	7-125-21	32 FRANCIS ST	7-126-5
	LUC: 111	BERTMAN GEORGE LIFE ESTATE	LUC: 104	BASTIDAS NAHIR	LUC: 111
41 FRANCIS STREET, LLC		BERTMAN MURIEL LIFE ESTATE		32 FRANCIS ST	
P O BOX 2483				REVERE, MA 02151	
WOBURN, MA 01888		80 HOPKINS ST REVERE, MA 02151			
35 FRANCIS ST	7-124-13	HOPKINS ST	7-125-22 LUC: 132	38 FRANCIS ST	7-126-6A
ALI ARFAAT S	LUC: 111	BERTMAN GEORGE LIFE ESTATE	100. 132	TERESA GRASSO LIVING TRUST 1/	
37 FRANCIS ST		BERTMAN MURIEL LIFE ESTATE		GRASSO LORENZO LIFE ESTATE	
REVERE, MA 02151		80 HOPKINS ST		38 FRANCIS ST	
		REVERE, MA 02151		REVERE, MA 02151	
76 - UOD/200 PT	7-124-14	74 HOPKINS ST	7-125-23	48 FRANCIS ST	7-126-9
75 HOPKINS ST	LUC: 104		LUC: 104		LUC: 101
CANELAS RUDY P		AGUIRRE EDIS		HOSSAIN MD AKMAL	
75-77 HOPKINS ST		DELUCCHI GISELLA E		AKTER DAIZY	
REVERE, MA 02151		25 MORRISON AVE		48 FRANCIS ST	
		WAKEFIELD, MA 01880		REVERE, MA 02151	
60 1100KN/0 07	7-124-15	66 HOPKINS ST	7-125-24		
69 HOPKINS ST	LUC: 104		LUC: 104		
FRITZ STEVEN D		CARDONA-MONZON VICTOR			
71 HOPKINS ST		GONCALVES YURI D			
REVERE, MA 02151		66 HOPKINS ST			
		REVERE, MA 02151			
63 FRANKLIN AVE	7-125-13	223 WALNUT AVE	7-126-18		
	LUC: 101	BAY COVE HUMAN SERVICES, INC	LUC: 959		
BALBIN OSCAR GUZMAN		66 CANAL SST			
2 NEPTUNE RD		BOSTON, MA 02114			
SUITE 214 EAST BOSTON, MA 02128					
67 FRANKLIN AVE	7-125-14	215 WALNUT AVE	7-126-19		
67 TRANSLIN AVE	LUC: 104		LUC: 111		
TOUSSAINT JOSEPH B		215 WALNUT AVENUE IRREVOCABLE	TRUST		
2795 NICOLE AVE		TUMMINO GIUSEPPE TRUSTEE			
KISSIMMEE, FL 34744		215 WALNUT AVE			
		APT 1			
		REVERE, MA 02151	7-126-2		
71 FRANKLIN AVE	7-125-15 LUC: 104	16 FRANCIS ST	LUC: 104		
URSINO NICOLA	2000 IVT	VIOLA IRREVOCABLE FAMILY TRUST			
URSINO MIRELLA		VIOLA MICHAEL TRUSTEE)	
71 FRANKLIN AVE		16 FRANCIS ST		THIS IS A TRUE &	ATTESTED
REVERE, MA 02151		REVERE, MA 02151		COPY OF THE RECO ASSESSOR'S OFF	ICE OF THE
	7-125-16	207 WALNUT AVE	7-126-20	CITY OF REV	VERE
73 FRANKLIN AVE	LUC: 104		LUC: 104	Sujar sha	un-
VAQUERANO TRANCITO		DUSHINSKI SUSAN E		DATE:	<u>× 7</u>
73 FRANKLIN AVE		207 WALNUT AVE			
Revere, MA 02151		REVERE, MA 02161			
			7 406 0		
13 FRANCIS ST	7-125-19 LUC: 104	22 FRANCIS ST	7-126-3 LUC: 104		
MEJIA YENNYM	101	HAMMOUOUALI NAJIA			
MENDEZ JULIO C		22 FRANCIS ST			
13-15 FRANCIS ST		Revere, MA 02151			
Revere, MA 02151					
	-				

Attachment: PH.C2403.35FrancisStreet (24-081 : Special Permit, C-24-03, 35 Francis Street)

4.a

5.a

PUBLIC HEARING

Notice is hereby given in accordance with the provisions of Chapter 40A of the Massachusetts General Laws and Section 17.40.030 of the Revised Ordinances of the City of Revere that the Revere City Council will conduct a public hearing on Monday evening, February 26, 2024 at 6:00 P.M. in the City Councillor Joseph A. DelGrosso City Council Chamber, Revere City Hall, 281 Broadway, Revere, MA 02151 on the application of Jewel Saeed, 55 Berkshire Street, Swampscott, MA 01907, requesting a special permit from the Revere City Council to reconstruct and expand an existing non-conforming structure, by razing the existing structure and constructing a 5-story boutique hotel containing approximately 104 rooms and 32 parking spaces at 185 Squire Road, Revere, MA 02151.

A copy of the aforementioned application (C-24-04) is on file and available for public inspection in the office of the City Clerk, Revere City Hall, Revere, Massachusetts, Monday through Thursday from 8:00AM to 5:00PM and on Friday 8:00AM-12:00PM. Proponent/opponent testimony will be accepted in writing on or before February 20, 2024. Testimony can be submitted via email to <u>amelnik@revere.org</u>.

Attest:

Ashley E. Melnik City Clerk

Revere Journal Check attached #1250 02/07/2024 02/14/2024

Packet Pg. 53

FORM B

APPLICATION	NO.	6-24.04
DATE:	31/2	24

City of Revere, Massachusetts Revere City Council Application For **Special Permit**

All parts of this application and the attached documents shall be completed and submitted under the pains and penalties of perjury. Incomplete filings may be rejected.

The applicant must be prepared to present data that tends to indicate that the public convenience and welfare will be substantially served by granting the exception or permission requested. That the exception or permission requested will not tend to impair the status of the neighborhood; that the exception or permission requested will be in harmony with the general purposes and intent of the Revised Ordinances of the City of Revere.

I hereby request a hearing before the Revere City Council for the following:

- A. Application for Planned Unit Development Title 17, Chapter 17.20, Section 17.20.010, 17.20.200 (Revised Ordinances of the City of Revere),
- Β. Application for Special Permit (Revised Ordinances of the City of Revere), Title 17, Chapter 17.16, Section 17.40.030
- C. Application for Special Permit for Alteration and Extension of Nonconforming Uses (Revised Ordinances of the City of Revere), Title 17, Chapter 17.40, Section 17.40.020.
- 1. Applicant submitting this application is:

Name: <u>Jewel Saeed</u>	
Address: _55 Berkshire Street, Swampscott, MA 01907	
Tel. #:(617) 888-1997	
Email:jewelsaeed@icloud.com	€ : 2 € : 2 ,
2. Applicant is: Tenant Licensee X Prospective Purchaser	
Owner Other (Describe)	PHY PH 3
	C)

5.a

3. The following person is hereby designated to represent the applicant in matters arising hereunder:

Name: <u>Lou Markakis, Lynnway Associates</u>
Title: President
Address: <u>152 Lynnway, Suite 3A, Lynn, MA 01902</u>
Tel. #:(781) 558-8518
Email: <u>markakislou@gmail.com</u>
4. The land for which this application is submitted is owned by:
Name: <u>324 Princeton, LLC, Reginaldo Piccinato (manager)</u>
Address:153 Court Road, Winthrop, MA 02152
Tel. #:(617) 895-9410
5. The land described in this application is recorded in Suffolk County Registry of Deeds,
Book <u>66496</u> , Page <u>212</u> . Certificate # (if registered),
Book, Page
6. Plans describing and defining the Exception to Use Regulations In Certain Districts, the Special Permit of Special Permit For Alteration and Extension of Nonconforming Uses are included herewith and made a pa hereof and are titled and dated:
"Proposed Hotel 185 Squire Road, Revere, MA" prepared by David Barsky, Architect and dated January 26, 2024
Lot # _ <u>Map 27 Block 439V Lot 2</u> Sq. Ft <u>15,705+/- s.f.</u>
7. A map describing the land uses of adjacent and nearby properties is included and made a part of this

application.

8. A locus map (8½" x 11") copy of City of Revere or USGS topographic sheet with site marked for which permit is requested is included and made a part of this application.

9A. Is the site of this application subject to the Wetland Protection Act (M.G.L., Chapter 131, Sec. 40A or Chapter 130, Sec. 105)?

yes no X do not know

9B. Is the location of the site of this application within 100 feet of:

_____ a coastal beach; _____ salt marsh; _____ land under the ocean;

____ do not know; __**X**___no.

10. Describe the property for which this application is being submitted (including dimensions of land, existing buildings, if any, availability of utilities, sewer, water, etc.):

The subject property is located at 185 Squire Road and is shown on the Revere Tax Maps as Map 27 Block 439V Lot 2 and is comprised of approximately 15,705 s.f. The property is located in the HB Zoning District. The property is occupied by an existing two story commercial building and accessory paved parking lot containing 28 parking spaces. The existing building is pre-existing, non-conforming due to non-conforming rear and side yard setbacks.

The subject property is currently served by municipal water and sewer located in Squire Road. In the current condition there are no stormwater controls located on-site as a result storm water runoff generated by the subject property flows un-mitigated into the municipal drainage system.

11. What is the nature of the exception or special permit requested in this application?

The proposed project includes the demolition of the existing structure(s) and the construction of a proposed 5-story boutique hotel containing approximately 104 rooms and 32 parking spaces. The construction will be a podium style construction with four (4) stories of hotel rooms over a podium of parking and hotel amenity/service space. The proposed development will result in the following non-conformities:

- Front Yard Setback (0-ft where 20-ft is required)
- Side Yard Setback (0-ft where 20-ft is required)
- Rear Yard Setback (3-ft where 30-ft is required)
- FAR to allow 3.5 where 1.0 is allowed
- To allow 32 parking spaces where 78 (0.75 per room) are required

Date of denial by Building Inspector and/or Planning Board

<u>January 16, 2024</u>

I hereby certify under the pains and penalties of perjury that the foregoing information contained in this application is true and complete.

Signature of Applicant enature Юw

01-31-24

Date

Date

24 Date

Signature of Designated Representative

Received from above applicant, the sum of \$ ______ to apply against administrative and mailing costs.

General Disclosure of Constituent Information Relative to Applications Submitted to the Revere City Council For Authorizations, Permits, Special Permits, Licenses, Variances, Orders of Conditions, Approvals, Modifications and Amendments Which are Subject of Proceedings Before the Revere City Council

1. Name and residential address of party submitting application:

Name: Tewe/ Saeed
Address: 55 BerKshire Street, Swampscott, MA 01907
2. Name and residential address of each landowner on whose property subject matter will be exercised: (Attach additional pages, if necessary.)
Name: <u>Reginaldo Piccinato (Mar) 324 Princeton LLC</u> Address: <u>153 Court Road, Winthrop, MA 02157</u>
Address: 153 Court Road, Winthrop, MA 02152
3. If the party is a partnership, state the name and residential address of all partners within sixty (60) days of this application:
Partner's Name:
Address:
4. Name and residential address of each party to whom subject authorization will be issued:
Name: <u>Tewel Saeed - 324 Princetin LLC (Manager</u> Address: <u>55 Berkshive St. Swampscott MA 01907</u>
Address: <u>55 Berkshive St. Swampscott MA 01907</u>
 5. If the party is a trust, provide the name and residential address of each trustee and beneficiary within sixty (60) days of this application:
Trustee's Name: <u>NA</u>
Address:
The trust documents are on file at and will be delivered upon request.
6 If the party is a joint venture, state the name and residential address of each person, form of company that is party to the joint venture within, sixty (60) days of the filing of this application.
Joint Venture Name:
Address:
A copy of the Joint Venture agreement is on file at and will be delivered upon request.

Packet Pg. 58

Attachment: PH.C2404.185SquireRoad (24-082 : Special Permit, C-24-04, 185 Squire Road)

5.a

General Disclosure Form

.

7. If the party is a corporation, provide the name and residential address of each officer, director and shareholder owning more than 50% of the interest in the Corporation within sixty (60) days of the date of this application:

Officer's Name:
Officer's Name:/V/F1
Address:
Director's Name:
Address:
Shareholder's Name:
(50% or more) Address:
8. If the party is a General Partnership, provide the name and residential address of each partner in the partnership within sixty (60) days of the date of this application.
General Partner's Name:
Address:
9. If the party is a Limited Partnership, provide the name and residential address of each General Partner of Limited Partnership within sixty (60) days from the date of this application.
General Partner's Name of Limited Partnership:
Address:
10. If the business is conducted under any title other than the real name of the owner, state the time when, place where, the certificate require by Mass. General Law, Chapter 110, Section 5, is on file:
The foregoing information is provided under the Pains and Penalty of Perjury. Signature of each party and landowner:

Request for Finding of Fact – Special Permit

Now comes the applicant <u>Jewel Saeed</u> who has applied to this Honorable City Council for a special permit for property located at <u>185</u> <u>Squire Road</u> and asks that said Council make the following findings of fact:

- 1. That the proposed use would be in harmony with the general purpose and intent of the Zoning Ordinance for the following reasons:
 - (a) The hotel use is allowed as of right in the HB Zoning District
 - (b) A hotel use would be consistent with the character of the area and beneficial to the community as a whole.
 - (c) There are other hotel uses on the Squire Road corridor and given its proximity to Logan Airport the use is an appropriate use for the zoning district and surrounding area.
- 2. That the specific site is an appropriate location for such use for the following reasons:
 - (a) The site is located in close proximity to Logan Airport.
 - (b) The site is located in a zoning district which allows the hotel use.
 - (c) The site is surrounded by retail and restaurant uses which would benefit from the proposed development. The use is also in harmony with the surrounding uses.
- 3. That the specific site has adequate public sewerage and water facilities and water systems for the following reasons:
 - (a) The site is serviced by a municipal water main and a municipal sewer main both of which are located along the property's frontage on Squire Road.
 - (b) There is adequate water and sewer capacity to support the proposed use.
 - (c) The project will perform any necessary repairs to the water and sewer infrastructure located along the subject property's frontage.
- 4. That the use as developed will not adversely affect the neighborhood, for the following reasons:
 - (a) The use is allowed as a matter of right in the HB Zoning District
 - (b) The use will enhance the surrounding restaurant and retail uses.

(c) The use contains on-site drop off area and parking for patrons of the proposed establishment and will not impact the neighborhood.

Page 2 Finding of Fact Form

5. That there will not be a nuisance or serious hazard to vehicles or pedestrians using <u>Squire Road &</u> <u>Lechmere Street</u> for the following reasons:

(streets)

- (a) All vehicular access to and from the site will be via Lechmere Street.
- (b) The cement concrete sidewalks and pedestrian ramps on Squire Road and Lechmere Street along the subject property's frontage will be re-constructed as part of this project. In addition a "vehicle exiting" beacon will be provided to alert pedestrians that vehicles are exiting.
- (c) The hotel will include a drop-off area where a valet service will place vehicles in the parking lot.
- 6. That adequate and appropriate facilities will be provided for the proper use, for the following reasons:
 - (a) The site will include a storm water management system to renovate the quality and mitigate the quantity of storm water runoff generated by the site.
 - (b) The facility will include a trash room that will be maintained by a private contractor.
 - (c) The facility will use low impact design measures to mitigate water and power consumption.

Date: Respectfully submitted by:

5.a

To: Richard Viscay, Director of Finance

From: Ashley E. Melnik, City Clerk

Subj: Review of Taxes, Assessments, Betterments and Other Municipal charges Relative to an Application for a City of Revere License and/or Permit.

Date:

Requested Return

Date: _

Hearing Date:

In accordance with the provisions of Section 57(a), of Chapter 40 of the Massachusetts General Laws, and Title 3, Chapter 3.04, Section 3.04.020 of the Revised Ordinances of the City of Revere, I herewith request information relative to the payment of the City of Revere real estate taxes, assessments, betterments and other municipal charges concerning the following persons, corporations or business enterprises who have made application for a City of Revere license or permit or renewal thereof:

Name of Applicant: (person, corporation or business enterprise applying cense or permit) treet Sirp PU

pscott Address of Applicant: (business address of above person, corporation or business enterprise) Trevere Koad C re **Location Address:**

(location of property for which license or permit is required.

Certification

Pursuant to M.G.L. Chapter 62C, Sec. 49A, I certify under the penalties of perjury that I, to my best knowledge and belief, have filed all state tax returns and paid all state taxes required by law.

Signature of Individual or Corporate Name

1qv) 324 Princeton LhC/R bv: Corporate Officer (if applicable)

Certification

Pursuant to M.G.L. Chapter 40, Section 57(a), and Title 3, Chapter 3.04, Section 3.04.020 of the Revised Ordinances of the City of Revere, Massachusetts, I hereby certify, under penalties of perjury, that I have paid all City of Revere real estate taxes, water and sewer assessments and any other municipal charges required under law.

Signature of Individual or Corporate Name

by: 324 Princeton LLC (Mgr) Corporate Officer (if applicable)

CITY OF REVERE APPLICATION REVIEW

City of Revere Site Plan Review Review Comments

From:	Frank Stringi
Date:	January 16, 2024
Application #:	SPR24-000003
Address:	185 SQUIRE RD
Description:	Proposed 104 Room Hotel
Review Status:	Denied

Thank you for your recent permit application for Proposed 104 Room Hotel. I have completed my initial review and my comments are listed below, you can view marked up plans on our <u>CLICK HERE TO VIEW YOUR APPLICATION</u>. Please note that you may receive additional comments from other city departments as your application is reviewed. You can follow the progress of your application by clicking on the link to the online portal above and signing into your account.

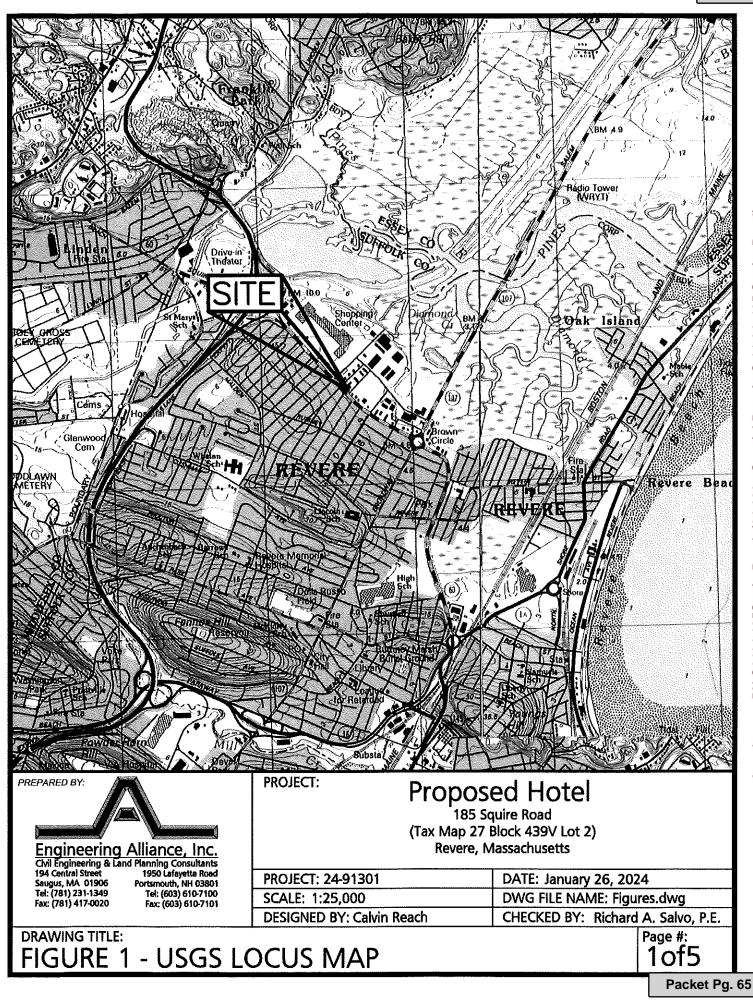
Reviewer: Frank Stringi, Community Development, Denied

1. This plan has been denied for the following reasons: In accordance with Section 17.40.030, the reconstruction and expansion of a nonconforming structure for a substantially different purpose may only be allowed by special permit of the City Council.

NOTE: If your application is marked "Resubmittal Required", you do not need to submit a new application. Log back into your account and edit either your Registration or Permit as requested in the comments.

Please do not reply to this automated email. All resubmittals should be done using our online portal at <u>www.citizenserve.com/revere</u> re-review. Furnishing the above requested information will help expedite the approval of your application.







PREPARED BY:

Engineering Alliance, Inc. Civil Engineering & Land Planning Consultants 194 Central Street Saugus, MA 01906 Tel: (781) 231-1349 Fax: (781) 417-0020 Fax: (503) 610-7100 Fax: (503) 610-7101

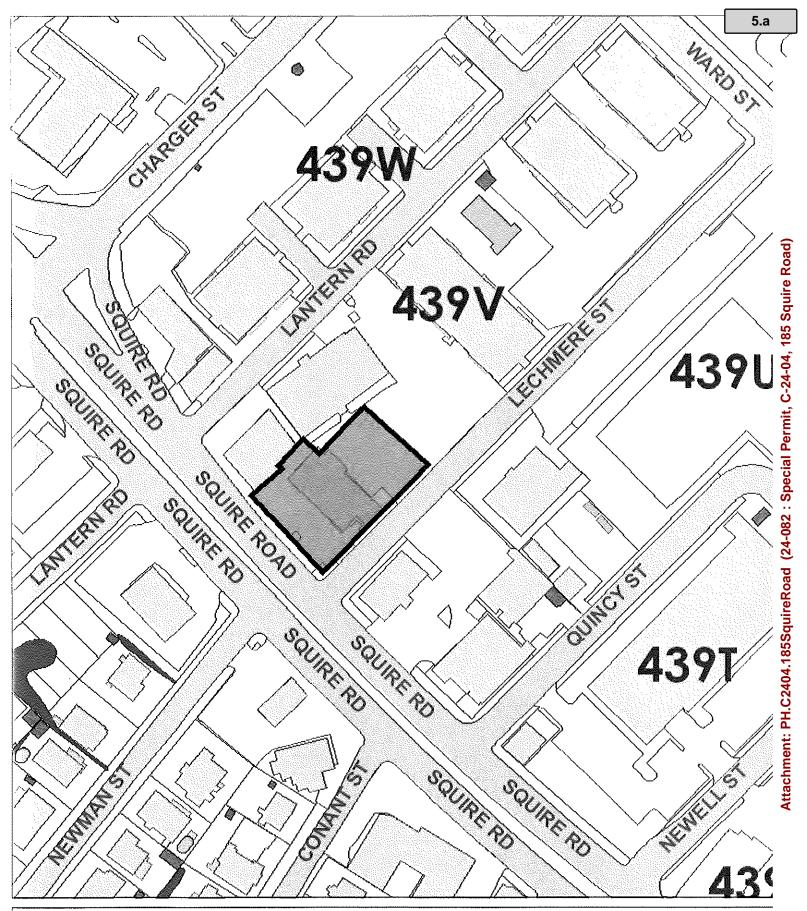
)	РНОТО	Page #: 20f5
ſ	DESIGNED BY: Calvin Reach	CHECKED BY: Richard A. Salvo, P.E.
	SCALE: 1"=400'	DWG FILE NAME: Figures.dwg
[PROJECT: 24-91301	DATE: January 26, 2024

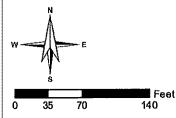
Proposed Hotel 185 Squire Road (Tax Map 27 Block 439V Lot 2)

Revere, Massachusetts


DRAWING TITLE: FIGURE 2 - ORTHO PHOTO

Packet Pg. 66

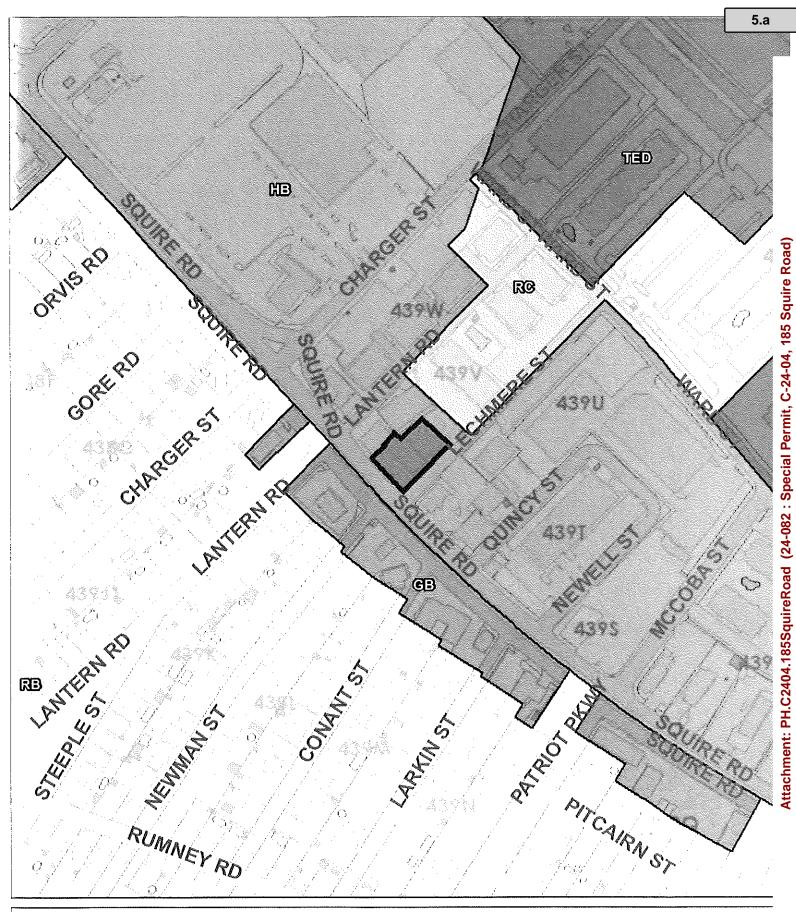


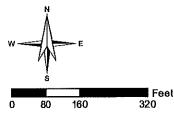


Assessors Figure




hformation presented is provided "as is " The City of Rovere, MA disclaims all representations or warrenties regarding GIS information. GIS deta is representative data only in no event withe City of Rovere be responsible by damageo of any mature whatecover resulting from use of or relarione yoon GIS information.

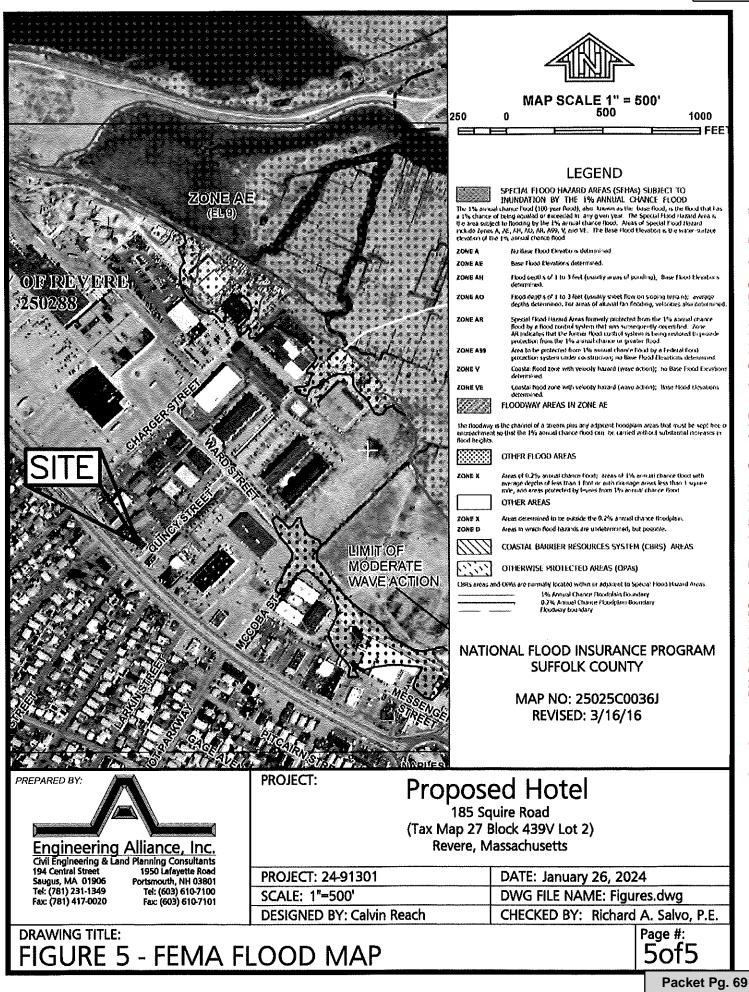




Zoning Map



hformation presented is provided "as & " The City of Reverse, MA disclarins all representations or warranties regarding GIS information. GIS data is representative data only in no event will the City of Revere be responsible for damages of any nature whatscover resulting from use of or relance upon GIS information.



Attachment: PH.C2404.185SquireRoad(24-082:Special Permit, C-24-04, 185 Squire Road)

City of Revere, Massachusetts Schedule of Fees for Public Hearing for Licenses, Permits, Zoning Amendment, Board of Appeals

Applicant is required to secure a certified list of abutters and abutters to the abutter as required by Chapter 40A, Section 11 of the Massachusetts General Laws from the City of Revere Board of Assessors and the Board of Assessors of neighboring cities and towns if required, and submit said certified list(s) to the City Clerk's Office with the completed application and separate checks listed below.

(The Board of Assessors shall provide a hard copy of the certified list(s) and two (2) sets of mailing labels to facilitate the mailing of first notices and decision notices.)

1.) City of Revere	<u>\$260.00</u>
For mailing of notices to abutters	
and mailing of decision notices. (\$80.00)	
For administrative expenses	
of the City Clerk's Office. (\$180.00)	
2.) Revere Journal	\$140.00
Legal advertising expenses	
relative to variance public hearing (\$70.00/week)	




Seaport Landing 152 Lynnway, Suite 3A, Lynn, MA 01902 Office: (781) 410-2959

LYNNWAY ASSOCIATES LOUIS MARKAKIS P.O. BOX 407 SWAMPSCOTT, MA DI907 PAY TO THE ORDER OF TWO HULDV-EN M&T Bank FOR SP Perimit App 185 Sprive Ref	1248 DATE Tan 25, 2024 10-4/220 S 260, 12 ty except Dollars Multip M
#001248#* #02200046#	6500324186#
LYNNWAY ASSOCIATES LOUIS MARKAKIS P.O. BOX 407 SWAMPSCOTT, MA 01907 PAY TO THE ORDER OF ONE HUNDATED FO, MIST Bank FOR	DATE The 25 202 cho 4/220 DATE The 25 202 cho 4/220 IS 140, do CT? Expected DOLLARS MILLING DOLLARS MILLING DOLLARS MILLING DOLLARS MILLING DOLLARS MILLING DOLLARS MILLING DOLLARS MILLING DOLLARS MILLING DOLLARS MILLING DOLLARS MILLING DOLLARS MILLING DOLLARS MILLING DOLLARS MILLING DOLLARS MILLING DOLLARS MILLING DOLLARS MILLING DOLLARS MILLING DOLLARS MILLING DOLLARS MILLING DOLLARS MILLING DOLLARS MILLING DOLLARS MILLING DOLLARS MILLING DOLLARS MILLING DOLLARS MILLING DOLLARS MILLING DOLLARS MILLING DOLLARS MILLING DOLLARS MILLING DOLLARS MILLING DOLLARS MILLING DOLLARS MILLING DOLLARS MILLING DOLLARS MILLING DOLLARS MILLING DOLLARS MILLING DOLLARS MILLING DOLLARS MILLING DOLLARS MILLING DOLLARS MILLING DOLLARS MILLING DOLLARS MILLING DOLLARS MILLING DOLLARS MILLING DOLLARS MILLING MILLING MILLING MILLING MILLING MILLING MILLING MILLING MILLING MILLING MILLING MILLING MILLING MILLING MILLING MILLING MILLING MILLING MILLING MILLING MILLING MILLING MILLING MILLING MILLING MILLING MILLING MILLING MILLING MILLING MILLING MILLING MILLING MILLING MILLING MILLING MILLING MILLING MILLING MILLING MILLING MILLING MILLING MILLING MILLING MILLING MILLING MILLING MILLING MILLING MILLING MILLING MILLING MILLING MILLING MILLING MILLING MILLING MILLING MILLING MILLING MILLING MILLING MILLING MILLING MILLING MILLING MILLING MILLING MILLING MILLING MILLING MILLING MILLING MILLING MILLING MILLING MILLING MILLING MILLING MILLING MILLING MILLING MILLING MILLING MILLING MILLING MILLING MILLING MILLING MILLING MILLING MILLING MILLING MILLING MILLING MILLING MILLING MILLING MILLING MILLING MILLING MILLING MILLING MILLING MILLING MILLING MILLING MILLING MILLING MILLING MILLING MILLING MILLING MILLING MILLING MILLING MILLING MILLING MILLING MILLING MILLING MILLING MILLING MILLING MILLING MILLING MILLING MILLING MILL
#001250# #02200046#	B-580324186"











CITY OF REVERE APPLICATION REVIEW

City of Revere Site Plan Review Review Comments

From:
Date:
Application #:
Address:
Description:
Review Status:

Frank Stringi January 16, 2024 SPR24-000003 185 SQUIRE RD Proposed 104 Room Hotel Denied

Thank you for your recent permit application for Proposed 104 Room Hotel. I have completed my initial review and my comments are listed below, you can view marked up plans on our CLICK HERE TO VIEW YOUR APPLICATION. Please note that you may receive additional comments from other city departments as your application is reviewed. You can follow the progress of your application by clicking on the link to the online portal above and signing into your account.

Reviewer: Frank Stringi, Community Development, Denied

 This plan has been denied for the following reasons: In accordance with Section 17.40.030, the reconstruction and expansion of a nonconforming structure for a substantially different purpose may only be allowed by special permit of the City Council.

5.a

The City of REVERE, MASSACHUSETTS



BOARD OF ASSESSORS Dana E. Brangiforte John J. Verrengla Mathew M. McGrath

Request for Abutters List

Date: Property Location: IRE Map: Block: Parcel: ginaldo Piccina **Property Owner:** VINCE Is request for special permit or variance? YES NO

If yes than 300Ft is required distance. If no, than please indicate requested distance below.

Requested Distance:

300 FT

Fee: \$80.00

Please make checks payable to City of Revere

Requester Information:

- 10 Lynnung Associates Guorp Name: 6 ite 3A Address: 70 **Telephone**:

281 BROADWAY · REVERE, MA 02151 · 781-286-8170 · FAX 781-286-8388

	14E 7721,800		721,844								15705 PriceUnits Sq Feet	Gode Fract
JMA				Commercial 2X4 INT COMM 2X6 SIGN COMM BUILD WALLS P		2002	Neigh 572	Commerci Unit	11/30/2002 8403 10/15/1998 5425 2/20/1997 4259 	130/150/2002 10/15/1997 2/20/1997	watter Sewer Electri Enctri Exmet Street Street Street Street	Z Vesculption // water 2 water Sewer 0 Sewer Sewer n Election Election n Election Election 0 Flood Haz: Topo 0 Street Street t Section (First 7 lines only) Use Uuc Dep
	TION esut	ACTIVITY INFORMATION Date 3/11/2015[MEAS & INSP		Ascrip The Comment of States	Deescrit	st Visit 簿 Fed Q	Amount/ CrO%: Last Visit/% Fed Code /*F: D	Descrip V	BUILDING PERMITS	الشناك، ان	Amount Mail Aligning	ERTY
ASR Map: 27 Fact Dist: Reval Dist: Vear LandReason:	12673	PAT ACCT.		Price V Tst Verification .740,000 No No	Sale	TAX DISTRICT	TA) Type Date 10/12/2021 9/6/2019 9/6/2019 1/1/1900	TON T/ Image: Control of the second se	SALES INFORMATION Grantor L PUNJAB LLC, 664 CAROLINE REALTY 6172 CAROLINE REALTY 6172 CAROLINE REALTY 6173 UNKNOWN 8333		NARRATIVE DESCRIPTION This parcel contains .361 Acres of land mainly classified as OFFICE with a OFFICE Building built about 1965, having primarily CONC BLOCK Exterior and 7276 Square Feet, with 10 Units, 0 Bath, 0 3/4 Bath, 10 HalfBaths, 0 Rooms, and 0 Bdm	NARRATIVE DESCRIF This parcel contains .361 / DFFICE with a OFFICE Bu primarily CONC BLOCK E 10 Units, 0 Bath, 0 3/4 Bath 3dm
	PRINT Date Time 01/25/24 15:09:36 LAST REV Date Time 09/23/22 16:04:03 apro			1,736,900 Year 1,736,900 Year 1,736,900 Year Year Year Year Year Year Year		- Calif. Viewe 7721,800 625,600 625,800 625,800 553,400 505,300 505,300		03,500 (3,500 (43,900 (48,300 (48,300 (6,200)	340 PTCH			02152 JS OWNER PUNJAB LLC - - - - - - - - - - - - - - - - - - -
Properties Inc. USER DEFINED	: GIS Ref InspiDate 03/11/15 112673!	二 32	27-439V	1,736,900 1,736,900 /Parcel: 238.72 Parcel ID		11,600 11,600 SQ unit/Card:	00 Value per		Total Gard 0.361 Total Farcel 0.361 Total Farcel 0.361 Total Farcel Market Adj Cost PREVIOUS ASSESSMEN Tax Yr f Use Cat - Bidg Val		Contry Occ	Owner 2: Owner 3: Street 1: 153 COURT RD Street 2: Two/City: WINTHROP
,900/ 1,736 ,900/ 1,736	LUE: 1,736,900/ SED: 1,736,900/ User/Acct <u>2//439///</u> GIS/Ref	LECHMERE ST LOT 195 INCL SQUIRE RD	LOIS 188 TO 198 PT LOT 191 SQUI LECHMERE ST L	Total Value : 1,736,900			LOTS L SUMMARY Building Value Variations 11,000 1,0003,500 11,600	61 SA	Lotz IN PROCESS APPRAI Use Code III Land Size 340 0.3		TION TION SQUIRE RD, REVERE	Map TY LOCA Alt No 324 PRINCE

		(24-082 : Special Permit C-24-04 185 Squire Road)		Attachment: PH C2404 185SmiireRoad	Attachment. P	79
2 STO		STEFANO INSURANCE, HURLEY CONST, SKIN	HURLEY CONST, SKIN			g. 7
/) Units: 10		CLINIQUE, 10 SUITES.				42 t P
Indation: 6 - SLAB	A SUBUI Rating: 1/2 Bath 10 Rating: AVERAGE				•	12
Prime Wall: 21 - CONC BLOCK	Rating:					Pac
Sec Wall: 6 - STUCCO 50%	1993		H 11632			ח ח ח
Roof Struct 4 - FLAT	FEA	- 2 2 2 2 2 2 2 2 2 2 2 2 2 2 2 2 2 2 2	DR DR D K FR RR BR FB HB L O			
Roof Cover: 4 - TAR+GRAVEL		Other Division of the				
View / Desir.	Frpi: Rating:	Upper		CN	0	
GENERAL INFORMATION	WSFlue: Rating:			Ē		
Grade: B GOOD (-)	CONDO INFORMATION				(3320)	
1965 Eff	Total Unite:	Totals RMs: BRs:	Baths: HB 10			14
Jurisdict Fact.	% Dum	LING	KDOWN			
Const Mod:	Name:		No Unit KMS BKS FL		72	5 SFL
	DEPRECIATION	Additions:				CNP
INTERIOR INFORMATION	Phys Cond: VG - Very Good		-		80	(360)
Prim Int Wall1 - DRYWALL	Functional:	% Baths:				
	Snaciat	% Plumbing:				
S	Override:		Totals			
4 - CARPET		800 P				SUB AREA DETAIL
Report File	CALC SUMMARY	COMPARABLE SALES		Code Description Area - SQ	Rate - AV Undepr	SUD % Descrip
Subfloor:	Size Adi: 0.92179769	Rate Parcel ID Typ	Date Sale Price	FLOOR	3,596 126.300 454,179	454,179 FFL 100 RTL 25 A 2
Bsmit Gar.	Const Adj., 1.16115379					<u>,</u>
	Adj \$1 SU: 120.301		and and a subscription of the second s			
	Grade Factor 1 21				and for the second second of the second of the second second second second second second second second second s	
	NBHD Inf. 1.00000000					
Heat Type: 6 - ELECTRIC	NBHD Mod:	WtAv\$/SQ: AvRate:	Ind.Val	Net Sketched Area: 7.804	Total: 981,23	<u>ð</u>
	LUC Factor 1.00			7276 Gross	7804 FinArea 7276	
% Heated: 100 % AC: 100	Adj Total: 1270237	JUNS. Hactor				Ľ
% Com Wal % Sprinkled	Depreciation: 266750	Final Total: 1003500	Val/Su SzAd 137.92	IMAGE		AssessPro Patriot Properties, Inc
OME	Model:	Serial #	Year	Color		
ű			П	27-		
	Size/Dim Qual Con Year U	LUC	Fact NB Fa Appr Value JCod JFac	JFact Juris. Valu		
	Ă Ă	88	9,200	9,200		
84 SIGN-ILU DY 128 84 SIGN-ILU DY 128	A AV 1995	97.32 T 60 340	1,100	1,100		
	2					ħ
More: N	Total Yard Items: 11,600	Total Special Featues:		Total: 11,600		

157 NEWMAN ST	27-439L-15	SQUIRE RD	27-439U-3	207 SQUIRE RD	27-439W-1
	LUC; 104	169 SQUIRE ROAD LLC	LUC: 337	LUXE FREEDOM PLAZA CORPORATIO	LUC: 340
SQUIRE ROAD STATION, INC		···· • • • • • • • • • • • • • • • • •		10 ABORN ST	•
174 SQUIRE RD REVERE, MA 02151		P O BOX 324 BOXFORD, MA 01921		SALEM, MA 01970	
REVERE, WA UZIOI		BOAPOID, INC. 01921			
174 SQUIRE RD	27-439L-16	QUINCY ST	27-439U-4	203 SQUIRE RD	27-439W-2
	LUC: 334		LUC: 332	NDP ASSOCIATES LTD PARTNERSHIP	LUC: 340
174 SQUIRE ROAD REALTY TRUST		169 SQUIRE ROAD LLC		203A SQUIRE RD	
ELKADI DINA TRUSTEE		P O BOX 324 BOXFORD, MA 01921		REVERE, MA 02151	
174 SQUIRE RD REVERE, MA 02151				·····	
250 CONANT ST	27-439L-17	QUINCY ST	27-439U-5	216 LANTERN RD	27-439W-3
	LUC: 101		LUC: 337	NORTHGATE APARTMENTS LLC	27-439W-3 LUC: 112
VEER REALTY TRUST		FIRST QUINCY STREET LLC		150 PRESIDENTIAL WAY	C
PATEL SHALIN TRUSTEE		40 APACHE WAY WILMINGTON, MA 01887		SUITE 220	
258 CONANT ST REVERE, MA 02151				WOBURN, MA 01801	
					L.
251 CONANT ST	27-439M-16	WARD ST	27-439U-6C	230 LANTERN RD	
HERNANDEZ FACUNDO		UNITED STATES POSTAL SERVICE		NORTHGATE APARTMENTS LLC	LUC: 112
251 CONANT ST		P O BOX 27497		150 PRESIDENTIAL WAY	2
Revere, MA 02151		GREENSBORO, NC 27498-1103		SUITE 220	C
				WOBURN, MA 01801	-
160 SQUIRE RD	27-439M-17	WARD ST	27-439U-6D	172 LANTERN RD	28-439J1-20 LUC: 104
	LUC: 325	NORTHGATE APARTMENTS LLC	LUC: 130	MAZAC JONATHAN G	LUC: 104
VEER REALTY TRUST				172 LANTERN RD	
PATEL SHALIN TRUSTEE		150 PRESIDENTIAL WAY		Revere, MA 02151	
96 SNOW RD		SUITE 220 WOBURN, MA 01801			c.
HAVERHILL, MA 01832		WOBURN, INC. OTOOT			
156 SQUIRE RD	27-439M-18	20 LECHMERE ST	27-439U-6E	220 SQUIRE RD	28-439J1-21A LUC: 332
L.P. REALTY TRUST ATTN: BRUCE	LUC: 325	LECHMERE ST LIMITED PARTNERS	LVC: 316 HI	220 SQUIRE ROAD, LLC	100. 352
PARZIALE PAULA A TRUSTEE		A MASS LTO PARTNERSHIP		220 SQUIRE RD	٦
56 RAINBOW AVE		203A SQUIRE RD		REVERE, MA 02151	
DRACUT, MA 01826		REVERE, MA 02161			
147 SQUIRE RD	27-439T-1B	211 LANTERN RD	27-439V-1A	230 SQUIRE RD	28-43931-24
······	LUC: 322	NORTHGATE APARTMENTS LLC	LUC: 112	VENDITTO MICHAEL	LUC: 340
AVANTI VENTURE, LLC				393 BEAN ROAD	4
203A SQUIRE RD		150 PRESIDENTIAL WAY		PLAINFIELD, NH 03781	2
REVERE, MA 02151		SUITE 220 WOBURN, MA 01601			
	A7 4967 64		27-439V-2	LANTERN RD	LUC: 340 28-439K-21 LUC: 132
149 SQUIRE RD	27-439T-3A LUC: 325	185 SQUIRE RD	LUC: 340		LUC: 132
DRUCAS MICHAEL		324 PRINCETON LLC		CAVICCHIO FRANK R	
205 HIGHLAND AVE		153 COURT RD		160 NEWMAN ST	
#3303		WINTHROP, MA 02152		REVERE, MA 02151	
SALEM, MA 01970					
169 SQUIRE RD	27-439U-1	195 SQUIRE RD	27-439V-3	194 SQUIRE RD	28-439K-22 LUC: 332
169 SQUIRE ROAD LLC	LUC: 326	195 SQUIRE ROAD LLC	LUC; 325	NOUR REALTY TRUST	
P O BOX 324		195 SQUIRE RD		EL KADI DINA TRUSTEE	
BOXFORD, MA 01921		REVERE, MA 02151		194 SQUIRE RD	
				REVERE, MA 02151	
163 SQUIRE RD	27-439U-2	237 LANTERN RD	27-439V-5B	160 NEWMAN ST	28-439K-23
169 SQUIRE ROAD LLC	LUC: 326	NORTHGATE APARTMENTS LLC	LUC: 112	CAVICCHIO MARJORIE R	LUC: 101
P O BOX 324		ALD ODERIDENTIAL MAY	THIS IS A TRUE &	ATTESTEDMAN ST	
BOXFORD, MA 01921		CC	OPY OF THE RECO	DRDS QE THE 02151	
		WOBURN, MA 01801	ASSESSOR'S OFF		
		•			
			<u>vanwe vii</u>	15.2U P	acket Pg. 80
		DAT			-

.....

-

-

5.a

157 NEWMAN ST	27-439L-15	SQUIRE RD	27-439U-3	207 SQUIRE RD	27-439W-1
	LUC: 104		LÜC: 337	LUXE FREEDOM PLAZA CORPORATION	LUC: 340
SQUIRE ROAD STATION, INC		169 SQUIRE ROAD LLC		10 ABORN ST	
174 SQUIRE RD REVERE, MA 02151		P O BOX 324 BOXFORD, MA 01921		SALEM, MA 01970	
NEVERICE, ANY OF ICE					
174 SQUIRE RD	27-439L-16	QUINCY ST	27-439U-4	203 SQUIRE RD	27-439W-2
	LUC: 334	169 SQUIRE ROAD LLC	LUC: 332	NDP ASSOCIATES LTD PARTNERSHIP	LUC: 340
174 SQUIRE ROAD REALTY TRUST ELKADI DINA TRUSTEE		P O BOX 324		203A SQUIRE RD	
174 SQUIRE RD		BOXFORD, MA 01921		REVERE, MA 02151	
REVERE, MA 02151					
258 CONANT ST	27-439L-17	QUINCY ST	27-439U-5	216 LANTERN RD	27-439W-3
	LUC: 101	FIRST QUINCY STREET LLC '	LUC: 337	NORTHGATE APARTMENTS LLC	LUC: 112
VEER REALTY TRUST		40 APACHE WAY		150 PRESIDENTIAL WAY	
PATEL SHALIN TRUSTEE 258 CONANT ST		WILMINGTON, MA 01687		SUITE 220	
REVERE, MA 02151				WOBURN, MA 01801	
251 CONANT ST	27-439M-16	WARD ST	27-439U-6C	230 LANTERN RD	27-439W-4
	LUC: 104		LUC: 900	NORTHGATE APARTMENTS LLC	
HERNANDEZ FACUNDO		UNITED STATES POSTAL SERVICE		150 PRESIDENTIAL WAY	
251 CONANT ST Revere, MA 02151		P O BOX 27497 GREENSBORO, NC 27498-1103		SUITE 220	
ABV010, NOT 02101				WOBURN, MA 01801	
	27-439M-17	WARD ST	27-439U-6D	172 LANTERN RD	28-439J1-20 LUC: 104
160 SQUIRE RD	LUC: 325		LUC: 130	MAZAC JONATHAN G	LUC: 104
VEER REALTY TRUST				172 LANTERN RD	
PATEL SHALIN TRUSTEE		150 PRESIDENTIAL WAY		Revere, MA 02151	
96 SNOW RD HAVERHILL, MA 01832		SUITE 220 WOBURN, MA 01801			
nyyertinee, nyy otool					28-439J1-21A
156 SQUIRE RD	27-439M-18 LUC: 325	20 LECHMERE ST	27-439U-6E LUC: 316	220 SQUIRE RD	28-439J1-21A LUC: 332
L.P. REALTY TRUST ATTN: BRUCE	200. 020	LECHMERE ST LIMITED PARTNERS	SHI	220 SQUIRE ROAD, LLC	
PARZIALE PAULA A TRUSTEE		A MASS LTD PARTNERSHIP		220 SQUIRE RD	
56 RAINBOW AVE		203A SQUIRE RD		REVERE, MA 02151	
DRACUT, MA 01826		REVERE, MA 02151			
147 SQUIRE RD	27-439T-1B	211 LANTERN RD	27-439V-1A	230 SQUIRE RD	28-439J1-24 LUC: 340
AVANTI VENTURE, LLC	LUC: 322	NORTHGATE APARTMENTS LLC	LUC: 112	VENDITTO MICHAEL	
203A SQUIRE RD		150 PRESIDENTIAL WAY		393 BEAN ROAD	
REVERE, MA 02151		SUITE 220		PLAINFIELD, NH 03781	
		WOBURN, MA 01801			
149 SQUIRE RD	27-439T-3A	185 SQUIRE RD	27-439V-2	LANTERN RD	LUC: 340 28-439K-21 LUC: 132
DRUCAS MICHAEL	LUC: 325	324 PRINCETON LLC	LUC: 340	CAVICCHIO FRANK R	(b L
205 HIGHLAND AVE		153 COURT RD		160 NEWMAN ST	
#3303		WINTHROP, MA 02152		REVERE, MA 02151	
SALEM, MA 01970					
169 SQUIRE RD	27-439U-1	195 SQUIRE RD	27-439V-3	194 SQUIRE RD	28-439K-22
169 SQUIRE ROAD LLC	LUC: 328	195 SQUIRE ROAD LLC	LUC: 325	NOUR REALTY TRUST	LUC: 332
P O BOX 324		195 SQUIRE RD		EL KADI DINA TRUSTEE	
BOXFORD, MA 01921		REVERE, MA 02151		194 SQUIRE RD	
				REVERE, MA 02151	
163 SQUIRE RD	27-439U-2	237 LANTERN RD	27-439V-6B	160 NEWMAN ST	28-439K-23
	LUC: 326	NORTHGATE APARTMENTS LLC	LUC: 112	CAVICCHIO MARJORIE R	LUC: 101
169 SQUIRE ROAD LLC P O BOX 324		450 DDECIDENTIAL WAY	THIS IS A TRUE &	ATTESTEDMAN ST	
BOXFORD, MA 01921		SUITE 220	OPY OF THE REC ASSESSOR'S OFF		
		WOBURN, MA 01801	CITY OF RE		
			Sujar Sh	raffer	
		DA	TE:	25.24 Pa	cket Pg. 81

Attachment: PH.C2404.185SquireRoad (24-082 : Special Permit, C-24-04, 185 Squire Road)

5.a

That the City Council order to a public hearing the following proposed amendment to the Revised Ordinances of the City of Revere:

AN ORDINANCE PROVIDING FOR INTERPRETATION SERVICES FOR PUBLIC MEETINGS AND PUBLIC DOCUMENTS

Be it ordained by the City of Revere as follows:

Section 1. Section 2.03.050 of the Revised Ordinances of the City of Revere is hereby amended by inserting the following new sub-section:

- F. Interpretation Services for Public Meetings
 - i. The purpose of this section is to ensure inclusivity and accessibility by providing language interpretation services for meetings of public bodies. Said interpretation must meet the following requirements:
 - a. Public meetings shall be interpreted from English to at least one language other than English.
 - b. The language other than English shall be determined by the data from the latest Federal Census and serve the next most spoken language other than English in the city first.
 - c. The interpretation shall be triggered if at least 10% of the city's population speaks the said language.
 - ii. All city departments shall provide interpreted documents such as a public notifications or pamphlets in at least one language other than English.
 - a. All public notifications shall be interpreted from English to at least one language other than English.
 - b. The language other than English shall be determined by the data from the latest Federal Census and serve the next most spoken language other than English in the city first.
 - c. The interpretation shall be triggered if at least 10% of the city's population speaks the said language.
 - iii. The City shall arrange for professional interpretation services to be available at all public meetings. Translation services shall include, not limited to, simultaneous interpretation during the meeting.
 - iv. The City shall develop and implement a plan outlining procedures for interpretation services. The plan shall be made publicly available on the City's official website.
 - v. The City shall engage qualified and certified interpreters for said language interpretation services. Interpreters should possess linguistic and cultural proficiency and familiarity with local government terminology.
 - vi. The City shall provide notice to the public about the availability of interpretation services at public meetings through various channels, including the official website, public announcements, and printed materials. Notice shall include information on how to request specific language assistance.

- Funding for interpretation services shall be allocated in the City's annual budget, and necessary vii. resources shall be provided to ensure the effective implementation of this ordinance.
- viii. This ordinance shall take effect on July 1, 2024.

7.a

Attachment: Awning250Broadway (24-083 : Awning Permit - 250 Broadway)

Notice is hereby given that in accordance with the provisions of Title 12, Chapter 12.04, Section 12.04.050 of Revised Ordinances of the City of Revere, that the Revere City Council will conduct a public hearing on Monday evening, February 26, 2024 at 6:00PM in the City Councillor Joseph A. DelGrosso City Council Chamber, Revere City Hall, 281 Broadway, Revere, MA 02151 on the application of Kevin Roseberg, Expose Signs & Graphics, 3 Landing Lane, Hopedale, MA 01747 requesting permission to install awning at 250 Broadway, Revere, MA 02151.

A copy of the aforementioned application is on file and available for public inspection in the Office of the City Clerk, Revere City Hall, Revere, Massachusetts 02151, Monday through Thursday 8:00AM-5:00PM and Friday 8:00AM-12:00PM.

Attest:

Ashley E. Melnik City Clerk



ŝ

[1]

Cill

City of Revere Office of the City Clerk 281 Broadway Revere, MA 02151

RE: Application for Awning 250 Broadway

Good Morning

Attached please find an application, along with the artwork, and a check for the fees associated with our request for review by the Revere City Council of our request to fabricate and install an overhead blade style canopy above the front entrance door of 250 Broadway.

Should you have any questions, or require additional information, please do not hesitate to reach out at your earliest convenience.

Respectfully

Kevin Rosenberg Office Manager Expose Signs & Graphics Inc. accounting@exposesigns.net

ALL DU LA CALLAR	Commonwealth of Massachusetts City of Revere Office of the City Clerk Application for Overhanging Sign or Awning Permit	For Office Use Only No: Amount Paid:\$25.00 Date:
BUSINESS NAME: 13 /-	RAADWAY 250	
ADDRESS OF SIGN LOCATION:	250 BRONDWAY STRUET	REVERE
OWNER'S NAME:	WAY TOWER LP	
OWNER'S ADDRESS:	BRUADWAY REVERE MA	02151
CONTRACTOR: <u>E & POSE</u>	SIGNST GRAPHICS MC PHONE	NO.: 508-381-0941
SIGN SPECIFICATIONS		
1. Describe Material:	48"HX 126 WX 16.5"D W/ 1"X1	"ALUMINUM FRAME
	BLADE STYLE SUNBRUZLA FABRIC AL	UNING
2. Length of Projection:	16.5" FROM WALL	
3. Height Above Sidewalk	10.33' ABOUE SIDEWALK	
INSURANCE BOND ON FILE:	VES NO WUSDOM SURUM B	unp # 66913570
PLAN ON FILE:	YES NO APP # B23 - CO12	379
	FOR OFFICE USE ONLY	
Signature of City Council Presid	ent: Date o	of Approval:
Signature of City Clerk:	Permit (SEAL)	t Issued:

7.a

<u>12.04.250 - Overhanging structures—Permit.</u>

No person shall place or maintain any awning, marquee, shade or frame for the same, or any sign or signboard so as to project into or overhang any street or sidewalk without written permission from the city council, which may be revoked at any time, nor unless the same is so located and constructed as not to interfere with travelers, and so that the lowest part of such fixed awning, marquee, shade or frame shall in no case be less than nine feet above the sidewalk, and the lowest part of any fixed sign or signboard not less than nine feet above the sidewalk.

(Prior revision § 17-11(a))

12.04.260 - Overhanging structures—Bond.*

No permit, required by Section <u>12.04.250</u>, shall be granted or issued unless and until the applicant has filed a bond or public liability insurance policy in the sum of not less than ten thousand dollars, conditioned to hold the city harmless from all damages occasioned by the existence of any such signs, awnings, marquees or signboards.

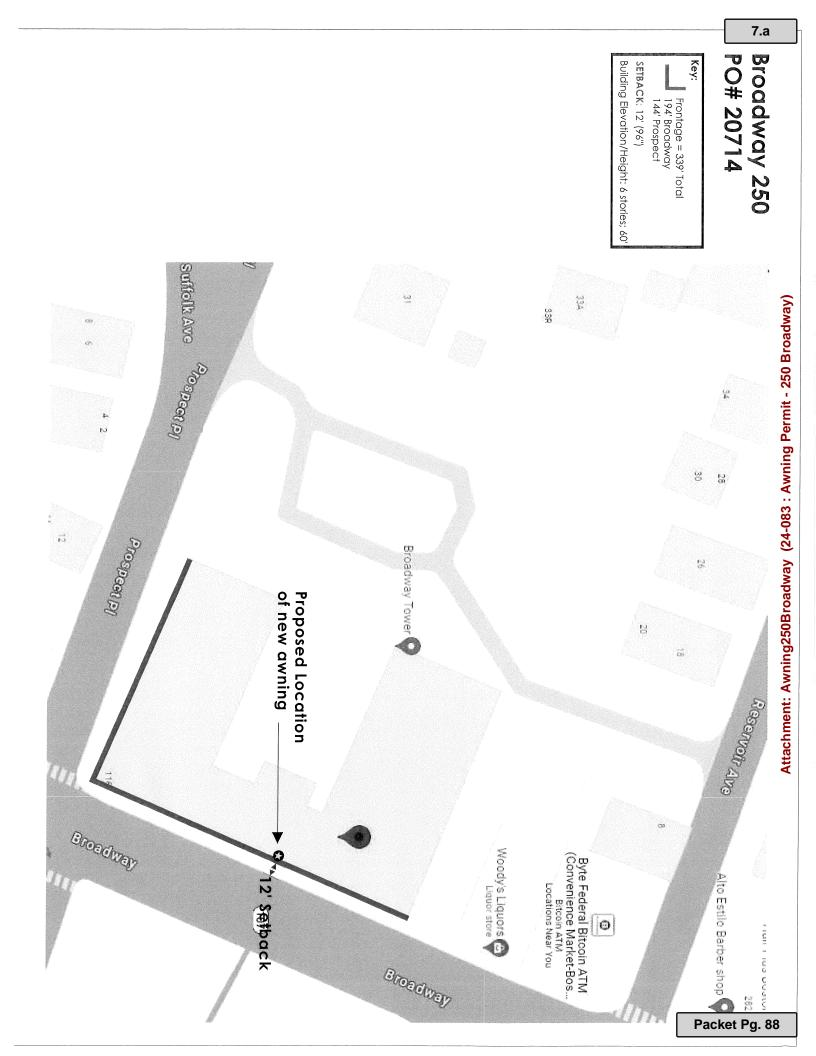
(Ord. 81-293(b) § 10; prior revision § 17-12)

* For the law of the Commonwealth relative to permits for overhanging signs and permits, see G.L. Ch. 85, §§ 8 and 9.

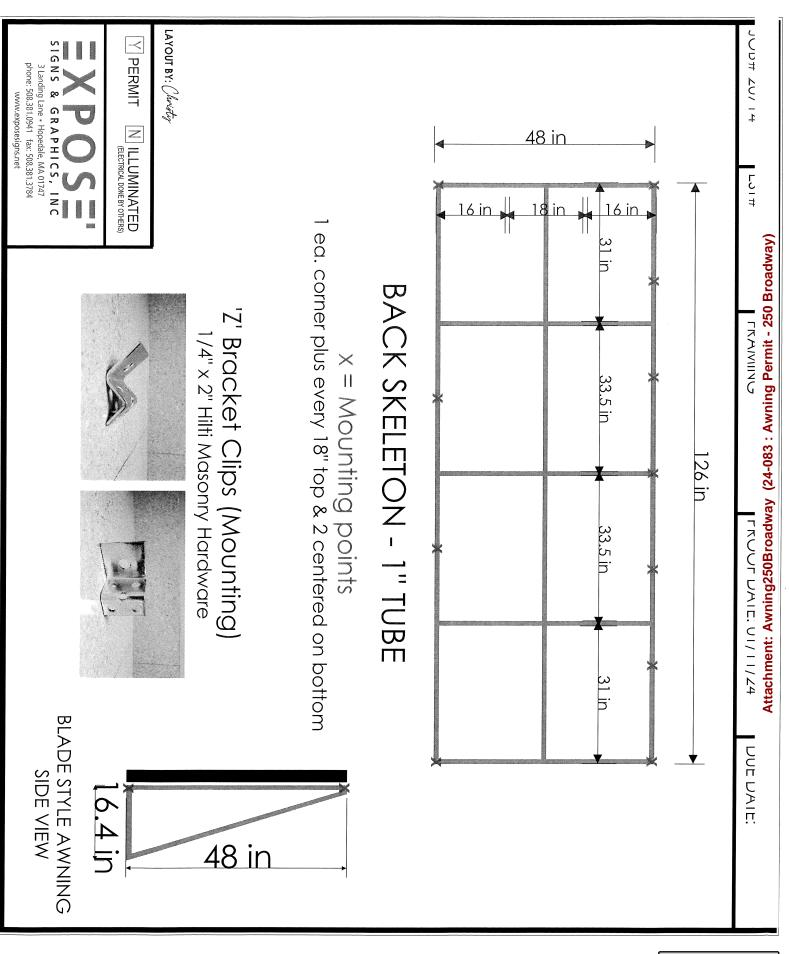
12.04.270 - Awning specifications.

Movable awnings of combustible materials supported throughout on metal frames, may extend over the sidewalk portion of a public street to within one foot of curbs or sidewalks that are ten feet and under in width. In sidewalks over ten feet in width, the awning may project eighty percent of the width of the sidewalk; provided, that every such awning shall be not less than seven feet six inches above the sidewalk, immediately below. Any fringe attached to such awning shall not be less than seven feet from the sidewalk level immediately below.

(Prior revision § 17-11(b))



SIGNS & GRAPHICS, INC 3 Landing Lane + Hopedale, MA 01747 phone: 508.381.0941 fax: 508.381.3784 www.exposesigns.net	Y PERMIT N ILLUMINATED	To fill holes after removing existing lettering: Colored Silicone Caulking with concrete dust	Setback: 12' Bldg. to Street (Outside sidewalk)		We will not be held responsible once approved. Signs will be n	■
Install: 250 Broadway Street Revere, MA 02151	WinnResidential - Broadway 250 Attn: Michelle Tomassetti mtomassetti@winnco.com		Existing (Not to scale):	48 in BROADWA	We will not be held responsible for errors in sizing, color, logos, spelling or any missing information or instruction once approved. Signs will be made as shown. * * * PLEASE review these layouts carefully before signing.	(24-083 : Awning Permit - 250 Broadway)
color graphics; mounting hardware Install Note: Remove existing and replace with new. Mounted above front entrance stairs	DESCRIPTION: (1) 48"H x 126"W x 16.5"D with 1" x 1" aluminum frame blade style awning, black Sunbrella fabric with logo		Proposed (Not to scale):	BLADE STYLE AWNING	ר איטער שאוב. עדן דטן בא גט ling or any missing information or instruct w these layouts carefully before signin	wning250Broadway
APPROVAL SIGNATURE & DATE REQUIRED FOR PRODUCTION SIGNATURE	PLEASE RETURN APPROVAL(S) FOR THIS ORDER TO: "LAYOUT @ EXPOSESIGNS.NET"	Specified Colors:		S	formation or instructions pertaining to your order formation signing. * * *	•



ety aid	کیده مدمده مدمده منهریه مدهده منهمه مدهده (معامله معامله معامله معامله معامله معامله معامله معامله معامله معام ht. Awning250Broadway (74-083 · Awning Permit - 250 Broadway)	
ass ion ety aid ade t of otal be	Attachment: Awning250B	

7.a

Effective Date: <u>January 10th, 2024</u>

Western Surety Company

WESTERN SURETY COMPANY • ONE OF AMERICA'S OLDEST BONDING

LICENSE AND PERMIT BOND

KNOW ALL PERSONS BY THESE PRESENTS:

Bond No. <u>66913570</u>

That we Expose' Signs & Graphics, Inc

of <u>Hopedale</u>, State of <u>Massachusetts</u>, as Principal, and WESTERN SURETY COMPANY, a corporation duly licensed to do surety business in the State of

Massachusetts

City of Revere _____, State of <u>Massachusetts</u>, as Obligee, in the penal

_____, as Surety, are held and firmly bound unto

sum of <u>Ten Thousand and 00/100</u> DOLLARS (\$10,000.00), lawful money of the United States, to be paid to the Obligee, for which payment well and truly to be made, we bind ourselves and our legal representatives, firmly by these presents.

THE CONDITION OF THE ABOVE OBLIGATION IS SUCH, That whereas, the Principal has been

licensed Sign Installer

_____ by the Obligee.

This bond may be terminated at any time by the Surety upon sending notice in writing, by First Class U.S. Mail, to the Obligee and to the Principal at the address last known to the Surety, and at the expiration of thirty five (35) days from the mailing of said notice, this bond shall ipso facto terminate and the Surety shall thereupon be relieved from any liability for any acts or omissions of the Principal subsequent to said date. Regardless of the number of years this bond shall continue in force, the number of claims made against this bond, and the number of premiums which shall be payable or paid, the Surety's total limit of liability shall not be cumulative from year to year or period to period, and in no event shall the Surety's total liability for all claims exceed the amount set forth above. Any revision of the bond amount shall not be cumulative.

Dated this	<u>10th</u> d	ay ofJa	anuary, _	2024	
				Expose' Signs & Graphics, Inc	rincipal
				P	rincipal
				WESTERN SURETY COMP By	PANY
Form 532-8-2023				Larry Kasten, Vice P	resident

SCCCC western surety company • one of America's, oldest bonding companies

STATE OF SOUTH DAKOTA SS			GMENT OF SURE orate Officer)	ETY
On this <u>10th</u> day of personally appeared Lar officer of WESTERN SURETY COMPANY	ry Kasten	, who ack:	nowledged himself	to be the aforesaid
the foregoing instrument for the purposes officer.	therein contained, by	v signing the name		
IN WITNESS WHEREOF, I have here S. GREEN	eunto set my nana anc		France	\sim
SEAL NOTARY PUBLIC SEAL SOUTH DAKOTA		Nota	ry Public — South D	akota
My Commission Expires: Februa STATE OF MAISSACHUSETTS COUNTY OF WONCESTO	<u>)</u>		MENT OF PRINC ual or Partners)	IPAL
On this 12 day of JC	invary	, 202	Y, before me pe	ersonally appeared
known to me to be the individual X desc that he executed the same.		uted the foregoing ir	nstrument and ack	nowledged to me
My commission expires	3	Alley	Notary Public	en :
Ashley C. Benjamin NOTARY PUBLIC Commonwealth of Massachusetts My Commission Expires July 13, 2029			MENT OF PRINC	NPAL
COUNTY OF	- 5			
On this day of who acknowledged himself/herself to be th	10		, before me pe	ersonally appeared
of	ecuted the foregoing in			
My commission expires				
			Notary Public	
Western Surety Company License or Permit No. LICENSE AND PERMIT BOND As	of	Filed,,,,,,,,,,,,,	Approved this	



City of Revere Chief Financial Officer/City Auditor 281 Broadway

Revere, MA 02151 Tel: (781) 286-8131

Richard Viscay Chief Financial Officer/City Auditor

February 7, 2024

The Honorable Revere City Council c/o Clerk's Office Revere City Hall Revere, Massachusetts 02151

Re: Oak Island / MBTA Railroad Crossing Construction Project CWSRF No. 18903

Dear Council Members:

I am writing to request a public hearing for an emergency Loan Order for borrowing under the Massachusetts Department of Environmental Protection's (MassDEP's) Clean Water State Revolving Fund ("CWSRF"). The CWSRF was established to provide a low-cost funding mechanism to assist municipalities in complying with federal and state water quality requirements. The City is seeking to borrow funding for the following project:

CWSRF Construction Project No. 18903 - \$3,000,000 for the Oak Island / MBTA Railroad Crossing Construction Project

In order to take advantage of this emergency funding, the City must complete two steps: first – approve a Resolution expressly authorizing the Mayor to file all applications and execute documents necessary for the loans; and second – approve Loan Orders for the balance of each project. I have attached copies of the required Resolutions and Loan Orders. The work proposed with this fund, as well as similar work necessary in future years, will be required commitments of the City's Consent Decree with the U.S. Dept. of Justice, to remedy historic violations of the Federal Clean Water Act, as well as continuous improvements to the City's drinking water system.

Specifically, the project proposed is located in the existing roadway on Bridge Street/Oak Island Road across the MBTA tracks. The work will include the removal and replacement of the existing 6-inch cast iron water main and the 8-inch clay sewer line located directly below this MBTA crossing. The new co-located water and sewer mains (carrier pipes) will be 8-inch ductile iron pipe installed within new steel casing pipes. This arrangement of utility service carrier pipes within steel casing pipes will provide for the continued delivery of reliable water and sewer utility service to the Oak Island neighborhood via Bridge Street/Oak Island Road crossing beneath the MBTA railroad tracks.

I ask that the City Council approve the Resolutions and move this Loan Order to a public hearing at its earliest opportunity. In advance of the public hearing, I will arrange for the City's staff and our consultants, CDM Smith, to provide the City Council with an update on the status of the previous and ongoing work completed within our sewer, drinking water, and stormwater systems to meet the demands of the EPA, the U.S. Justice Dept. and the Consent Decree, and to provide safe drinking water to the City. This background should assist the Council as it deliberates on this most recent funding request.

Very truly yours,

Richard Viscay Director of Finance, Auditor, Budget Director

C: Patrick M. Keefe Jr., Mayor Paul Capizzi, City Solicitor Frank Stringi, Department of Planning and Development Don Ciaramella, Chief of Infrastructure Nicholas Rystrom, City Engineer Robert Button, CDM Smith

Oak Island / MBTA Railroad Crossing Construction Project - CW 18903

ORDERED: That \$3,000,000 is appropriated to pay costs of the Oak Island / MBTA Railroad Crossing Construction Project (CW 18903), including the removal and replacement of the existing water main and sewer line located directly below this MBTA crossing, including the payment of all costs incidental and related thereto and any other related costs or expenses thereof as defined in G.L. c.29C, Section 1; that to meet this appropriation the Treasurer, with the approval of the Mayor, is authorized to borrow said amount under and pursuant to G.L. c.44, Section 7(1) or Section 8(14) and/or G.L. c.29C, or pursuant to any other enabling authority, and to issue bonds or notes of the City therefor; that the Treasurer with the approval of the Mayor is authorized to borrow all or a portion of such amount from the Massachusetts Clean Water Trust (the Trust") established under G.L. c. 29C and in connection therewith to enter into a financing agreement and/or security agreement with the Trust and otherwise to contract with the Trust and the Department of Environmental Protection ("DEP") with respect to such loan and for any federal or state aid that may be available for the project or for the financing thereof; and that the Mayor is authorized to carry out the project.

FURTHER ORDERED: That the Treasurer is authorized to file an application with the appropriate officials of The Commonwealth of Massachusetts (the "Commonwealth") to qualify under G.L. c. 44A of any and all bonds of the City authorized to be borrowed pursuant to this loan order, and to provide such information and execute such documents as such officials of the Commonwealth may require in connection therewith.

AUTHORITY TO FILE

Whereas, the City of Revere, Massachusetts (the "Applicant"), after thorough investigation, has determined that the work activity consisting of: <u>construction of Oak Island / MBTA Railroad</u> <u>Crossing water and sewer replacement</u> (Project No. CWSRF 18903) is both in the public interest and necessary to protect the public health, and that to undertake this activity, it is necessary to apply for assistance; and

Whereas, the Massachusetts Department of Environmental Protection (the "MassDEP") and the Massachusetts Clean Water Trust (the "Trust") of the Commonwealth of Massachusetts, pursuant to Chapter 21 and Chapter 29C of the General Laws of the Commonwealth ("Chapter 21" and "Chapter 29C") are authorized to make loans to municipalities for the purpose of funding planning and construction activities relative to Water Pollution Abatement Projects and/or drinking water project; and

Whereas, the Applicant has examined the provisions of the Act, Chapter 21 and Chapter 29C, and believes it to be in the public interest to file a loan application.

NOW, THEREFORE, BE IT RESOLVED by the <u>Revere City Council</u> as follows:

 1.
 That
 the Treasurer
 is hereby authorized on behalf

 (Title of Official)

of the Applicant to file applications and execute agreements for grant and/or loan assistance as well as furnishing such information, data and documents pertaining to the applicant for a grant(s) and/or loan(s) as may be required; and otherwise to act as the authorized representative of the Applicant in connection with this application;

- 2. That the purpose of said loan(s), if awarded, shall be to fund construction activities.
- 3. That if said award is made the Applicant agrees to pay those costs which constitute the required Applicant's share of the project cost.

PUBLIC HEARING

Notice is hereby given, that the Revere City Council will conduct a public hearing on Monday evening, February 26, 2024 at 6:00 PM in the City Councillor Joseph A. DelGrosso City Council Chambers, Revere City Hall, 281 Broadway, Revere, MA 02151 on a petition submitted by National Grid and Verizon to install a jointly owned pole Washburn Avenue in accordance with Plan #29154577.

A copy of the aforementioned proposed plan and petition is on file and available for public inspection in the Office of the City Clerk, Revere City Hall, Revere, Massachusetts, Monday through Thursday from 8:00 A.M. to 5:00 P.M.

Attest:

Ashley E. Melnik City Clerk

9.a

nationalgrid

January 12, 2024

City of Revere

To Whom It May Concern:

Enclosed please find a petition of NATIONAL GRID and VERIZON, covering joint NATIONAL GRID-VERIZON pole location(s)

If you have any questions regarding this permit please contact:

Please notify National Grid's Vincent LoGuidice of the hearing date / time at 978-725-1392 or Vincent.LoGuidice@NationalGrid.com.

If this petition meets with your approval, please return an executed copy to each of the above named Companies.

National Grid Contact: Vincent LoGuidice; 1101 Turnpike Street; North Andover, MA 01845

Very truly yours,

Bob Coulter Name: Distribution Design Supervisor Supervisor, Distribution Design

Enclosures

Attachment: NationalGridVerizonWashburn02262024 (24-084 : National Grid / Verizon - Washburn Avenue)

PETITION FOR JOINT OR IDENTICAL POLE LOCATIONS

North Andover, Massachusetts

To the City Council Of Revere, Massachusetts

Massachusetts Electric Company d/b/a National Grid and Verizon New England, Inc requests permission to locate poles, wires, and fixtures, including the necessary sustaining and protecting fixtures, along and across the following public way:

Washburn Ave - National Grid to install 1 JO Pole on Washburn Ave beginning at a point approximately 80 feet north of the centerline of the intersection of Washburn Ave and Winthrop St. Install 1 JO Pole 1583 on the east side of Washburn Ave, ~45 feet north of P3623.

Location approximately as shown on plan attached.

Wherefore it prays that after due notice and hearing as provided by law, it be granted a location for and permission to erect and maintain poles and wires, together with such sustaining and protecting fixtures as it may find necessary, said poles to be erected substantially in accordance with the plan filed herewith marked – Washburn Ave - Revere – Massachusetts.

No.# 29154577 January 12, 2024

Also for permission to lay and maintain underground laterals, cables, and wires in the above or intersecting public ways for the purpose of making connections with such poles and buildings as each of said petitioners may desire for distributing purposes.

Your petitioner agrees to reserve space for one cross-arm at a suitable point on each of said poles for the fire, police, telephone, and telegraph signal wires belonging to the municipality and used by it exclusively for municipal purposes.

> Massachusetts Electric Company d/b/a NATIONAL GRID Bob Conter

BY

Engineering Department

VERIZON NEW ENGLAND, INC. BY _____

Manager / Right of Way

ORDER FOR JOINT OR IDENTICAL POLE LOCATIONS

To the City Council - Revere, Massachusetts

Notice having been given and public hearing held, as provided by law, IT IS HEREBY ORDERED:

that Massachusetts Electric Company d/b/a National Grid and VERIZON NEW ENGLAND INC. (formerly known as NEW ENGLAND TELEPHONE AND TELEGRAPH COMPANY) be and they are hereby granted joint or identical locations for and permission to erect and maintain poles and wires to be placed thereon, together with such sustaining and protecting fixtures as said Companies may deem necessary, in the public way or ways hereinafter referred to, as requested in petition of said Companies dated the 12th day of January, 2024.

All construction under this order shall be in accordance with the following conditions: Poles shall be of sound timber, and reasonable straight, and shall be set substantially at the points indicated upon the plan marked Washburn Ave - Revere Massachusetts.

January 12, 2024. Filed with this order. WR # 29154577.

There may be attached to said poles by Massachusetts Electric Company d/b/a National Grid and Verizon New England Inc. such wires, cables, and fixtures as needed in their business and all of said wires and cables shall be placed at a height of not less than twenty (20) feet from the ground.

The following are the public ways or part of ways along which the poles above referred to may be erected, and the number of poles which may be erected thereon under this order:

Washburn Ave - National Grid to install 1 JO Pole on Washburn Ave beginning at a point approximately 80 feet north of the centerline of the intersection of Washburn Ave and Winthrop St. Install 1 JO Pole 1583 on the east side of Washburn Ave, ~45 feet north of P3623.

Also for permission to lay and maintain underground laterals, cables, and wires in the above or intersecting public ways for the purpose of making connections with such poles and buildings as each of said petitioners may desire for distributing purposes.

I hereby certify that the foregoing order was adopted at a meeting of the of the City/Town of , Massachusetts held on the day of 20.

Massachusetts

City/Town Clerk. 20

Received and entered in the records of location orders of the City/Town of Book Page

City/Town Clerk

I hereby certify that on 20, at o'clock, M at a public hearing was held on the petition of Massachusetts Electric Company d/b/a National Grid and VERIZON NEW ENGLAND, INC.

for permission to erect the poles, wires, and fixtures described in the order herewith recorded, and that we mailed at least seven days before said hearing a written notice of the time and place of said hearing to each of the owners of real estate (as determined by the last preceding assessment for taxation) along the ways or parts of ways upon which the Company is permitted to erect poles, wires, and fixtures under said order. And that thereupon said order was duly adopted.

City/Town Clerk.

•••••••••	
• • • • • • • • • • • • • • • • • • • •	
	• • • • • • • • • • • • • • • • • • • •
ail of Town on City	Magaaahuaatta

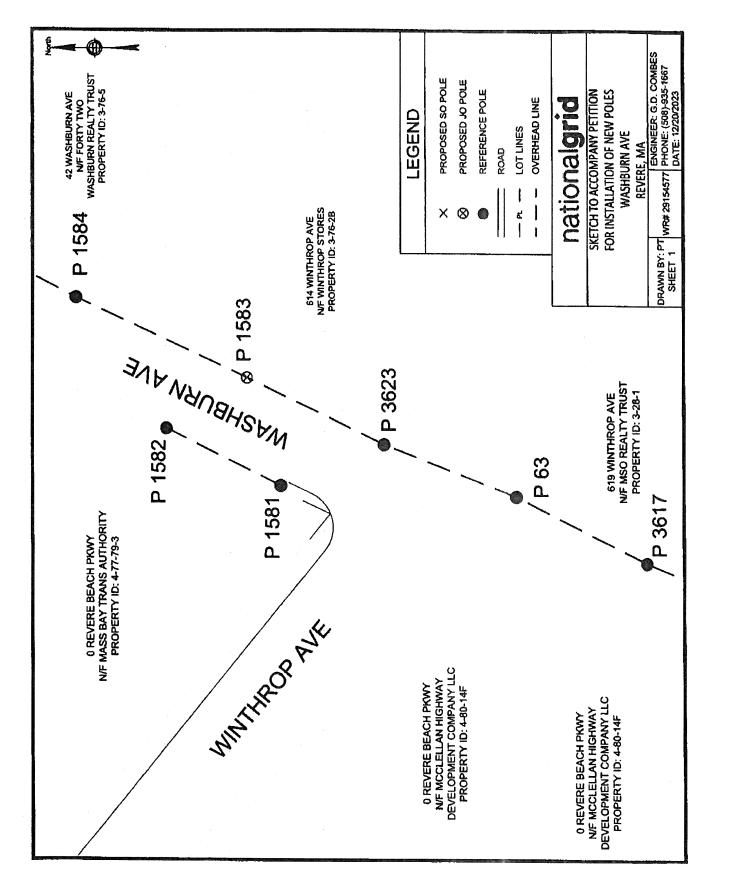
Board or Council of Town or City, Massachusetts

CERTIFICATE

I hereby certify that the foregoing is a true copy of the location order and certificate of hearing with notice adopted by the of the City of Massachusetts, on the day of 20, and recorded with the records of location orders of the said City, Book , Page . This certified copy is made under the provisions of Chapter 166 of General Laws and any additions thereto or amendments thereof.

Attest:

City/Town Clerk



No. Address	Owner's Info	Property ID
	N/F Winthrop Stores	
	P.O. Box 193	
1 614 Winthrop Avenue	Revere, MA 02151	3-76-2B
	N/F Forty Two Washburn Realty Trust	
	P.O. Box 193	
2 42 Washburn Avenue	Revere, MA 02151	3-76-5
	Mass Bay Trans Authority	
	10 Park Place	
3 0 Revere Beach Parkway	Boston, MA 02116	4-77-79-3
	N/F McClellan Highway	
	1 Congress St	
	Boston, MA 02114	
4 619 Winthrop Avenue	Development Company LLC	3-28-1
	N/F McClellan Highway	
	1 Congress St	
	Boston, MA 02114	
5 0 Revere Beach Parkway	Development Company LLC	4-80-14F

PUBLIC HEARING

Notice is hereby given, that the Revere City Council will conduct a public hearing on Monday evening, February 26, 2024 at 6:00 PM in the City Councillor Joseph A. DelGrosso City Council Chambers, Revere City Hall, 281 Broadway, Revere, MA 02151 on a petition submitted by National Grid to install three poles on Washburn Avenue for future MBTA station supply primary risers in accordance with Plan #29154577.

A copy of the aforementioned proposed plan and petition is on file and available for public inspection in the Office of the City Clerk, Revere City Hall, Revere, Massachusetts, Monday through Thursday from 8:00 A.M. to 5:00 P.M.

Attest:

Ashley E. Melnik City Clerk

nationalgrid

January 12, 2024

City of Revere

To Whom It May Concern:

Enclosed please find a petition of NATIONAL GRID, covering NATIONAL GRID pole location(s)

If you have any questions regarding this permit please contact:

Please notify National Grid's Vincent LoGuidice of the hearing date / time at 978-725-1392 or Vincent.LoGuidice@NationalGrid.com

If this petition meets with your approval, please return an executed copy to:

National Grid Contact: Vincent LoGuidice; 1101 Turnpike Street; North Andover, MA 01845

Very truly yours,

Name: Distribution Design Supervisor Supervisor, Distribution Design

Enclosures

Attachment: NationalGridWashburnMBTARisers02262024(24-085:National Grid - Washburn Avenue, MBTA Risers)

Questions contact - Dan Combes 508-935-1667

PETITION FOR POLE AND WIRE LOCATIONS

North Andover, Massachusetts

To the City Council Of Revere, Massachusetts

Massachusetts Electric Company d/b/a National Grid requests permission to locate poles, wires, and fixtures, including the necessary sustaining and protecting fixtures, along and across the following public way:

Washburn Ave - National Grid to install 3 SO Poles on Washburn Ave beginning at a point approximately 80 ft north of the centerline of the intersection of Washburn Ave and Winthrop St. Install 3 SO Poles: P1582 and P1581 on the west side of Washburn Ave (for future MBTA station supply primary risers) P3617, approximately 105' south of the centerline of Washburn Ave/Winthrop St intersection (for future National Grid primary riser).

Location approximately as shown on plan attached.

Wherefore it prays that after due notice and hearing as provided by law, it be granted a location for and permission to erect and maintain poles and wires, together with such sustaining and protecting fixtures as it may find necessary, said poles to be erected substantially in accordance with the plan filed herewith marked – Washburn Ave - Revere - Massachusetts.

Plan # 29154577 January 12, 2024

Also for permission to lay and maintain underground laterals, cables, and wires in the above or intersecting public ways for the purpose of making connections with such poles and buildings as each of said petitioners may desire for distributing purposes.

Your petitioner agrees to reserve space for one cross-arm at a suitable point on each of said poles for the fire, police, telephone, and telegraph signal wires belonging to the municipality and used by it exclusively for municipal purposes.

> Massachusetts Electric Company d/b/a NATIONAL GRID Bol Conter

ΒY

Engineering Department

ORDER FOR POLE AND WIRE LOCATIONS

In the City of Revere, Massachusetts

Notice having been given and public hearing held, as provided by law, IT IS HEREBY ORDERED:

that Massachusetts Electric Company d/b/a National Grid and be and it is hereby granted a location for and permission to erect and maintain poles and wires to be placed thereon, together with such sustaining and protecting fixtures as said Company may deem necessary, in the public way or ways hereinafter referred to, as requested in petition of said Company dated the 12th day of January, 2024.

All construction under this order shall be in accordance with the following conditions:

Poles shall be of sound timber, and reasonable straight, and shall be set substantially at the points indicated upon the plan marked Washburn Ave - Revere - Massachusetts No. 29154577 Dated; January 12, 2024. Filed with this order.

There may be attached to said poles such wires, cables, and fixtures as needed in their business and all of said wires and cables shall be placed at a height of not less than twenty (20) feet from the ground.

The following are the public ways or part of ways along which the poles above referred to may be erected, and the number of poles which may be erected thereon under this order:

Washburn Ave - National Grid to install 3 SO Poles on Washburn Ave beginning at a point approximately 80 ft north of the centerline of the intersection of Washburn Ave and Winthrop St. Install 3 SO Poles: P1582 and P1581 on the west side of Washburn Ave (for future MBTA station supply primary risers) P3617, approximately 105' south of the centerline of Washburn Ave/Winthrop St intersection (for future National Grid primary riser).

I hereby certify that the foregoing order was adopted at a meeting of the City Council of the City/Town of , Massachusetts held on the day of 20.

Massachusetts

City/Town Clerk. 20

Received and entered in the records of location orders of the City/Town of Book Page

Attest:

City/Town Clerk

Massachusetts Electric Company d/b/a National Grid

I hereby certify that on

at

for permission to erect the poles, wires, and fixtures described in the order herewith recorded, and that we mailed at least seven days before said hearing a written notice of the time and place of said hearing to each of the owners of real estate (as determined by the last preceding assessment for taxation) along the ways or parts of ways upon which the Company is permitted to erect poles, wires, and fixtures under said order. And that thereupon said order was duly adopted.

City/Town Clerk.

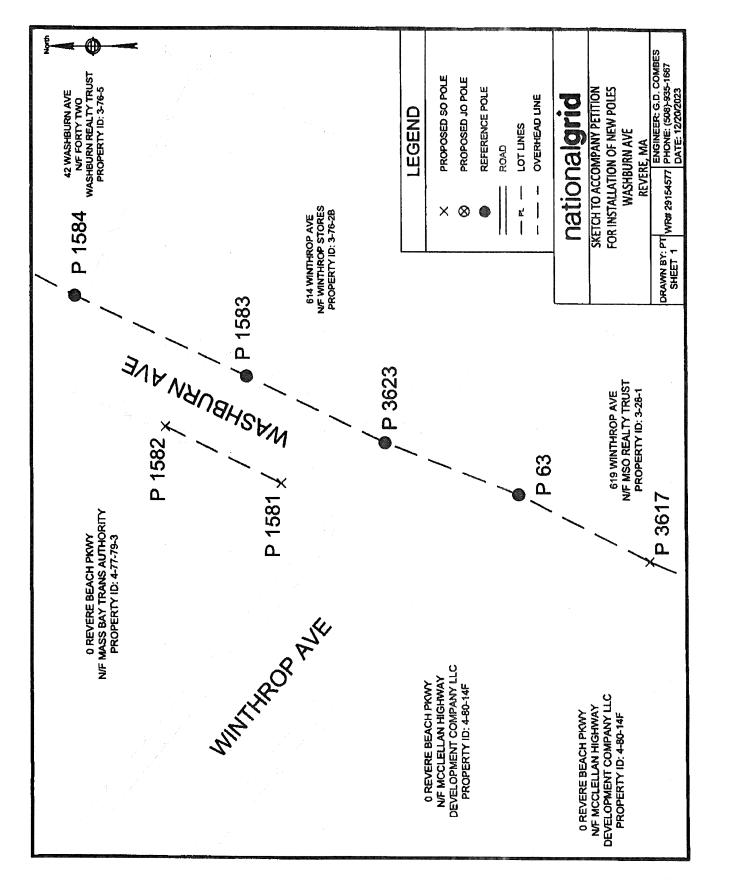
Board or Council of Town or City, Massachusetts

CERTIFICATE

I hereby certify that th	e foregoing is a true cop	y of the location of	order and certificate of
hearing with notice adopted by the		of the City of	
Massachusetts, on the	day of	20	, and recorded with the
records of location orders of the said City, Book		, Page	. This certified copy
is made under the provisions of amendments thereof.	of Chapter 166 of Gener	al Laws and any a	additions thereto or

Altest:

City/Town Clerk



No.	Address	Owner's Info	Property ID
		N/F Winthrop Stores	
		P.O. Box 193	
	1 614 Winthrop Avenue	Revere, MA 02151	3-76-2B
		N/F Forty Two Washburn Realty Trust	
		P.O. Box 193	
	2 42 Washburn Avenue	Revere, MA 02151	3-76-5
		Mass Bay Trans Authority	
		10 Park Place	
	3 0 Revere Beach Parkway	Boston, MA 02116	4-77-79-3
		N/F McClellan Highway	
		1 Congress St	
		Boston, MA 02114	
	4 619 Winthrop Avenue	Development Company LLC	3-28-1
		N/F McClellan Highway	
		1 Congress St	
		Boston, MA 02114	
	5 0 Revere Beach Parkway	Development Company LLC	4-80-14F

C-24-01 Also see C-23-10

PUBLIC HEARING

Notice is hereby given in accordance with the provisions of Chapter 40A of the Massachusetts General Laws and Sections 17.40.020 and 17.40.030 of the Revised Ordinances of the City of Revere that the Revere City Council will conduct a public hearing on Monday evening, January 29, 2024 at 6:00 P.M. in the City Councillor Joseph A. DelGrosso City Council Chamber, Revere City Hall, 281 Broadway, Revere, MA 02151 on the application of Zoro, LLC, 1040-1048 North Shore Road, Unit B2, Revere, MA 02151 requesting a special permit from the Revere City Council for the reconstruction, alteration, and extension of the preexisting non-conforming residential use and structure for the purpose of constructing a four-story, eleven unit residential apartment building at 1473 North Shore, Revere, MA 02151.

A copy of the aforementioned application (C-24-01) is on file and available for public inspection in the office of the City Clerk, Revere City Hall, Revere, Massachusetts, Monday through Thursday from 8:00AM to 5:00PM. Proponent/opponent testimony will be accepted in writing on or before January 24, 2024. Testimony can be submitted via email to <u>amelnik@revere.org</u>.

Attest:

Ashley E. Melnik City Clerk

Revere Journal Check attached #10003 01/10/2024 01/17/2024

11

دي

APPLIC	ATION I	NO	C-24-01
DATE:	13	24	

City of Revere, Massachusetts Revere City Council Application For Special Permit

All parts of this application and the attached documents shall be completed and submitted under the pains and penalties of perjury. Incomplete filing may be rejected.

The applicant must be prepared to present data that tends to indicate that the public convenience and welfare will be substantially served by granting the exception or permission requested. That the certain exception or permission requested will not tend to impair the status of the neighborhood that the exception or permission requested will be in harmony with the general purposes and intent of the Revised Ordinances of the City of Revere.

I hereby request a hearing before the Revere City Council for the following:

- A. Application for Planned Unit Development Title 17, Chapter 17.20, Section 17.20.010, 17.20.200 (Revised Ordinances of the City of Revere).
- B. Application for Special Permit (Revised Ordinances of the City of Revere), Title 17, Chapter 17.08, Section 17.08.280.

C. Application for <u>Special Permit for Alteration and Extension of Nonconforming Structure</u> (Revised Ordinances of the City of Revere, Title 17, Chapter 17.40, <u>Section 17.40.030</u>) and <u>Special Permit for Alteration and Extension of Nonconforming Use</u> (Revised Ordinances of the City of Revere, Title 17, Chapter 17.40, <u>Section 17.40.020</u>)

1. Applicant submitting the application is:

 Name:
 Zoro, LLC

 Address:
 1040-1048 North Shore Road, Unit B2, Revere, MA 02151

 Tel. #:
 c/o D'Ambrosio LLP (617) 720-5657

 2. Applicant is:
 ______ Tenant _____ Licensee _____ Prospective Purchaser

 X_____ Owner _____ Other (Describe)

3. The following person is hereby designated to represent the applicant in matter arising hereunder:

Name: Gerry D'Ambrosio, Esq. and Nancy O'Neil, Esq., D'Ambrosio LLP

Title: Attorneys for the Applicant

Address: 14 Proctor Avenue, Revere, MA 02151

Tel. #: (617) 720-5657

4. The land for which this application is submitted is owned by:

Name: Zoro, LLC

Address: 1040-1048 North Shore Road, Unit B2, Revere, MA 02151

Tel. #: c/o D'Ambrosio LLP (617) 720-5657

5. The land described in the application is recorded in Suffolk County Registry of Deeds.

Please see deed, recorded with the Suffolk Registry of Deeds, Registered Land Division as Document No. 00947126 on Certificate No. 139809, attached hereto as <u>Exhibit A</u>.

6. Plans describing and defining the Exception to Use Regulations in Certain Districts, the Special Permit or Special permit For Alteration and Extension of Nonconforming Uses are included herewith and made a part hereof and are title and dated:

Please see the Plans attached hereto as <u>Exhibit B</u>. Assessor's Office information: 1473 North Shore Road, Revere, Massachusetts

Parcel Identification number: 8-152-5

7. A map describing the land uses of adjacent and nearby properties in included and made part of this application.

Please see the City of Revere, Zoning Summary Map, available at <u>www.gis.revere.org</u>. An enlargement is attached hereto as <u>Exhibit C</u>.

8. A Locus map (8½" x 11") copy of City of Revere or USGS topographic sheet with site marked for which permit is requested is included and made part of this application.

Please see USGS topographic and City of Revere GIS maps attached hereto as Exhibit D.

9A. Is the site of this application subject to the Wetland Protection Act (M.G.L., Chapter 131, Sec. 40A or Chapter 130, Sec. 105)?

yes

do not know

9B. Is the location of the site of this application within 100 feet of:

_____ a costal beach; _____ salt marsh; _____ land under the ocean;

_____ do not know; ____X_no.

10. Describe the property for which this application is being submitted (including dimensions of land, existing buildings, If any, availability of utilities, sewer, water, etc.):

The premises known as 1473 North Shore Road, Revere, Suffolk County, Massachusetts, further bound and described as follows:

Easterly:	by the westerly line of North Shore Road, thirty-two (32) feet;
Southeasterly:	by the northwesterly line forming the junction of said North Shore Road and Kimball Avenue, eighteen and 51/100 (18.51) feet;
Southwesterly:	by the northeasterly line of said Kimball Avenue, fifty-four and 15/100 (54.15) feet;
Northwesterly:	by land now or formerly of Ahlquist Realty Trust, forty-three and 46/100 (43.46) feet; and,
Northeasterly:	by land now or formerly of Paul J. Buckley, fifty-four and 87/100 (54.87) feet.

All of said boundaries are determined by the Massachusetts Land Court to be located as shown on a plan drawn by Thomas W. Dakin, Surveyor, dated December 16, 1967, as modified and approved by said Court, filed in the Land Registration Office as Plan 35459A, a copy of a portion of which is filed with Suffolk Country Registry of Deeds Certificate of Title No. 80289.

See Plans attached as Exhibit B and Photographs attached as Exhibit E.

11. What is the nature of the exception or special permit requested in this application?

The Applicant seeks to reconstruct, alter, and extend a nonconforming residential use and preexisting nonconforming residential structure, which is allowable only by (1) special permit of the City Council of the City of Revere for the reconstruction, alteration, and extension and (2) variances of the City of Revere Zoning Board of Appeals for additional zoning nonconformities. *See*, Site Plan Review Committee's Denial Letter attached hereto as **Exhibit F**. Variances were received from the City of Revere Zoning Board of Appeals on November 29, 2023. *See*, Decision of the City of Revere Zoning Board of Appeals for 1473 North Shore Road, Revere, Massachusetts, attached hereto as **Exhibit G**.

This proposal entails the construction of a contemporary, four-story, residential apartment building with eleven apartment units (the "Project") on the 1473 North Shore Road property (the "Property"). The Special Permit will allow the Applicant to construct the apartments and increase

the available housing in Revere. The current dilapidated structure, consisting of a preexisting, nonconforming single-family residence, will be taken down and the Applicant will construct new residential options to better and more efficiently serve the Revere community during the current housing crisis.

The City Council of the City of Revere should award this special permit because the Applicant's proposal is not substantially more detrimental to the neighborhood than the pre-existing nonconforming structure and, in fact, will benefit the neighborhood by offering additional transitoriented housing in this vibrant, walkable area. As the Property is located within approximately five hundred (500) feet from the Revere Beach MBTA Station, requiring an approximately twominute walk to access train service, the Project would be adequately served by public transportation facilities and no parking or traffic impacts are anticipated. The Applicant's reconstruction and extension of the nonconforming use and structure is in harmony with the general purposes and intent of the Revised Ordinances of the City of Revere.

Date of denial by Site Plan Review Committee: <u>January 2, 2024</u>. <u>See</u> Denial Letter attached hereto as <u>Exhibit F</u>.

Attachment: PH.C2401.1473NorthShoreRoad (24-028 : Special Permit, C-24-01, 1473 North Shore Road)

I hereby certify under the pains and penalties of perjury that the foregoing information contained in this application is true and complete.

Signature of Applicant

1/2/2024 Date

1/2/2024 Date

Signature of Owner Representative

Signature of Designated Representative

1/2/2024

Date

Received from above applicant, the sum of \$ ______ to apply against administrative and mailing costs.

For Authorizations, Permits, Special Permits, Licenses, Variances, Orders of Conditions, Approvals, Modifications and Amendments Which are Subject of Proceedings Before the Revere City Council

1. Name and residential address of party submitting application:

Name: Zoro, LLC

Address: c/o D'Ambrosio LLP, 14 Proctor Avenue, Revere, MA 02151

2. Name and residential address of each land-owner on whose property subject matter will be exercised: (Attach additional pages, if necessary.)

Name: Zoro, LLC

Address: c/o D'Ambrosio LLP, 14 Proctor Avenue, Revere, MA 02151

3. If the property is a partnership, state the name and residential address of all partners within sixty (60) days of this application:

Partner's Name: N/A

Address: N/A

4. Name and residential address of each party to whom subject authorization will be issued:

Name: Zoro, LLC

Address: 1040-1048 North Shore Road, Unit B2, Revere, MA 02151

5. If the party is a trust, provide the name and residential address of each trustee and beneficiary within sixty (60) days of this application:

Trustee's Name: N/A

Address: N/A

Page 2 General Disclosure Form

6. If the party is a joint venture, state the name and residential address of each person, form of company that is party to the joint venture within sixty (60) days of the filing of this application.

Joint Venture Name: N/A Address: N/A A copy of the Joint Venture agreement is on file at <u>N/A</u> and will be delivered upon request.

7. If the party is a corporation, provide the name and the residential address of each officer, director and shareholder owning more than 50% of the interest in the Corporation within sixty (60) days of the date of this application:

To the extent applicable, the Applicant identifies the following Directors of the Corporation:

Director: N/A

Director: N/A

8. If the party is a General Partnership, provide the name and residential address of each partner in the partnership within sixty (60) days of the date of this application.

General Partner's Name: N/A Address: N/A

9. If the party is a Limited Partnership, provide the name and residential address of each General Partner of the Limited Partnership within sixty (60) days from the date of this application.

General Partner's Name	
of Limited Partnership:	N/A
Address:	N/A

10. If the business is conducted under any title other than the real name of the owner, state the time when, and place where, the certificate required by Mass. General Law, Chapter 110, Section 5, is on file:

N/A

[Signatures on following page]

The foregoing information if provided under the Pains and Penalty of Perjury. Signature of each party and land-owner:

1.0 Name

Name

Name

Name

1/2/2024 Date Date Date

Date

Request for Finding of Fact – Special Permit

Now comes the applicant Zoro, LLC who has applied to this Honorable City Council for a special permit for property located at 1473 North Shore Road, Revere, MA.

1. That the proposed alterations would be in harmony with the general purpose and intent of the Zoning Ordinance for the following reason:

(a) The proposed alterations are in harmony with the intent of the Zoning Ordinance as it encourages housing for persons of all income levels and conserves the value of land and buildings. The proposed use is in harmony with the intent of the Zoning Ordinance as it encourages the most appropriate use of land throughout the City. *See* Revere Zoning Ordinances, § 17.04.010.

2. That the specific site is an appropriate location for such alterations for the following reasons:

- (a) The site is appropriate as it is located in the HB District near similar nonconforming residential buildings.
- (b) The site is appropriate as it is a current, residential nonconforming use and structure that does not have a detrimental impact on the neighborhood.
- (c) The site is appropriate as the Applicant's proposed alterations and extensions of the use and structure will not be substantially more detrimental than current conditions to the neighborhood and, in fact, will benefit the neighborhood by providing additional housing options.
- 3. That the specific site has adequate public sewerage and water facilities and water systems for the following reasons:
 - (a) There are adequate and appropriate facilities already servicing the Property.
- 4. That the use as developed will not adversely affect the neighborhood, for the following reasons:
 - (a) The applicant seeks to provide necessary housing to the Revere Community at large and to the residents of the neighborhood. The Property will be significantly improved by the Applicant's efforts, at great expense.
 - (b) The finished structure will not deviate or substantially change the character of the neighborhood, which contains a significant number of multifamily residential properties.
 - (c) The finished structure will not deviate or substantially change the character of the neighborhood as the neighborhood's residential properties contain similar nonconformities.
 - (d) The Project will be less detrimental to the neighborhood than the current conditions as it will provide new, transit-oriented housing to replace an aged, dilapidated structure and increase property values.

Page 2 Finding of Fact Form

- 5. That there will not be a nuisance or serious hazard to vehicles or pedestrians using North Shore Road:
 - (a) The Project will generate minimal traffic, if any, as building residents will not park cars at the Property, and thus the Project shall not have an effect on the present traffic patterns of the neighborhood.

6. That adequate and appropriate facilities will be provided for the proposed alterations, for the following reasons:

(a) Adequate and appropriate facilities already service the Property.

Date: Respectfully submitted by: _________

EXHIBIT A

Cert#: 139809 Bk: 695 Pg: 9 Doc: DED 09/29/2023 02:40 PM SF ATTEST:Stephen J. Murphy, Register Sutfolk County Registry of Deeds MASSACHUSETTS EXCISE: TAX Sulfolk County District ROD # 001 Date: 09/29/2023 02:40 PM Ctrl# 233963 17159 Doc# 00947126 Fee: \$2,348.40 Cons: \$515,000.00

QUITCLAIM DEED

1, Tab M. Brown, Trustee of the Thomas M. Brown Living Trust, under Declaration of Trust dated January 23, 2015 for which a Trustee Certificate Pursuant to M.G.L. c. 184 § 35 dated January 23, 2015, is filed with the Suffolk Registry of Deeds as Docket No. 946058 on Certificate of Title Number 139706,

for consideration paid and in full consideration of FIVE HUNDRED FIFTEEN THOUSAND AND 00/100 (\$515,000.00) DOLLARS,

grant to Zoro, LLC a Massachusetts Limited Liability Company with a principal business address of 1040-1048 North Shore Road, Unit B2, Revere, MA 02151,

with QUITCLAIM COVENANTS,

That certain parcel of land situated in Revere in the County of Suffolk and Commonwealth of Massachusetts, bounded and described as follows:

Easterly by the westerly line of North Shore Road, thirty-two (32) feet;

Southeasterly by the northwesterly line forming the junction of said North Shore Road and Kimball Avenue, eighteen and 51/100 (18.51) feet;

Southwesterly by the northeasterly line of said Kimball Avenue, fifty-four and 15/100 (54.15) feet;

Northwesterly by land now or formerly of Ahlquist Realty Trust, forty-three and 46/100 (43.46) feet; and

Northeasterly by land now or formerly of Paul J.Buckley, fifty-four and 87/100 (54.87) feet,

All of said boundaries are determined by the Court to be located as shown on a plan drawn by Thomas W. Dakin, Surveyor, dated December 16, 1967, as modified and approved by the Court, filed in the Land Registration Office, a copy of a portion of which will be filed with the original certificate of title issued on this decree. PL 35459A CEFT 80389

Meaning and intending to convey the same Premises conveyed to Grantor pursuant to Land Court Registered Land Order of Court dated August 11, 2023, filed with the Suffolk Registry of Deeds as Document No. 946057 on Certificate of Title No. 139706. See also Original Certificate of Title of Claire M. O'Keefe, Certificate of Title No. 80289 dated March 2, 1970.

1

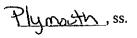
Grantor hereby releases and terminates any and all estates of homestead in and to the property conveyed hereunder, whether created by declaration or by operation of law, and hereby certifies under the pains and penalties of perjury that there are no other persons entitled to the benefit of an estate of homestead in the property.

Signature Follows Next Page


Executed as a sealed instrument this 27 day of September, 2023.

Tab M. Brown, Trustee of the Thomas M. Brown Living Trust

COMMONWEALTH OF MASSACHUSETTS



On this $\underline{\exists 7}$ day of September, 2023, before me, the undersigned Notary Public, personally appeared Tab M. Brown, Trustee as aforesaid, proved to me by satisfactory evidence of identification, being: Midriver's license or other state or federal governmental document bearing a photographic image, [] oath or affirmation of a credible witness known to me who knows the above signatory, or [] my own personal knowledge of the identity of the signatory, to be the person whose name is signed on the attached or preceding document, and acknowledged to me that he signed it voluntarily for its stated purpose as Trustee of the Thomas M. Brown Living Trust.

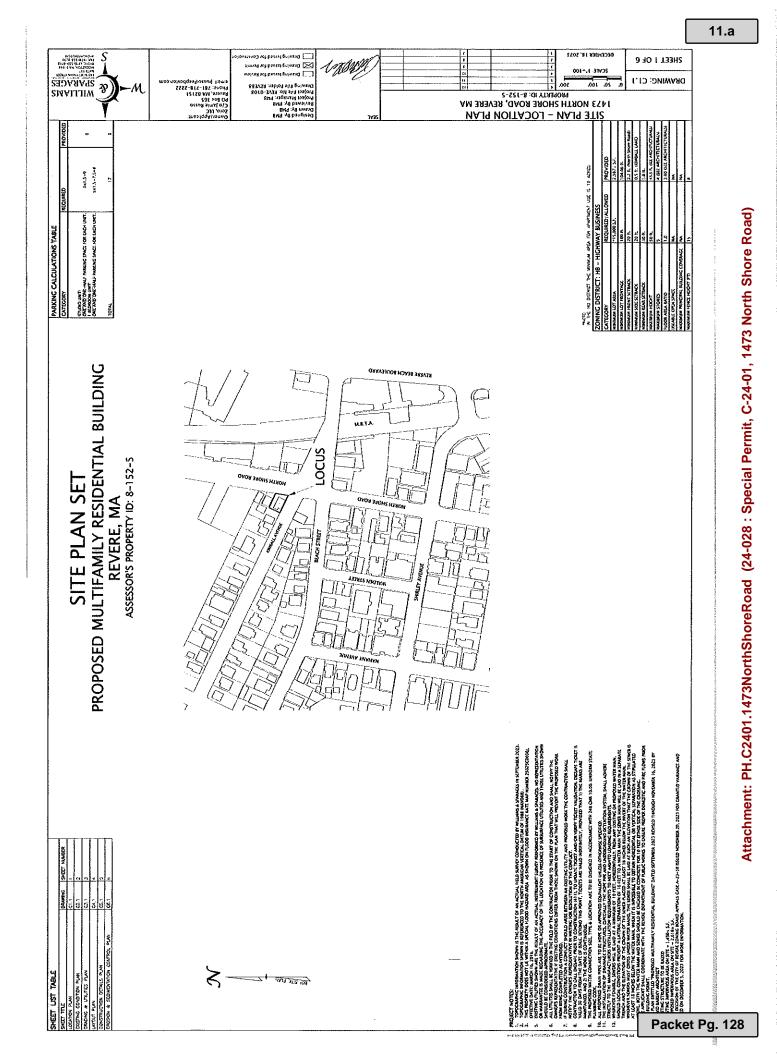


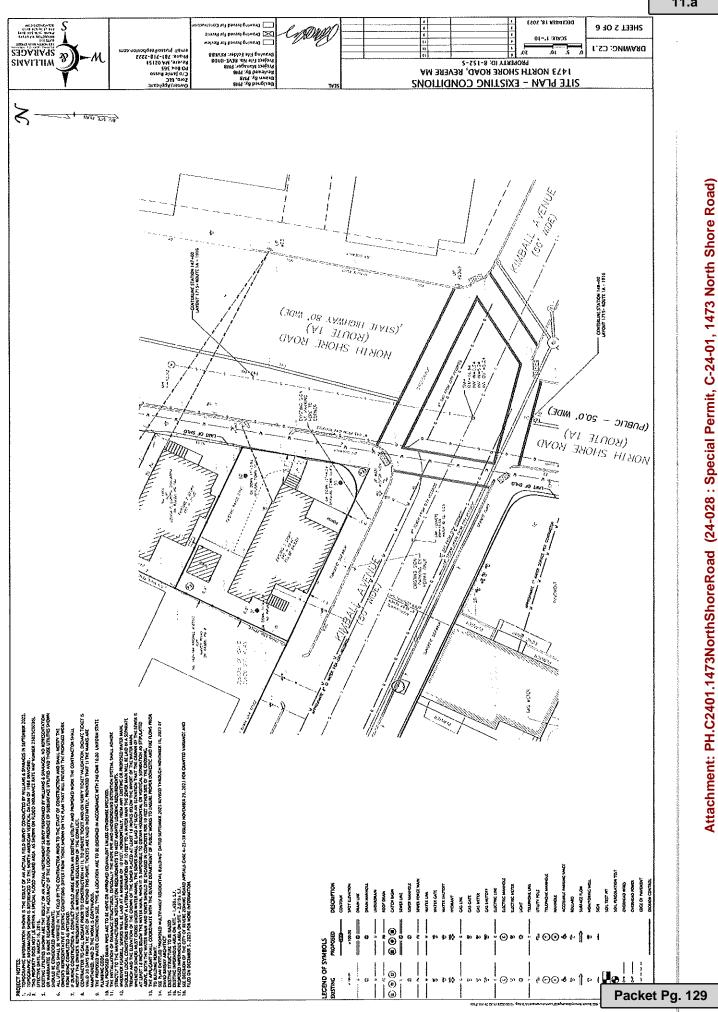
Notary Public: <u>Alexandra</u> Willow My Commission Expires: <u>1116</u> 2023 Qualified in the Commonwealth of Massachusetts

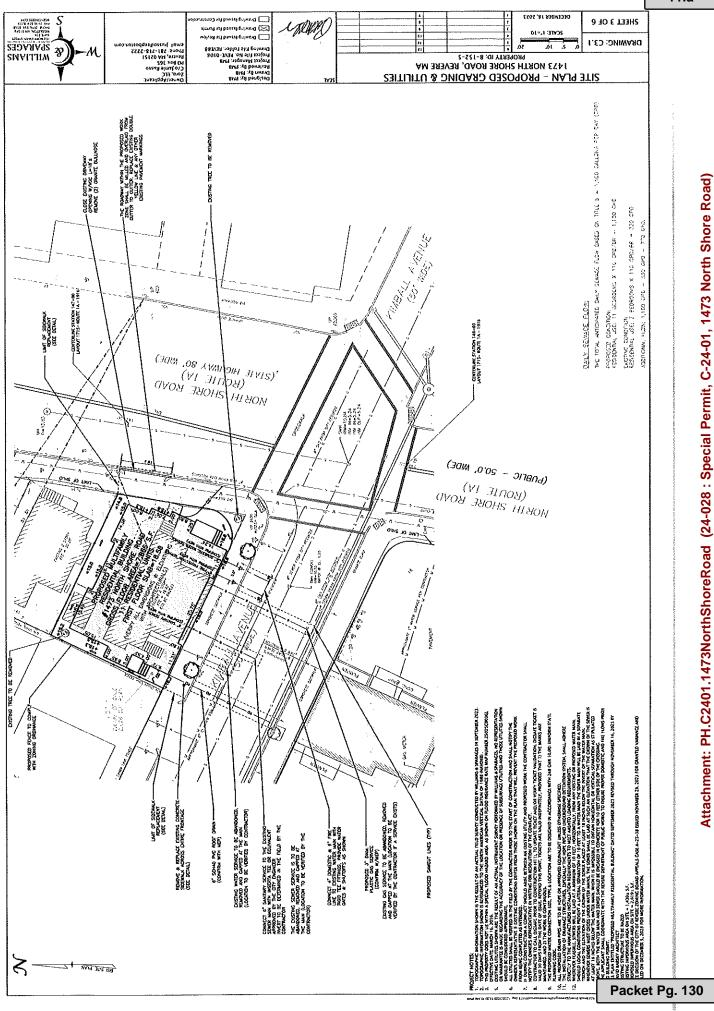
11.a Document Fee: 155.00 Rec Total:\$3,103.40 ALSO NOTED ON: CERT 139706 BK 694 PG 106 ŝ 00947126 ** RECEIVED FOR REGISTRATION ** Stephen J. Murphy Asst. Recorder of Land Court CERTIFICATE No: 139209 EK 00695 PG On: Sep 29,2023 at 02:40P 147176 REGISTRY DISTRICT SUFFDLK LAND COURT Attested hereto Augher Attachment: PH.C2401.1473NorthShoreRoad (24-028 : Special Permit, C-24-01, 1473 North Shore Road) DOC No. Ņ . . 1.14 1.7 1.7 • • د ب نړ ۰.

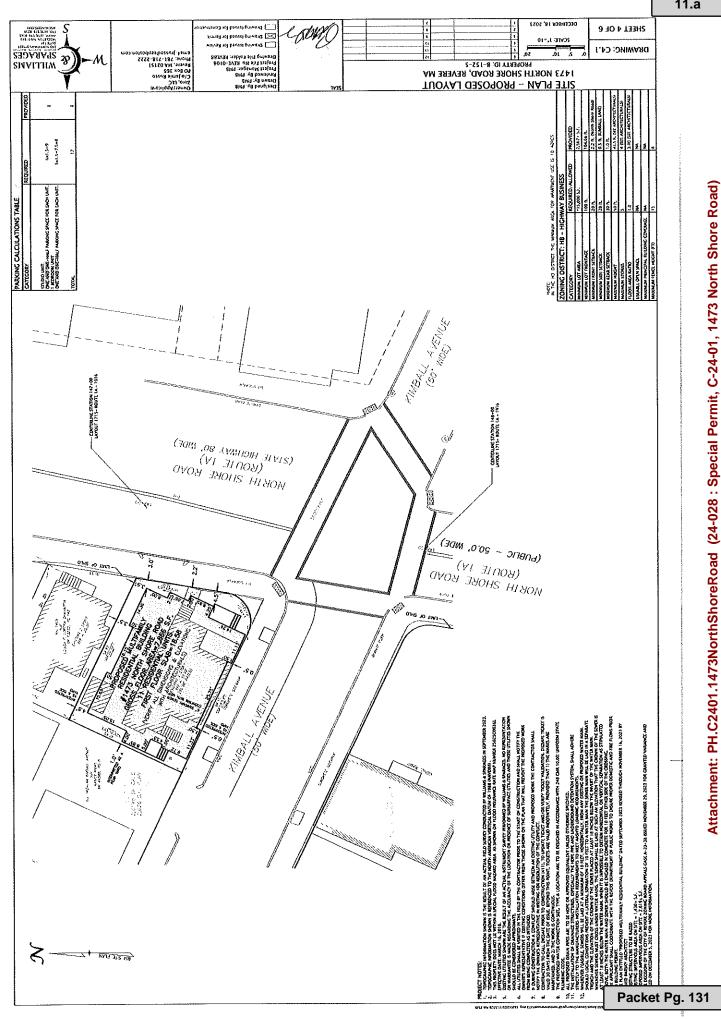
EXHIBIT B

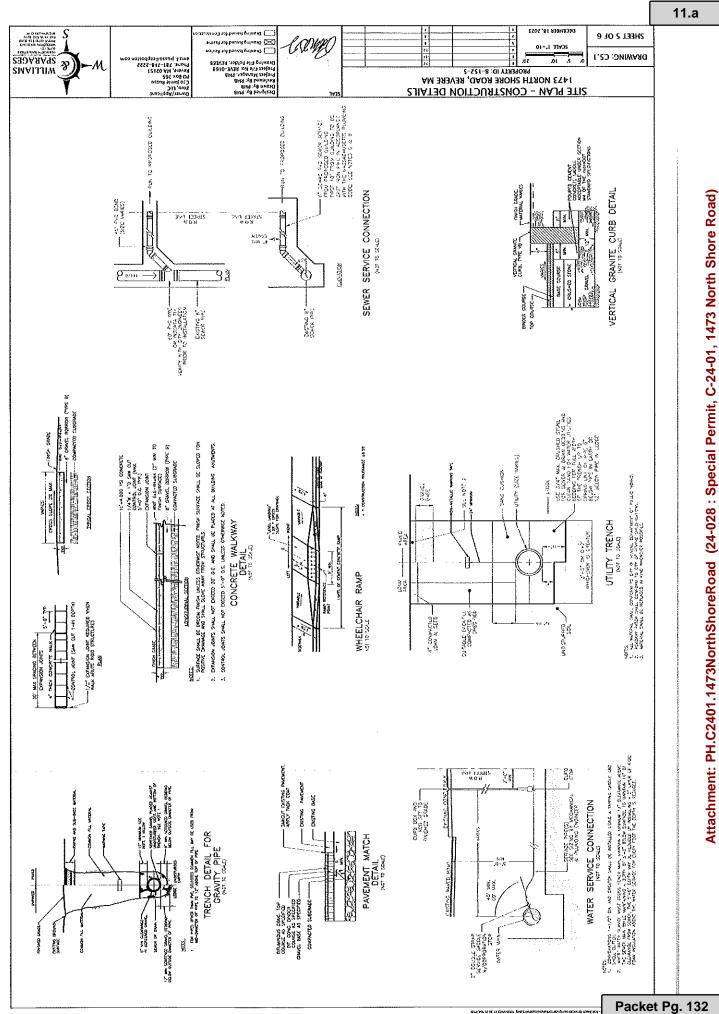
Packet Pg. 127

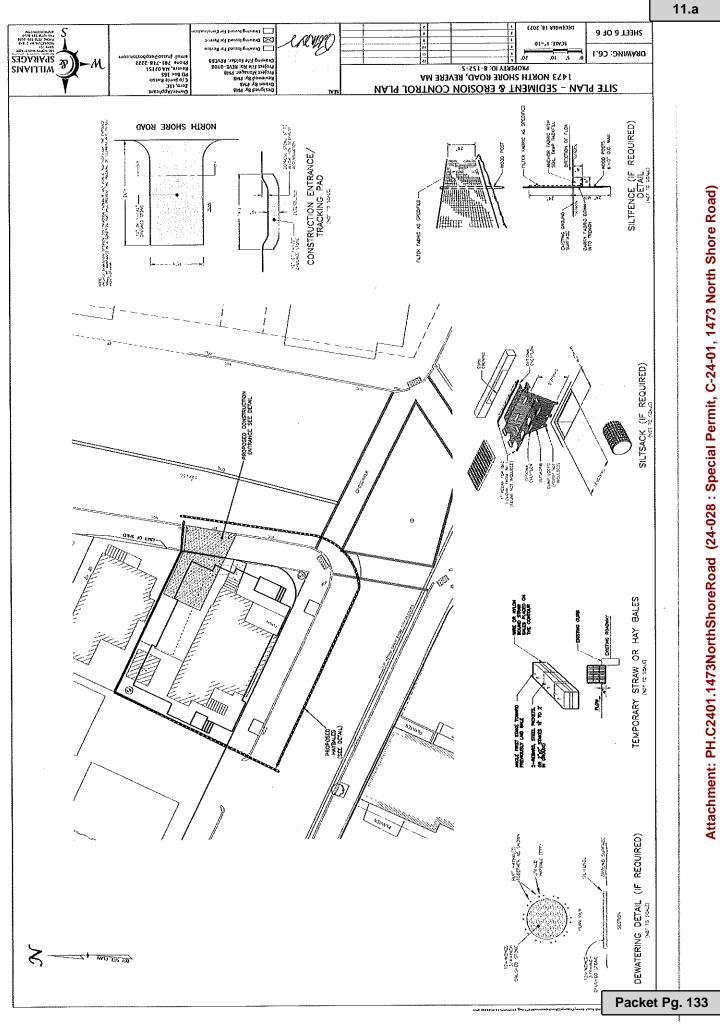






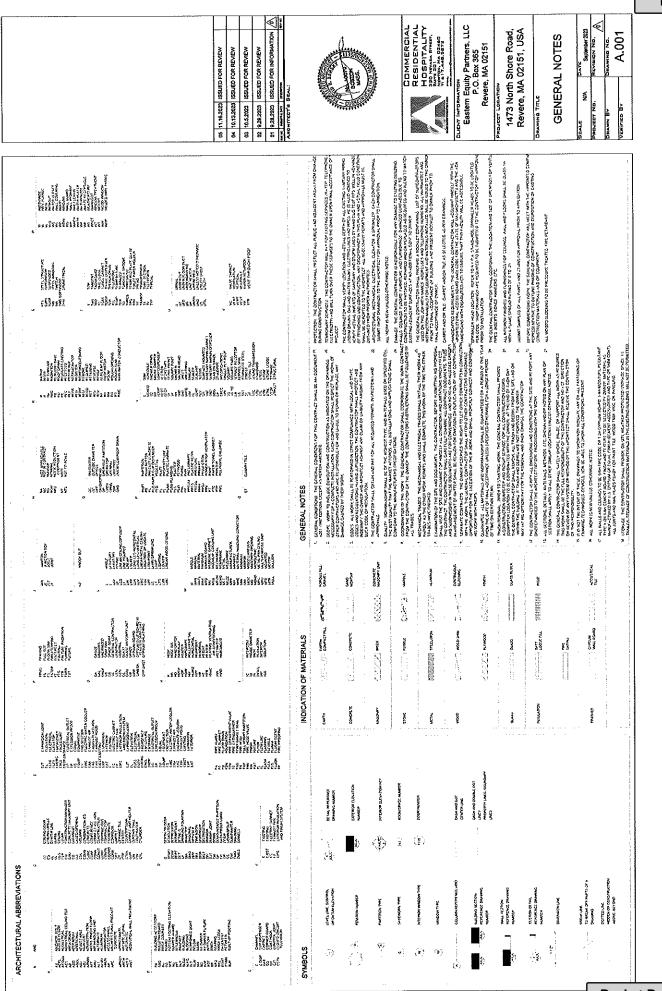






147 147 147 147 147 147 147 147	0 11.14.3225 ISSUED FOR REVIEW		
	1473 North Shore Road, Revere, MA 03 1473 North Shore Road, Revere, MA 03	MODE/ 2015 State 2015 MODE/ 2015 State 2015 MODE/ 2015 MODE/ 2	Packet Pg. 134

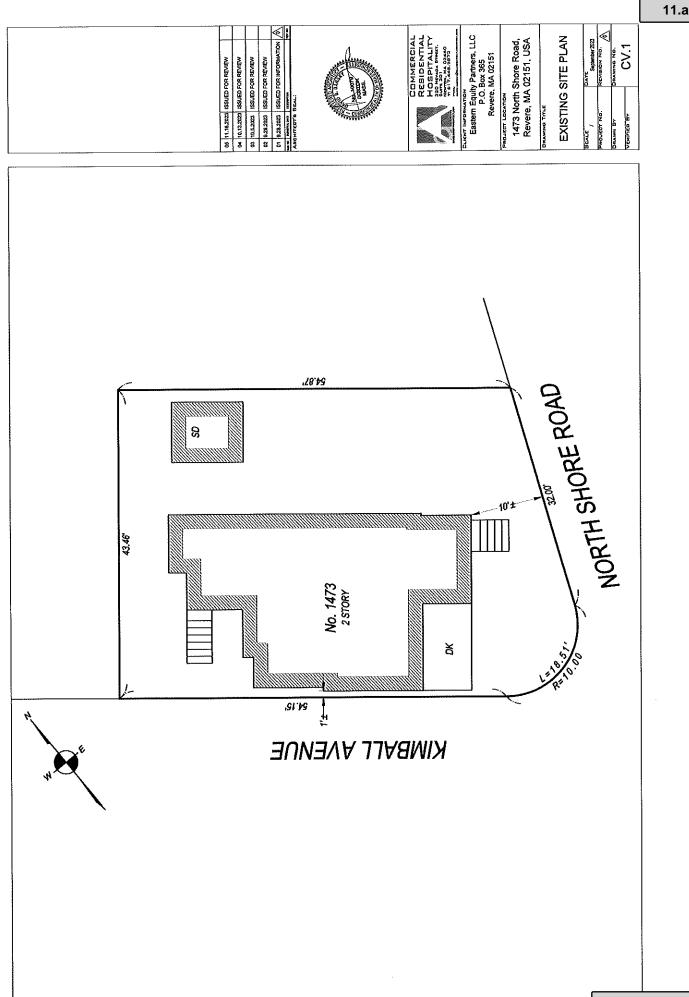
Attachment: PH.C2401.1473NorthShoreRoad (24-028 : Special Permit, C-24-01, 1473 North Shore Road)



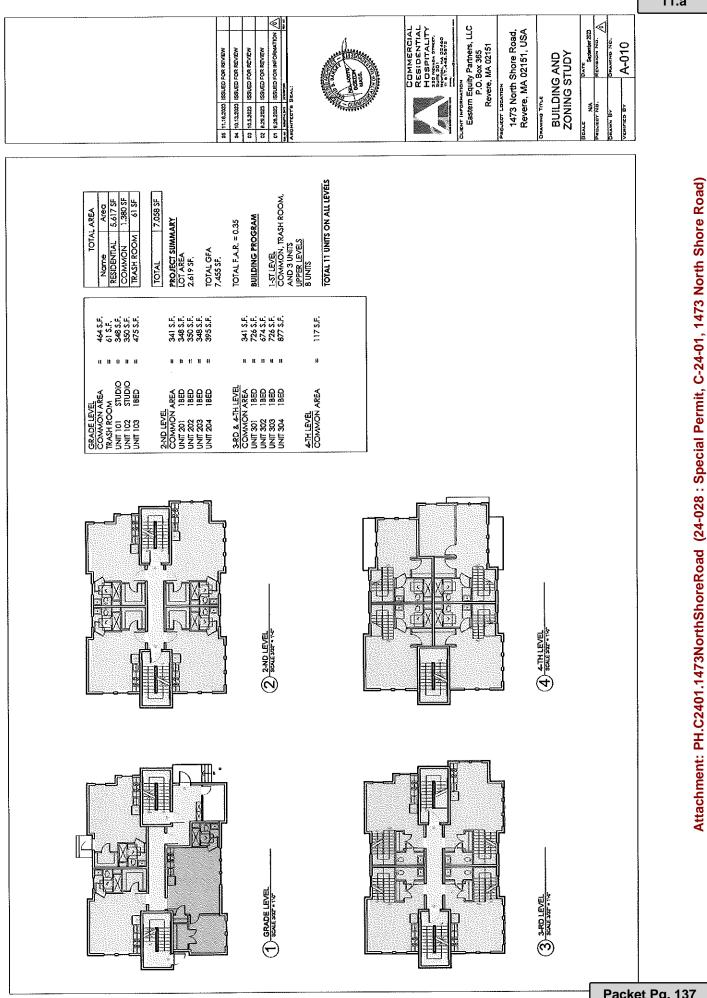
Attachment: PH.C2401.1473NorthShoreRoad(24-028 : Special Permit, C-24-01, 1473 North Shore Road)

Packet Pg. 135

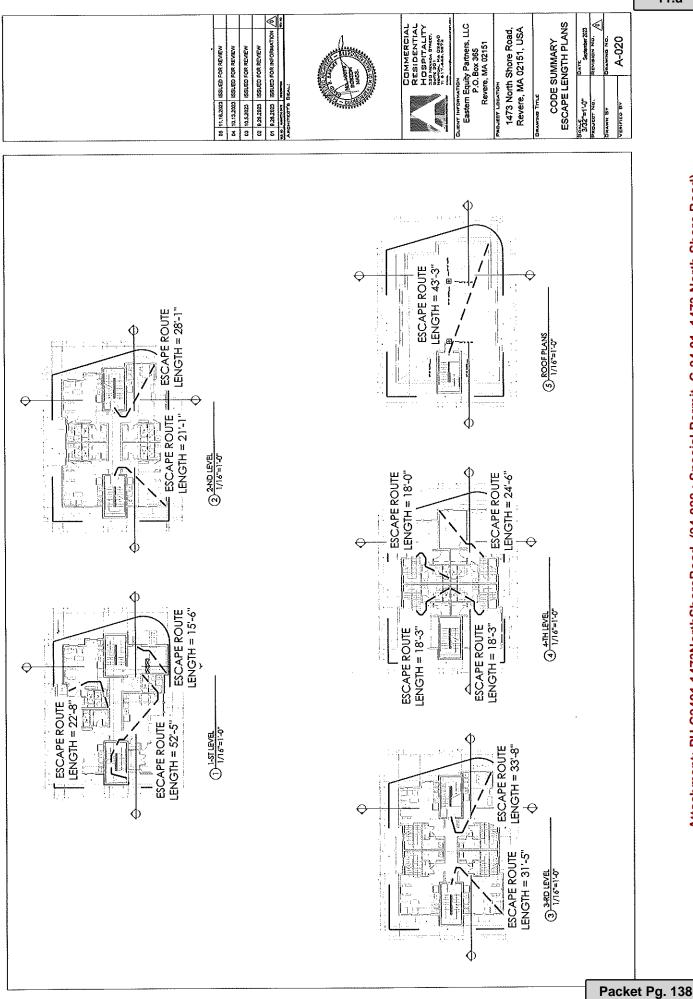
11.a




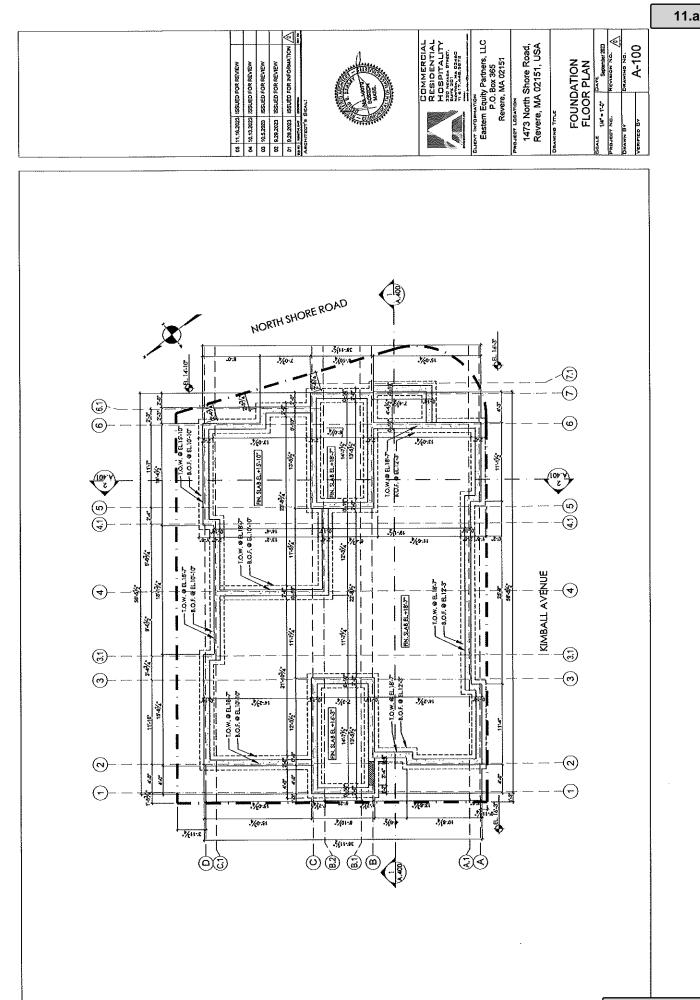
Packet Pg. 136



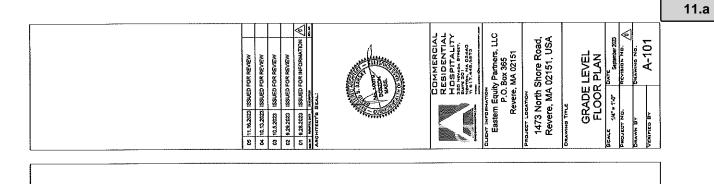
Packet Pg. 137

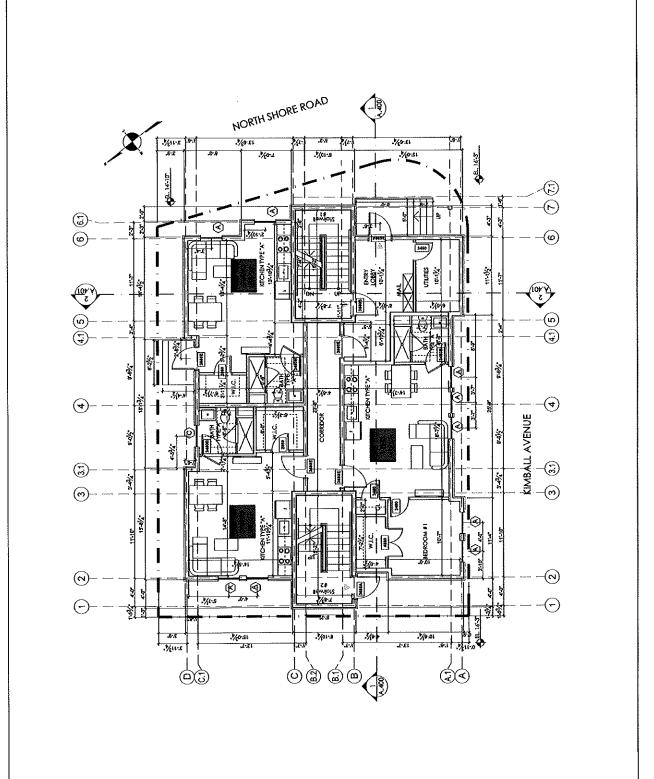




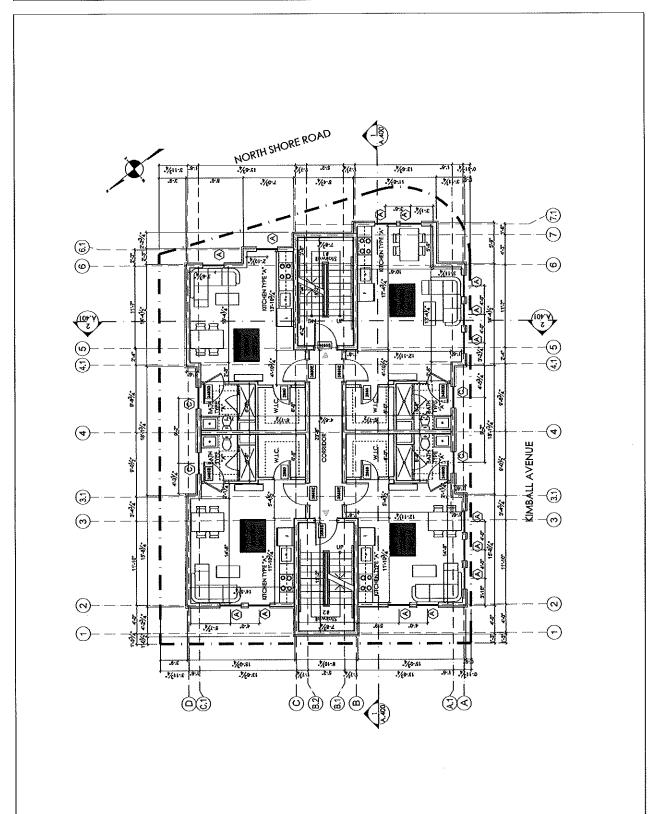


Attachment: PH.C2401.1473NorthShoreRoad (24-028 : Special Permit, C-24-01, 1473 North Shore Road)

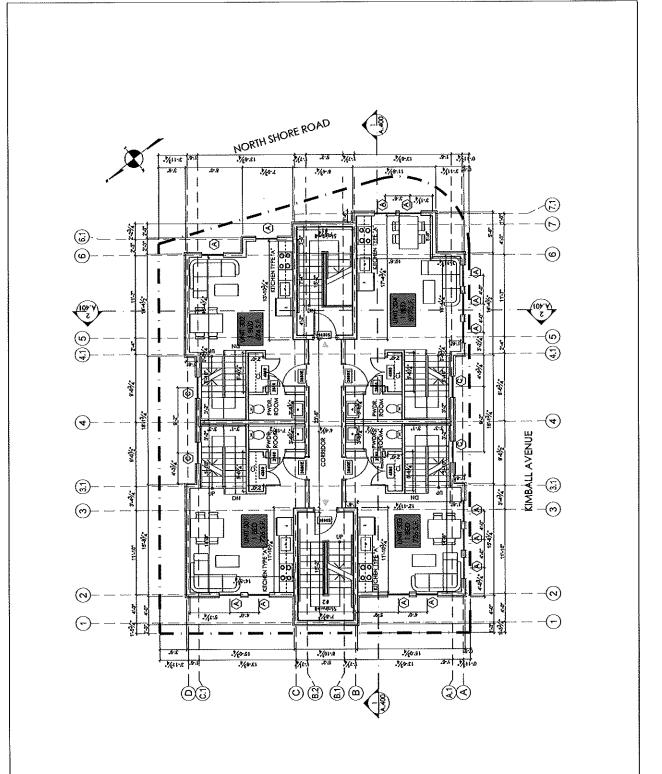


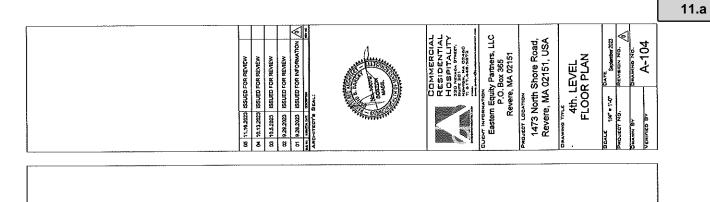


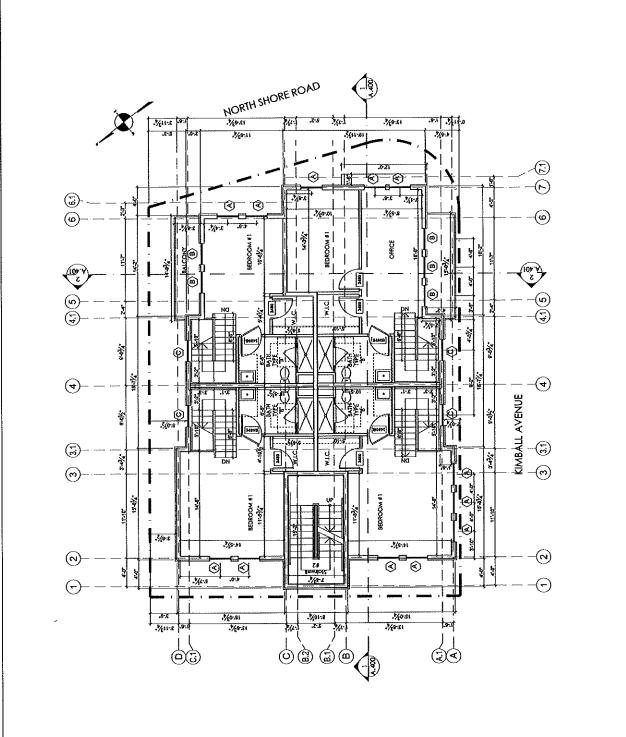





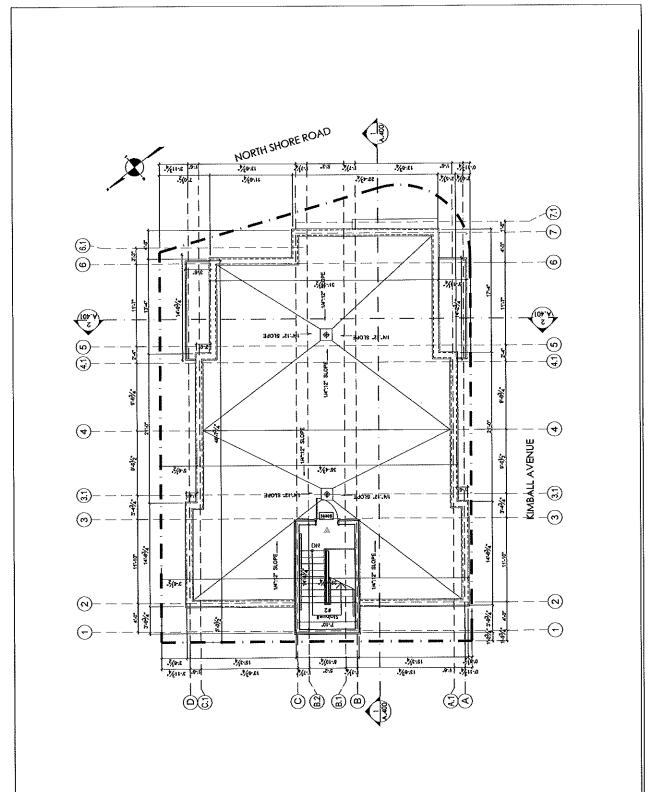


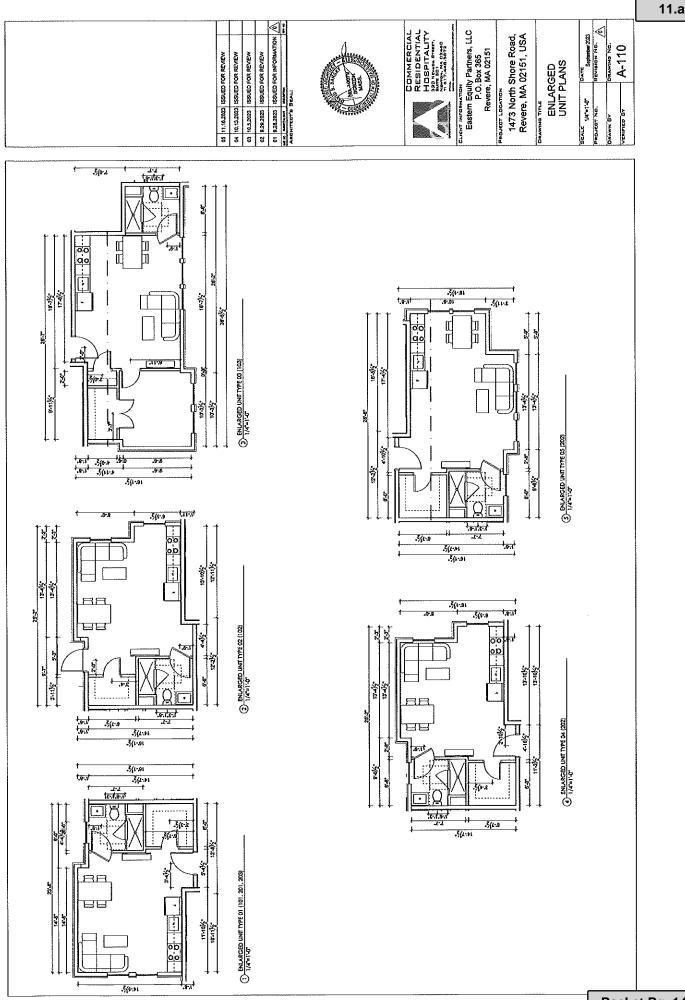


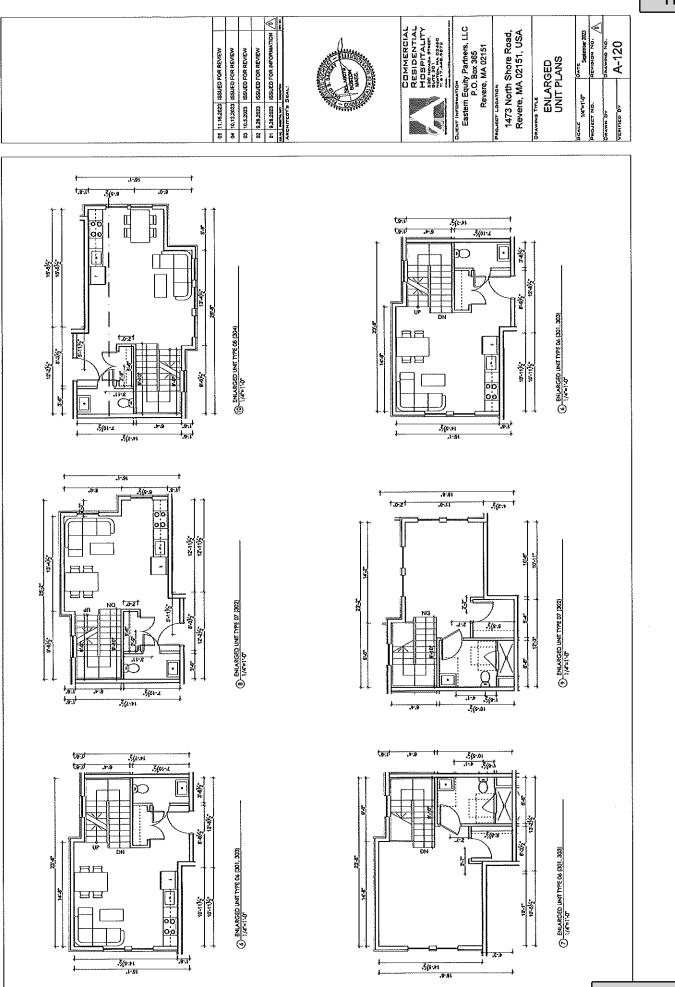


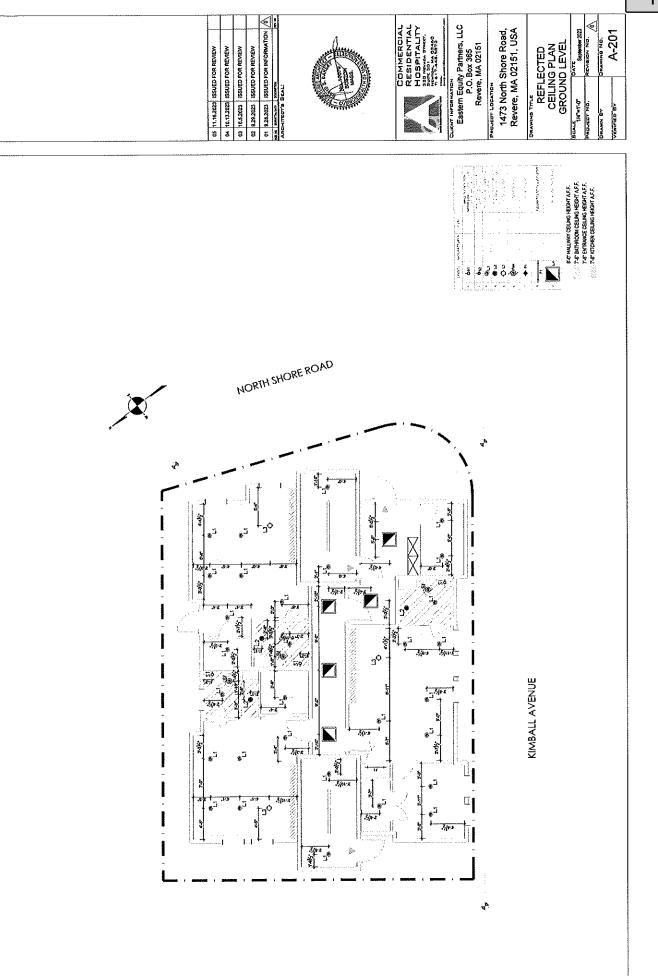


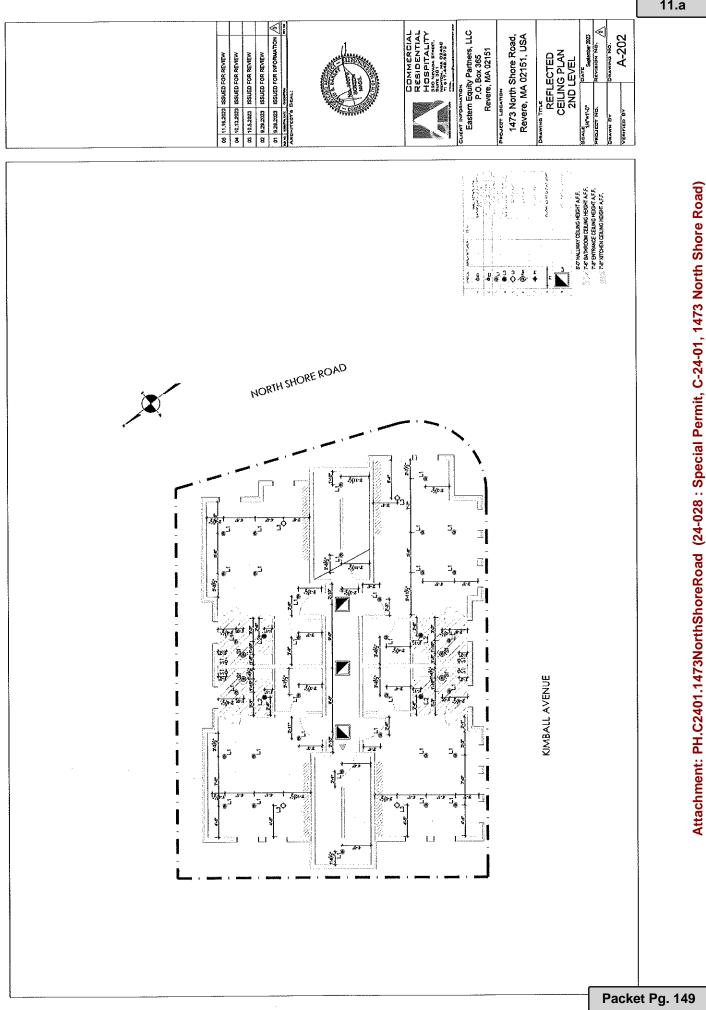


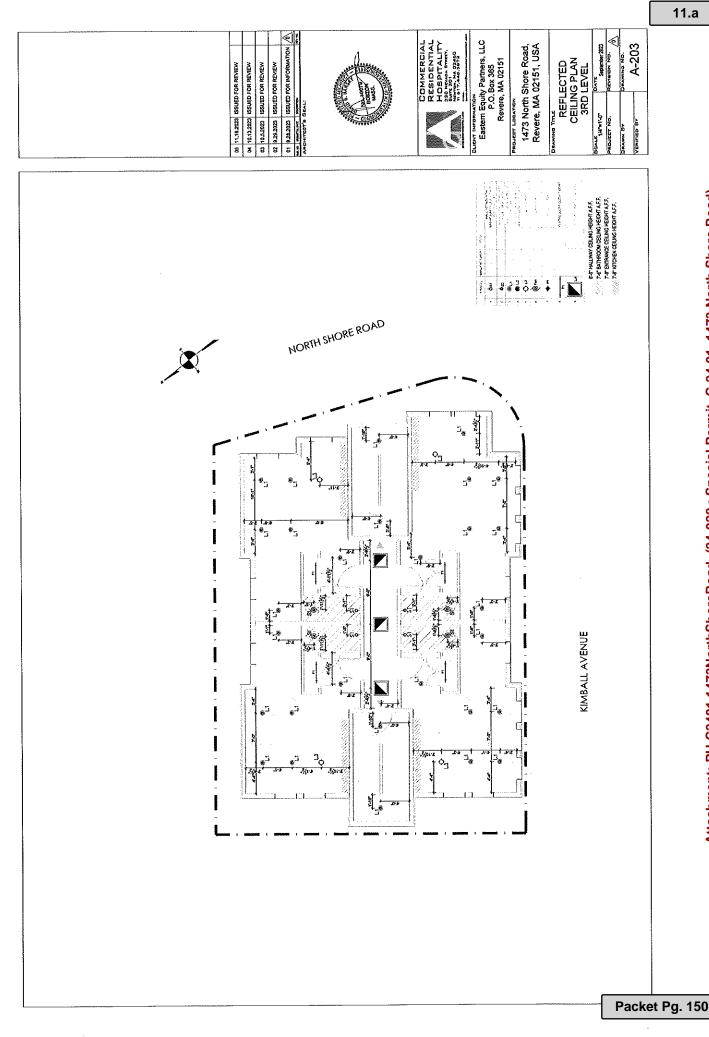


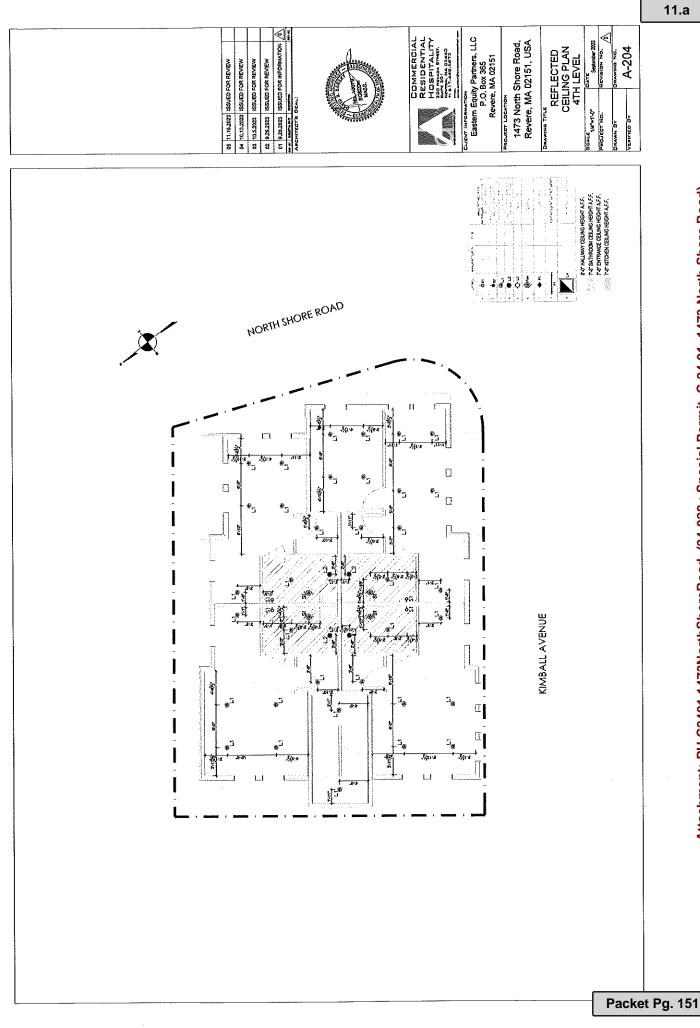


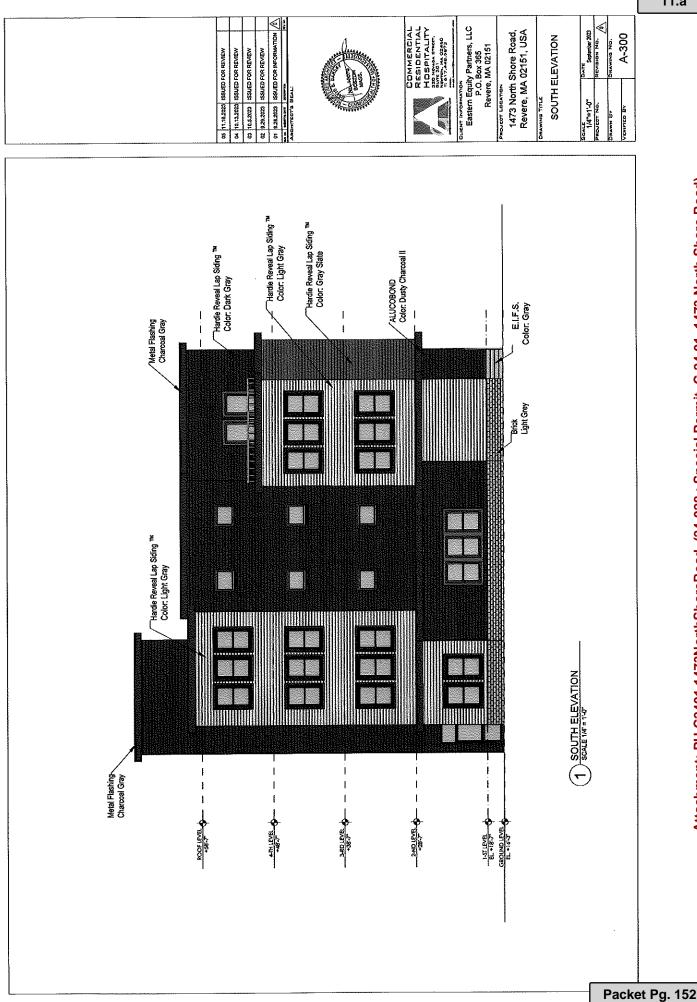


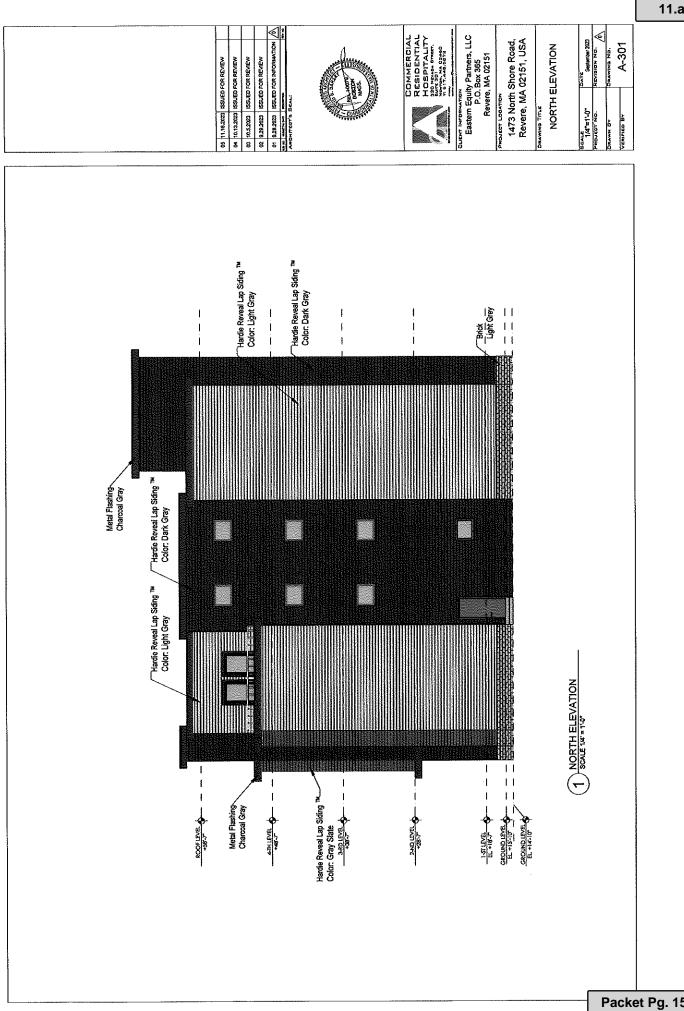





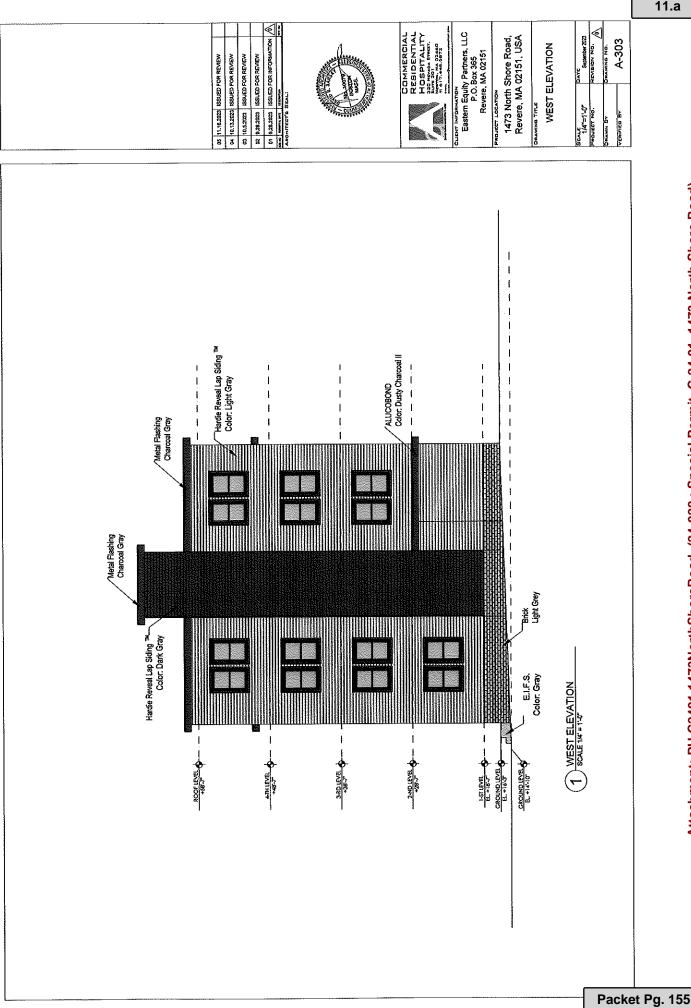




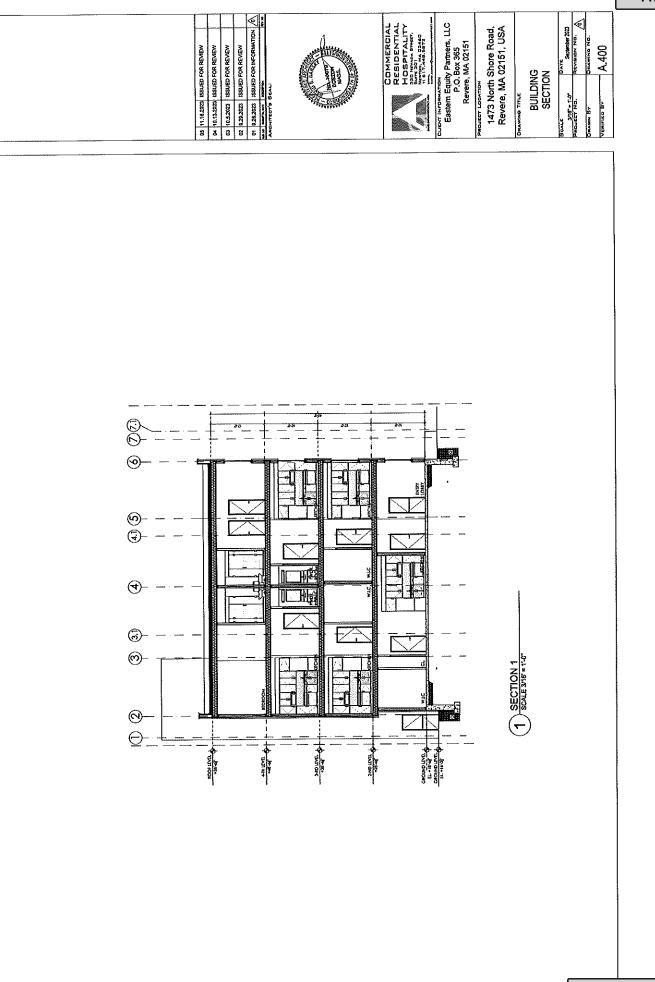


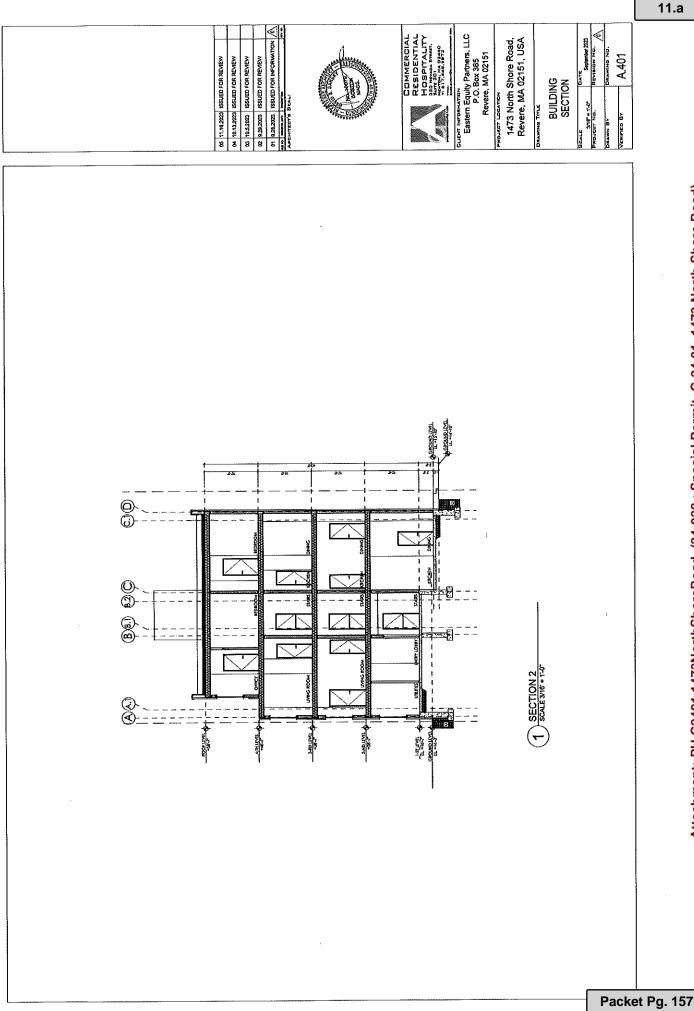


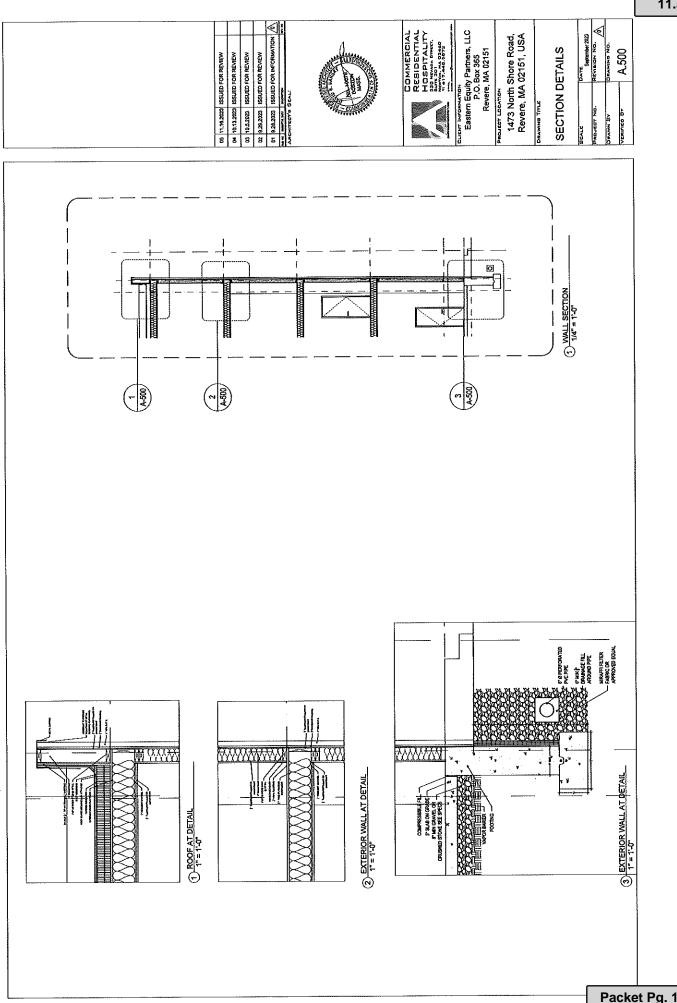




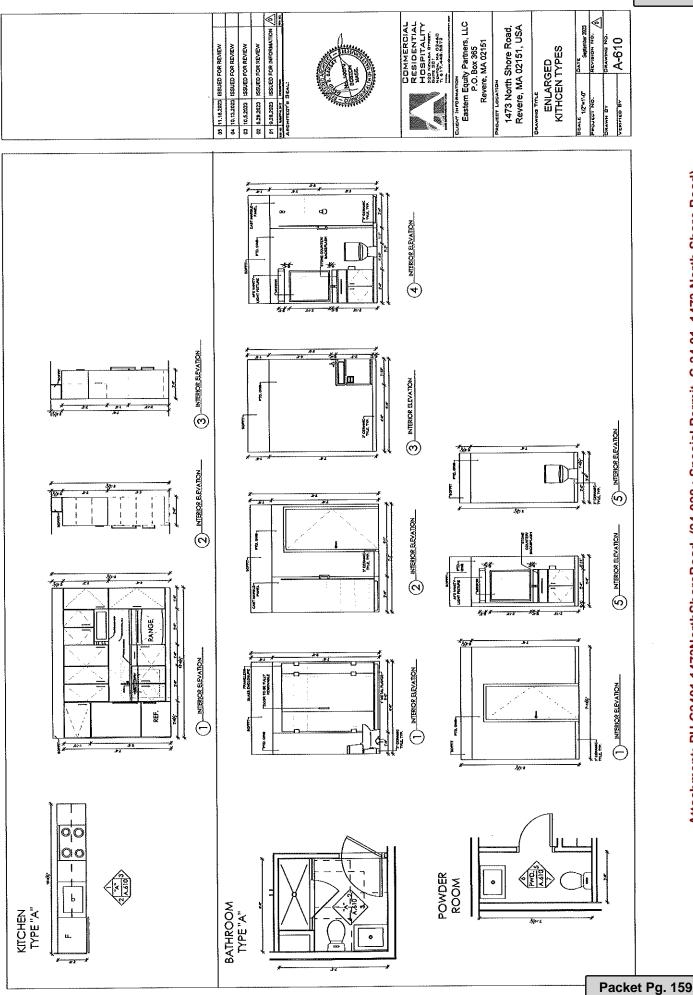
11.a

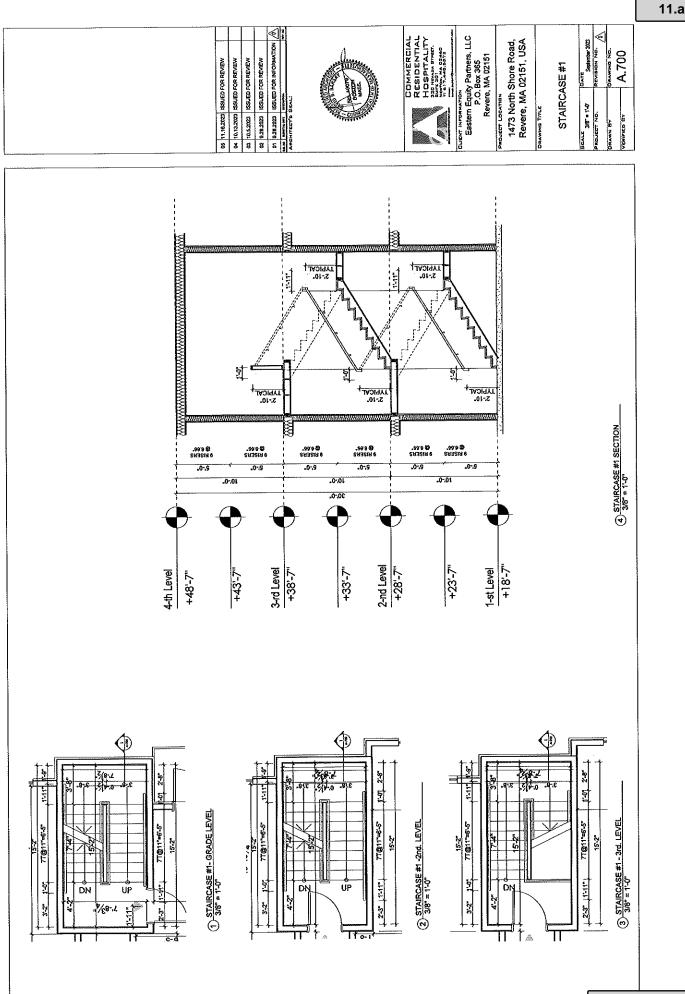


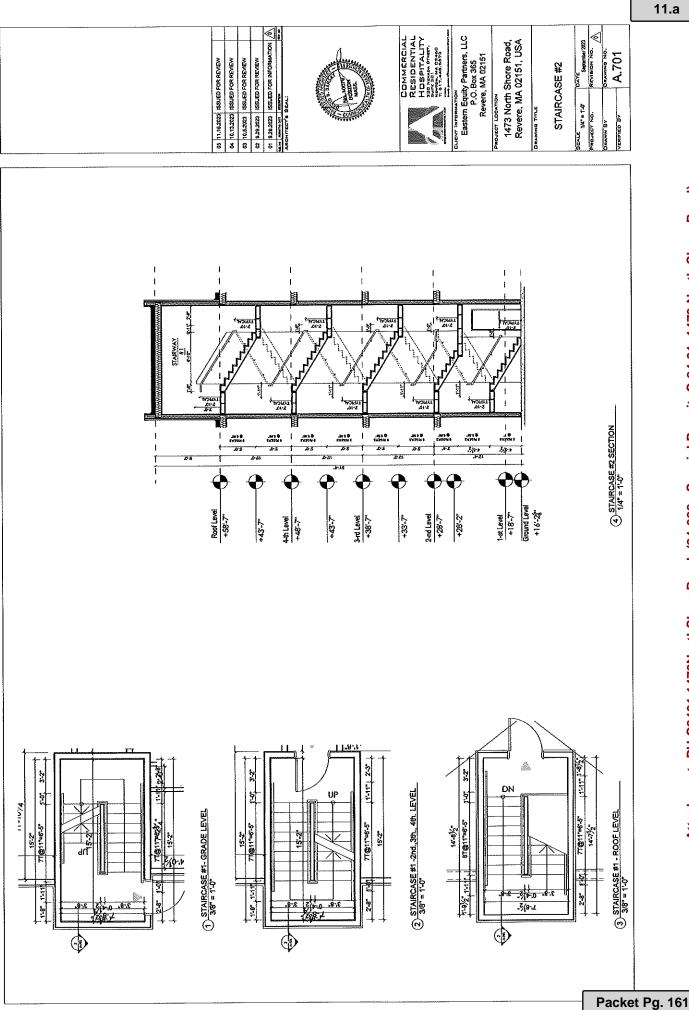


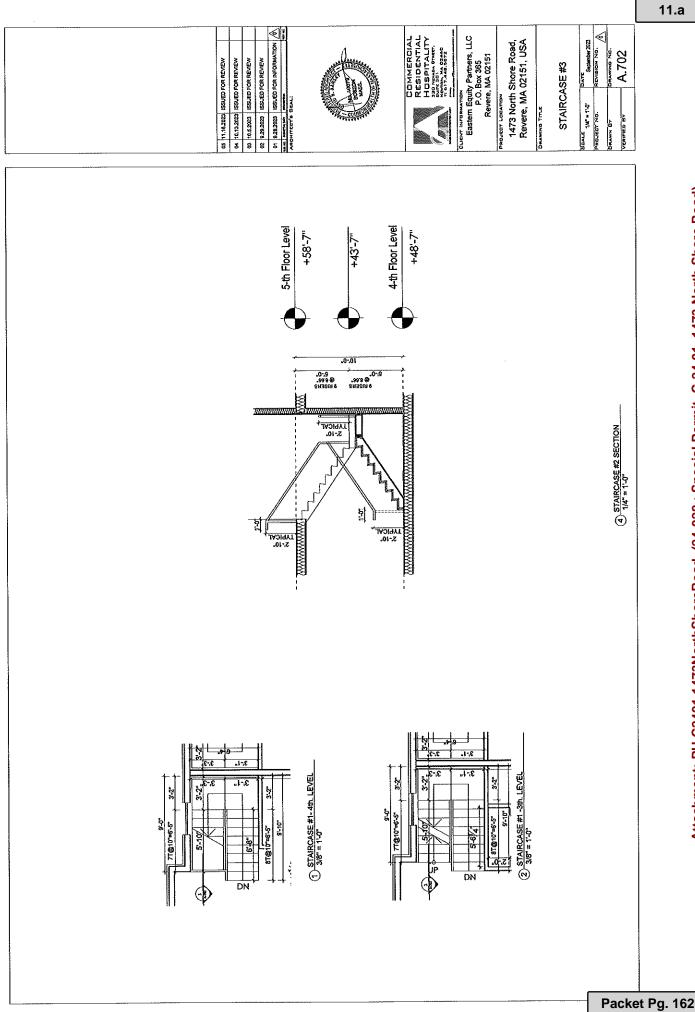


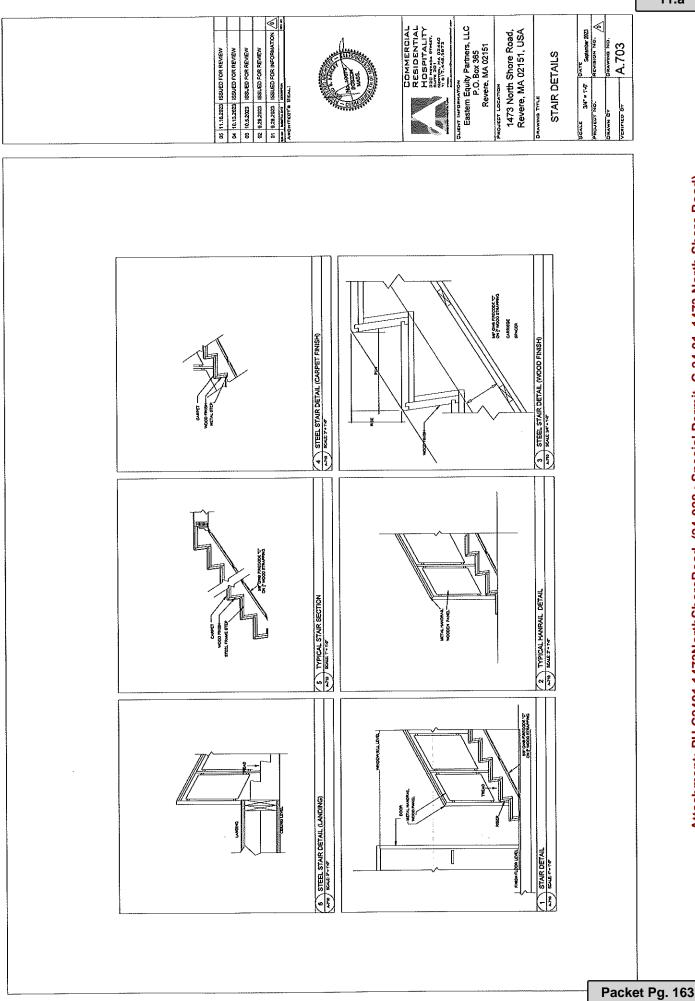
11.a



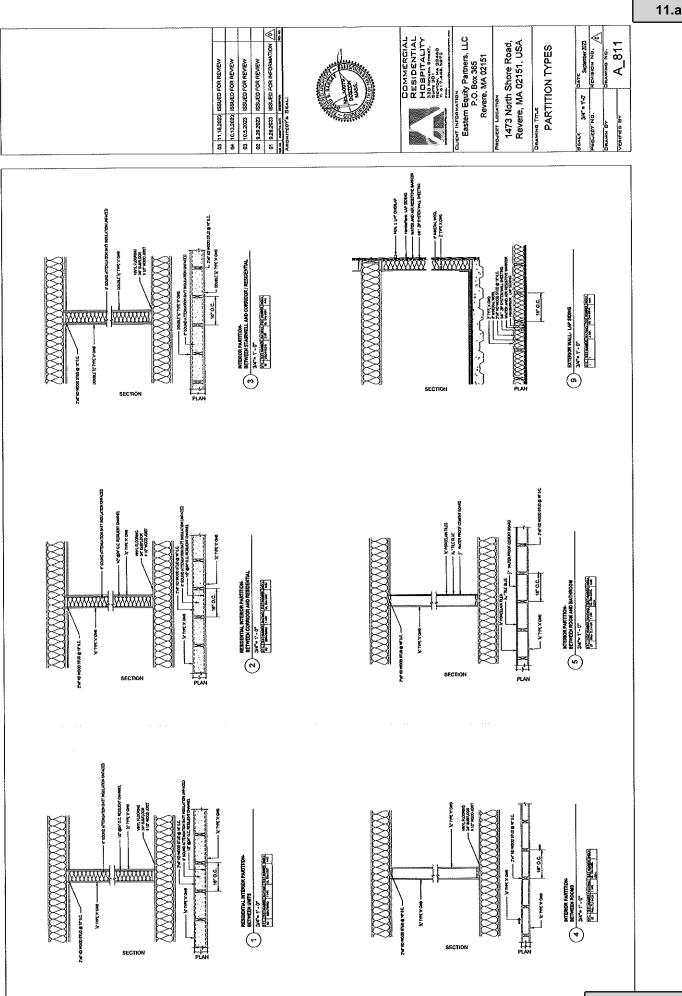


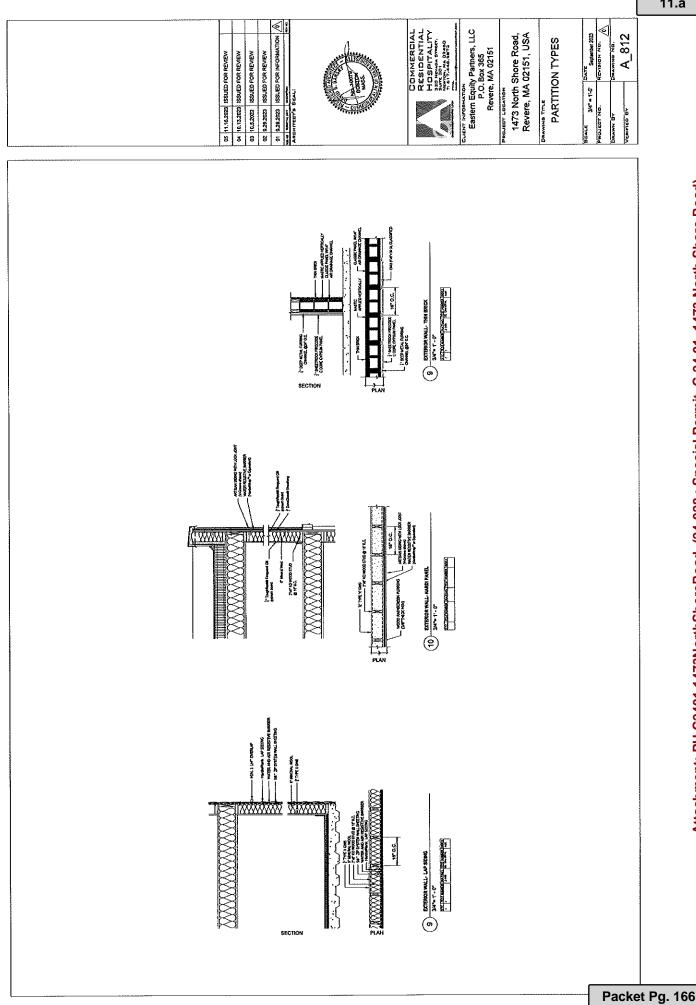


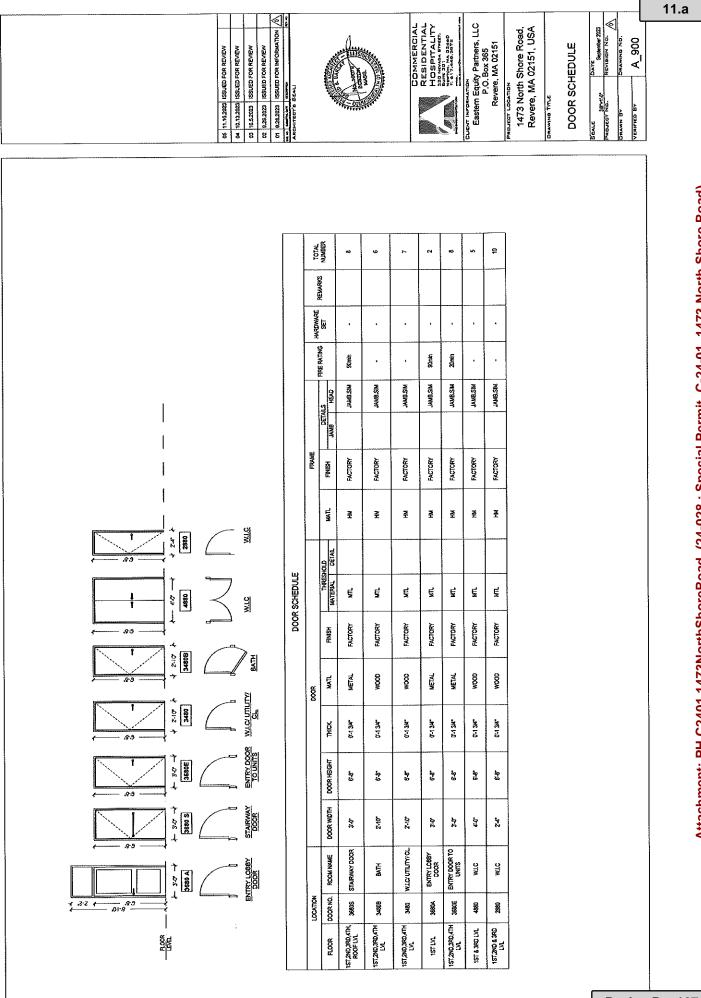





				03 11.16.2023 ISSUED FOR REVIEW 04 0.11.2023 ISSUED FOR REVIEW 05 10.5.2023 ISSUED FOR REVIEW 05 0.255.2023 ISSUED FOR INFORMENTON 01 10.263.2023 ISSUED FOR INFORMATION	ANDHITEOTO SCAL:		※ [은걸음	Eastern For Box 365	Revere, MA 02151 Reverer Looxness 1473 North Shore Road, Revere, MA 02151, USA Daawne The	50Е 34° = 1.4° 0Е 60Е 34° = 1.4° 0Е 610Е 34° = 1.4° 0
				05 11.165 04 10.132 05 10.521 05 10.521 05 10.828 10	ARDHITE			Collect In Case	риоцест 147 780 2 в линиа	
[ŭ	ŝ	¥.	ç.		84				
ANCE	TEST NUMBER INDEX		LT Des U227	ut, Des Lööt	UL Des 12005	4. Dec 1985. A				
FIRE PERFORMANCE	RATING R	Ĕ	ž	ž	ă.	Ě				
ICM. BRINCE	STC TEST NUMBER	C3624-488	1360%z-we8	lisc-arizris	Ru. 111-128	85-11L-788				
ACOUSTICAL	SIC	66 100	8 5 5 5 7 5	NOLLYTIS NULLIOUEDUNTIS	8	B H	aris baard S.C.A.TRON orm home		WEL (2014 O.C. DIE CITASIA ANCE CHAVIEL	
	DESCRIPTION	RESIDENT, MITROR LATITOR. (TITRUS, MITROR AND	REPORTS ANOTHER: REVENSION AND TREASED AND TREASED AND REVENSION AND AND AND AND AND AND AND AND AND AN	 Methods Antificia. Methods Antificia. Methods Antificia. Methods Antificia. Methods Antificial. Methods Antificial.<td>NTERON PATTON NTEREN PATTON NTWERNOOD NTWERNOOD NTWERNOOD NTWERNOOD NTWERNOOD NTWERNOOD NTWERNOOD</td><td>HITBOR MATTERN SETTOR MATTERN SETTOR LEON AND ALCHORN SETTOR LEON AND ALCHORN SETTOR ALCHORN SETTOR ALCHORN SETTOR ALCHORN SETTOR ALCHORN SETTOR ALCHORN SETTOR ALCHORN SETTOR</td><td>Elitipo Multi, Ludis Single Multi, Ludis Single Multi, Ludis Single Multi, Ludis Single Multi-Ludis Single Multi</td><td>PARTING TO CONTRACT OF CONTRAC</td><td>OTTORIA MALL JAME (1985) OTTORIA MALL JAME (1985) STATUS TO TORIS OF TORIS OF TORIS STATUS OF TORIS OF TORIS OF TORIS STATUS OF TORIS OF TORIS OF TORIS STATUS OF TORIS OF TORIS OF TORIS OF TORIS STATUS OF TORIS OF TORIS OF TORIS OF TORIS OF TORIS STATUS OF TORIS OF TORIS OF TORIS OF TORIS OF TORIS STATUS OF TORIS OF TORIS OF TORIS OF TORIS OF TORIS OF TO STATUS OF TORIS OF TORIS OF TORIS OF TORIS OF TO STATUS OF TORIS OF TORIS OF TO STATUS OF TORIS OF TO STATUS OF TO STATUS</td><td></td>	NTERON PATTON NTEREN PATTON NTWERNOOD NTWERNOOD NTWERNOOD NTWERNOOD NTWERNOOD NTWERNOOD NTWERNOOD	HITBOR MATTERN SETTOR MATTERN SETTOR LEON AND ALCHORN SETTOR LEON AND ALCHORN SETTOR ALCHORN SETTOR ALCHORN SETTOR ALCHORN SETTOR ALCHORN SETTOR ALCHORN SETTOR ALCHORN SETTOR	Elitipo Multi, Ludis Single Multi, Ludis Single Multi, Ludis Single Multi, Ludis Single Multi-Ludis Single Multi	PARTING TO CONTRACT OF CONTRAC	OTTORIA MALL JAME (1985) OTTORIA MALL JAME (1985) STATUS TO TORIS OF TORIS OF TORIS STATUS OF TORIS OF TORIS OF TORIS STATUS OF TORIS OF TORIS OF TORIS STATUS OF TORIS OF TORIS OF TORIS OF TORIS STATUS OF TORIS OF TORIS OF TORIS OF TORIS OF TORIS STATUS OF TORIS OF TORIS OF TORIS OF TORIS OF TORIS STATUS OF TORIS OF TORIS OF TORIS OF TORIS OF TORIS OF TO STATUS OF TORIS OF TORIS OF TORIS OF TORIS OF TO STATUS OF TORIS OF TORIS OF TO STATUS OF TORIS OF TO STATUS	
	88	£5,	¥¥	E¥	\$¥	SX		5		
	SETAL.	LIVIN HIN	LINH	STAURMELL CONTRODOR	NOOM NOOM	MTHROOM	AND	INTERIOR	CITEROR MIDUOR	
	CONSTRUCTION DETAIL									
			- + · ·			· · · ·				
		IĬ	I I	1 1		1 1	1 1	ł	1 {	










11.a



11.a

EXHIBIT C

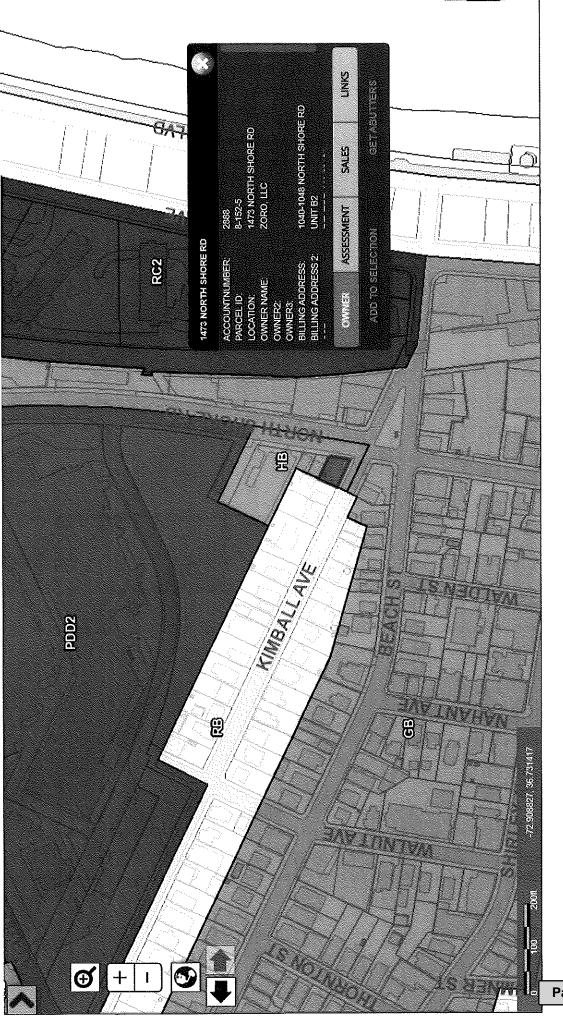
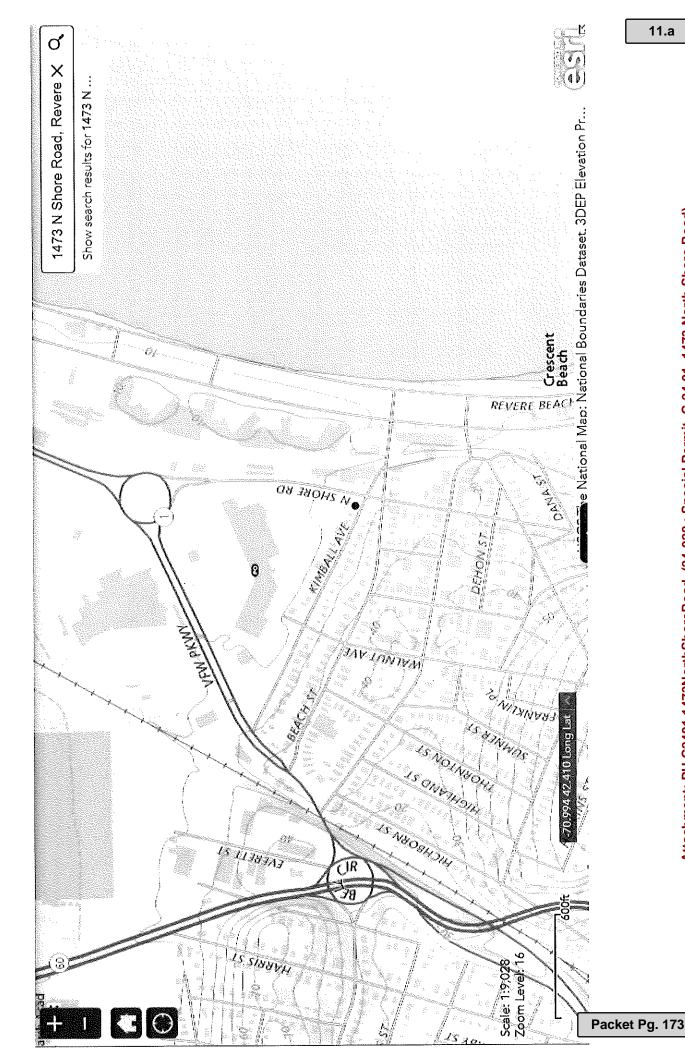


EXHIBIT D



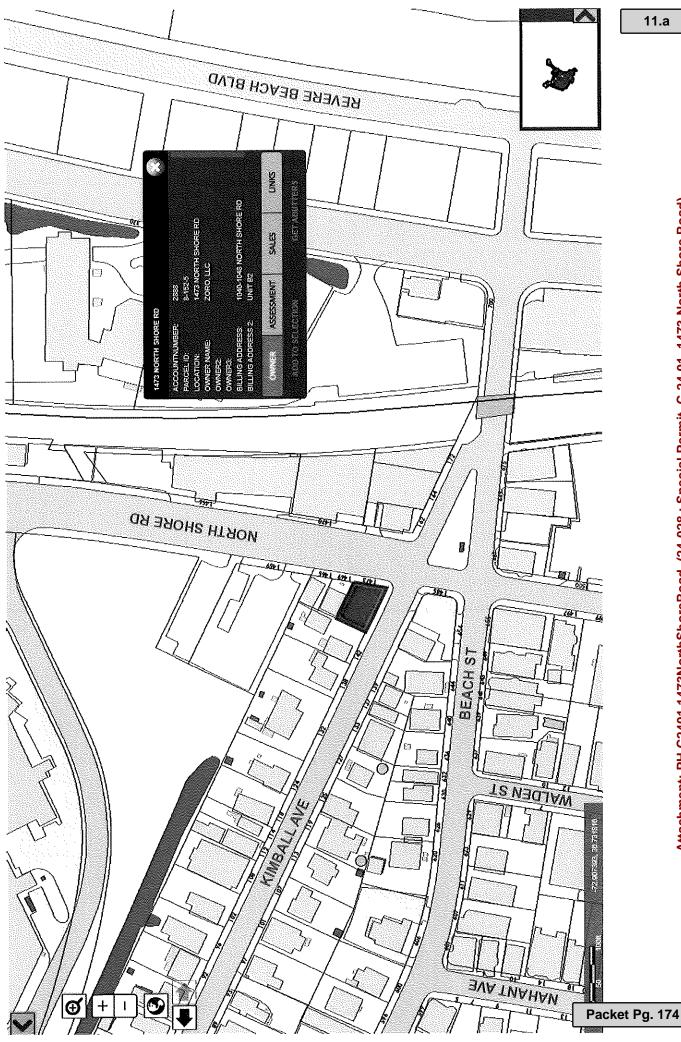



EXHIBIT E








EXHIBIT F

 From:
 fstringi@revere.org

 Sent:
 01/02/2024 - 12:13 PM

 To:
 amelnik@revere.org,lcavagnaro@revere.org,noneil@dambrosiollp.com

 CC:
 Subject: Application Review Comments

CITY OF REVERE APPLICATION REVIEW

City of Revere Site Plan Review Review Comments

From:	Frank Stringi
Date:	January 02, 2024
Application #:	SPR23-000163
Address:	1473 NORTH SHORE RD
Description:	Proposed Multifamily Residential Building
Review Status:	Denied

Thank you for your recent permit application for Proposed Multifamily Residential Building. I have completed my initial review and my comments are listed below, you can view marked up plans on our <u>CLICK HERE TO VIEW YOUR</u> <u>APPLICATION</u>. Please note that you may receive additional comments from other city departments as your application is reviewed. You can follow the progress of your application by clicking on the link to the online portal above and signing into your account.

Reviewer: Frank Stringi, Community Development, Denied

1. This plan has been denied for the following reasons: Even though the applicant has received variance relief from the ZBA, In accordance with Section 17.40.020, the reconstruction and expansion of an existing nonconforming use (residential within the HB District) may only be allowed by special permit of the City Council.

NOTE: If your application is marked "Resubmittal Required", you do not need to submit a new application. Log back into your account and edit either your Registration or Permit as requested in the comments.

Please do not reply to this automated email. All resubmittals should be done using our online portal at <u>www.citizenserve.com/revere</u> re-review. Furnishing the above requested information will help expedite the approval of your application.





212

EXHIBIT G

`

The City of Revere, Massachusetts



City Hall 281 Broadway Revere, MA 02151 (781) 286-8160 (781) 286-8206 FAX

Office of the City Clerk

ё И<u>ч</u>

<u>ح</u>

ľΩ

0

Ashley E. Melnik City Clerk

Application Number: <u>A-23-37</u>

Date: JunuARY 2, 2024

CERTIFICATE

Pursuant to the provisions of Section 11, Chapter 40A of Massachusetts General Law I, Ashley E. Melnik, City Clerk of the City of Revere, Massachusetts hereby certify that twenty days have elapsed since the filing of this decision by the City of Revere Board of Appeals with the Office of the City Clerk and no appeal has been filed, or an appeal has been filed and denied or dismissed.

Attest:

wy) Ashley E. Melni

City Clerk

<u>A-23-38</u>

DECISION OF THE CITY OF REVERE ZONING BOARD OF APPEALS

Date: November 29, 2023

Decision of the City of Revere Zoning Board of Appeals (the "ZBA") on the application of Zoro, LLC, with a principal office address of 1040-1048 North Shore Road, Unit B2, Revere, Massachusetts (the "Applicant") requesting variances of Title 17 of the Revised Ordinances of the City of Revere, specifically to enable the Applicant to construct a four-story residential building (the "Project") on the property known and numbered as 1473 North Shore Road, Revere, Massachusetts (collectively hereinafter the "Parcel" or "Property").

A copy of the Applicant's Plans, Application and supporting documents (A-23-38) have been filed with the ZBA and the City Clerk of the City of Revere and are incorporated and made a part of this decision.

A public hearing was conducted by the ZBA on this application on November 29, 2023. A record of the proceedings of the public hearing has been filed with the City Clerk's Office of the City of Revere and is incorporated and made a part of this decision. The Applicant's hearing presentation and filed documents shall be hereinafter collectively referred to as the "Application."

Following the public hearing, the ZBA made the following findings:

I. INTRODUCTION

- 1. The Applicant requests variance relief in order to construct a four-story residential development on the Parcel. Specifically, the Applicant requests relief from the Revere Zoning Ordinances (the "Zoning Ordinances"), relative to the standards applicable to the Highway Business zoning district, by way of variance to permit construction and utilization of the proposed structure and facilities as follows:
 - a. Reduction in the minimum front yard setback required by § 17.24.010 to two and two-tenths (2.2) feet.
 - b. Reduction in the minimum side yard setback required by § 17.24.010 to three and one-half feet (3.5) feet for its North Side Yard and one-half (0.5) foot for its South Side Yard.
 - c. Reduction in the minimum rear yard setback required by § 17.24.010 to one (1) foot.
 - d. Increase in the maximum allowable Floor Area Ratio permitted by § 17.24.010 to 3.0.

- e. Reduction in the minimum lot area required by § 17.24.010 to two thousand, five hundred and sixty-seven (2,567) square feet.
- f. Reduction in the minimum number of parking spaces required by § 17.28.020 for this Project's residential apartment use to zero (0) parking spaces.
- g. Any such other relief as may be necessary to construct and utilize the Project in accordance with the Application or Plans.

II. UNIQUE CIRCUMSTANCES RELATING TO THE PARCEL

- 2. The Parcel is an approximately two thousand, five hundred and sixty-seven (2,567) square foot, irregularly shaped lot. The lot has a curved corner frontage along Kimball Avenue and North Shore Road, an angled frontage along North Shore Road, and a square shape along its northeastern and northwestern property lines.
- 3. The Parcel currently contains a preexisting, nonconforming residential building constructed around 1900 and appurtenant parking facilities. Due to the age of the existing building on the Parcel, the Parcel is likely to contain contaminated soils and/or hazardous building materials, which will result in special containment and removal measures before the development can proceed.
- 4. The Parcel is also burdened by several complex soil conditions including a high groundwater table, fill soils, fine till soils, and non-uniform subgrade materials, all of which must be remediated and/or removed at great cost in order for development to occur. Specifically, these conditions complicate construction and require special foundation and waterproofing measures so as to ensure the structural integrity of a building on the Property.
- 5. The constrained nature of the lot, coupled with the Parcel's various frontages and uneven property lines, limit the configuration of a building on the Parcel. Accordingly, due to these factors, any building on the lot must be designed in a manner that would maximize lot coverage and limit the provision of parking facilities. Specifically, these factors do not allow for compliance with zoning requirements.

III. THE PROPOSED DEVELOPMENT

- 6. As depicted in the Applicant's Plans, the proposal is to construct a new, modern building containing residential apartments. The proposed residential apartment use conforms with the character of the surrounding area.
- 7. The Project is similar to other residential apartment buildings along North Shore Road and will provide a new building to further the ongoing economic revitalization of the Shirley Avenue neighborhood.

Page 2 of 5 A-23-38, 1473 North Shore Road

8. The Project will demolish the dilapidated structure on the Parcel and replace it with a newly constructed, high-quality building that will encourage economic activity within this walkable area oriented towards the nearby Revere Beach MBTA station.

IV. THE REQUESTED RELIEF WILL NOT CAUSE SUBSTANTIAL DETRIMENT TO THE PUBLIC GOOD OR SUBSTANTIAL DEROGATION OF THE ZONING ORDINANCES

- 9. Without the relief being requested by the Applicant, the dimensional and parking controls currently in place and the constraints of this particular Parcel render construction of the Project nearly impossible, if not entirely unfeasible.
- 10. The Project represents a significant improvement over the Parcel's current condition and is in harmony with neighboring properties.
- 11. The requested dimensional relief and parking relief is reasonable and necessary given the complications associated with the Parcel. As noted above, the Project maximizes lot coverage and minimizes parking facilities due to the constraints of the Parcel. Moreover, the current housing crisis facing the Commonwealth makes development such as this even more necessary.
- 12. The proposed reduction in parking spaces for the residential units is more than sufficient given the Parcel's close proximity to the Revere Beach and Wonderland MBTA stations as well as several MBTA bus lines (110, 117, 411, 119, 116, 424, 426, 439, 441, 442, and 445). The easy access to public transportation makes this a highly accessible property and negates the need to provide the parking spaces required by strict application of the Zoning Ordinances. Furthermore, the Project is not expected to burden the on-street parking of the surrounding neighborhood as the Applicant has agreed to the condition in Paragraph 19(d) hereof: that the Parcel shall be excluded from the City of Revere residential and visitor onstreet permit parking program. As such, the Project will not have an impact on neighborhood traffic and parking.
- 13. As a result of the preceding, the relief requested herein fits within the intent of the Zoning Ordinances and is warranted given the constraints of this property.

V. LITERAL ENFORCEMENT OF THE ZONING ORDINANCES WOULD CAUSE SUBSTANTIAL HARDSHIP TO THE PETITIONER

- 14. The Applicant proposes to make a significant investment in order to complete the Project.
- 15. The Applicant may also incur significant costs in remediating and constructing on the challenging soils of the Parcel. Future sale of the Parcel would be complicated by the presence of such soils, construction upon which may only be possible in conjunction with the relief granted to the Applicant.
- 16. Given the irregular shape, slope, soil, topography and current conditions affecting the Parcel, the Project would not be possible or economically feasible without the requested zoning relief.

Page 3 of 5 A-23-38, 1473 North Shore Road 17. Literal enforcement of these requirements would result in severe financial hardship for the Applicant, making the Project economically unfeasible.

VI. CONCLUSION

- 18. Based on the Applicant's Plans, Application, hearing presentation, and related materials, and after due consideration of the points raised by the opponents and proponents of this project, the Board finds the following:
 - a. The Board finds that the Applicant faces a substantial hardship relating to the shape, topography, soil and current conditions affecting the Parcel.
 - b. The Board finds that said shape, topography, soil and current conditions affecting the Parcel do not generally affect the zoning district in which the Parcel is located.
 - c. The Board finds that a literal enforcement of the provisions of the Zoning Ordinances would create substantial hardship for the Applicant, both financial and otherwise.
 - d. The Board finds that the relief requested by the Applicant will not cause substantial detriment to the public good and will not nullify or substantially derogate from the intent or purposes of the Zoning Ordinances.
 - e. Conversely, the Board finds that granting the relief requested, and thereby enabling the Project to go forward, will substantially *benefit* the public good by providing much-needed housing and economic development in the Shirley Avenue neighborhood, and result in increased property values for the neighborhood.
 - f. The Board finds that granting the variance relief will indeed serve the purposes underlying the enactment of the Revere Zoning Ordinances, including:
 - To encourage housing for persons of all income levels;
 - To conserve the value of land and buildings;
 - To prevent blight and pollution of the environment;
 - To encourage the most appropriate use of land throughout the City; and,
 - To preserve and increase amenities.

See Zoning Ordinances, Section 17.04.010.

- 19. Accordingly, the Board grants each of the above-numerated variances detailed herein, with the following conditions:
 - a. If the rights authorized by the variance are not exercised within one (1) year of the date of the grant of this variance, the rights shall lapse.

Page 4 of 5 A-23-38, 1473 North Shore Road

- 11.a
- b. The variance shall not be valid until the appellant has recorded the variance and the plan at the Suffolk County Registry of Deeds, and submits documents, recording numbers, and dates to the City Clerk and Building Inspector of the City of Revere.
- c. The appellant must receive Site Plan Review approval prior to applying for a Building Permit.
- d. The Parcel shall be excluded from the City of Revere residential and visitor onstreet permit parking program.

Based upon its findings and this discussion, the ZBA took up the Applicant's request for variances from the requirements of the Zoning Ordinances of the City of Revere (A-23-38) to construct and utilize the structure, facilities and appurtenances as proposed in the Applicant's submitted Plans, application, supporting materials, and hearing presentation.

Roll Call: <u>Voting to grant the variance requested</u>: Mr. Limeneh, Mr. Lopes, Mr. Pelton, Mr. O'Brien, and Chairman Tucker.

Voting against granting the variance requested: None.

Recused and absent: None.


VARIANCE GRANTED

Attest:


Ashley E. Melnik Clerk, Zoning Boald of Appeals

Clerk, Zoning Board of Appeals Decision Filed: December 5, 2023

IMPORTANT Any appeal from the decision of the Revere Zoning Board of Appeals can be made only to the court and must be made pursuant to Massachusetts General Laws, Chapter 40A, Section 17, as amended, and must be filed within twenty (20) days after the date of filing of the decision with the City Clerk of the City of Revere.



The City of REVERE, MASSACHUSETTS



8OARD OF ASSESSORS Dana E. Brangiforte John J. Verrengia Mathew M. McGrath

<u>Date: January 2, 20</u> 24	
Property Location: 1473 North Shore R	load
8 Block: 152	5 Parcel:
Property Owner: Zoro LLC	
Is request for special permit or varianc	re? <u>YES</u> <u>NO</u>
If yes than 300Ft is required distance. I distance below.	f no, than please indicate requested
Requested Distance:	
FT	
Fee: \$80.00	

Please make checks payable to City of Revere

Requester Information:

Name: Nancy O'Neil, D'Ambrosio LLP

14 Proctor Avenue Address:

Revere MA, 02151

617-720-5657

Telephone:

281 BROADWAY · REVERE, MA 02151 · 781-286-8170 · FAX 781-286-8388

11.a

					11.6
1500 NORTH SHORE RD	8-143-11A	650 BEACH ST	8-151-1	172 KIMBALL AVE 2A	8-159-1A-2A
STEARNS TERRACE TRUST DICESARE VINCENT TRUSTEE	LUC: 337	KIMBALL, LLC PO Box 365 DEVEDE MA 02151	LUC: 326	REVERE BEACH WATERFRONT REALT 80 GROVE ST HOPKINTON, MA 01748	LUC: 102 Y GROUP, LLC
1605 NORTH SHORE RD REVERE, MA 02151		REVERE, MA 02151		HOPMINION, INA UTAU	
661 BEACH ST	8-143-13	644 BEACH ST	8-151-2	172 KIMBALL AVE 28	8-159-1A-2B
MANAZIL REALTY TRUST	LUC: 111	FABIANO ELENA	LUC: 111	CASPARI MATTHEW	LUC: 102
ESHRAGA AHMED M TRUSTEE		644 BEACH ST		CASNAVE LAUREN	
61-663 BEACH ST		REVERE, MA 02151		172 KIMBALL AVE	
REVERE, MA 02151				UNIT 2B	
				REVERE, MA 02151	
BEACH ST	8-143-14	640 BEACH ST	B-151-3	172 KIMBALL AVE 3A	8-159-1A-3A
CHEA REALTY TRUST	LUC: 337	SOLA JOSE M	LUC: 105	ADAMS CHARLES	LUC: 102
CHEA SOPHEAK TRUSTEE		640 BEACH ST		ADAMS RHONDA	
64 KIMBALL AVE		Revere, MA 02151		172 KIMBALL AVE	
REVERE, MA 02151				UNIT 3A	
			0.454.04	REVERE, MA 02151	0 450 44 25
669 BEACH ST	8-143-15	139 KIMBALL AVE	8-151-31 LUC: 101	172 KIMBALL AVE 3B	8-159-1A-3B
OHARA PROPERTIES THREE LLC	100, 112	BAKKAL AMEUR	101	CARDIN CHRISTINE R	
24 LARCHMONT RD		TAZAGHAGHT FATIMA		GALLAGHER JANIESE L	
MELROSE, MA 02176		139 KIMBALL AVE		56 TANGLEWOOD DR	
		REVERE, MA 02151		NASHUA, NH 03062	
675 BEACH ST	8-143-16	1459 NORTH SHORE RD	8-152-2	172 KIMBALL AVE 4A	8-159-1A-4A
	LUC: 121	IAN REALTY TRUST	LUC: 337	WU WING TEK VENISSE	LUC: 102
RHOUSE2, LLC		DICESARE GAIL TRUSTEE		PANDEY AAYUSH	
301 NEWBURY ST		1605 NORTH SHORE RD		172 KIMBALL AVE	
#313 DANVERS, MA 01923		REVERE, MA 02151		UNIT 4A	
				REVERE, MA 02151	
641 BEACH ST	8-144-10A	1465 NORTH SHORE RD	8-152-3	172 KIMBALL AVE 4B	8-159-1A-4B
GHANA REALTY LLC	LUC: 105	MIRANDA ALEX E	LUC: 101	JERNIGAN DAVID H	200. 102
343 WASHINGTON ST		REYES EMERSON A MIRANDA		DETABLAN DANTE M	
SUITE 201		1465 NORTH SHORE RD		172 KIMBALL AVE	
NEWTON, MA 02458		REVERE, MA 02151		UNIT 4B	
				REVERE, MA 02151	0.450.0
643 BEACH ST	8-144-10B LUC: 105	1469 NORTH SHORE RD	8-152-4 LUC: 104	164 KIMBALL AVE	8-159-2 LUC: 332
SHANA REALTY LLC	100. 103	CHAVARRIA LUISA F LOPERA		CHEA REALTY TRUST	
343 WASHINGTON ST		1469 NORTH SHORE RD		CHEA SOPHEAK TRUSTEE	
SUITE 201		Revere, MA 02151		164 KIMBALL AVE	
NEWTON, MA 02458				REVERE, MA 02151	
649 BEACH ST	8-144-11A	1473 NORTH SHORE RD	8-152-5 LUC: 101	162 KIMBALL AVE	8-159-3 LUC: 101
BEACH 649, LLC	LUC: 105	ZORO, LLC	LOG. 101	PHERMPOONPANICH VINMOLWAN	
P.O. BOX 365		P.O. 8ox 365		JIRAPONGMED AREEYA	
REVERE, MA 02151		REVERE, MA 02151		45 SPRAGUE ST	
				MALDEN, MA 02148	
655 BEACH ST	8-144-11B	142 KIMBALL AVE	8-152-6	1470 NORTH SHORE RD	8-159-4
BEACH NORTH, LLC	LUC: 013	RIVAS NANCY B	LUC: 109	BIG BLUE REALTY, LLC	LUC: 325
P.O. BOX 365		142-144 KIMBALL AVE		152 LYNNWAY	
REVERE, MA 02151		REVERE, MA 02151		SUITE 2B	
				LYNN, MA 01902	
639 BEACH ST	8-144-9	138 KIMBALL AVE	8-152-7	1456 NORTH SHORE RD	8-159-5
620 REACH STREET REALTY TRUCT	LUC: 105	NICKOVIC SRDJAN	LUC: 104	BUDDYS INC	LUC: 332
639 BEACH STREET REALTY TRUST	0	114 SPRINGS RD		1456 NORTH SHORE RD	
EVANOEI INTA TOHOTEC CALVADOD					
EVANGELISTA TRUSTEE SALVADOR	6	BEDFORD, MA 01730		REVERE, MA 02151	

NORTH SHORE REAR RD 8-159-6 LUC: 337

BUDDYS INC 1456 NORTH SHORE RD REVERE, MA 02151

RAILROAD LOCATIO 9-166&168-14

MASS BAY TRANS AUTHORITY 10 PARK PLAZA BOSTON, MA 02116

THIS IS A TRUE & ATTESTED COPY OF THE RECORDS OF THE ASSESSOR'S OFFICE OF THE CITY OF REVERE DATE:

Map PROPERTY LOCATION No Alt No 1473 NOR	Block	Lot	a - -	•	1 of3	CÞ	CARD	Revere	-		425,5000	425,500
OCA			Lotz	Z	2>1	;		シャント			425.500/	425.500
ON NO			IN PROCESS APPRAISAL		SUMMARY				ASSE		425,500/	425,500
	Direction/Street/City	City	Use Code Land	Size Building Valu		Yard Items : : Land Value		I	Content of Content of Content	Jser Act		, i
OWNERSHIP	NORTH SHORE RD, REVERE	ERE	101	0.061	190,500:	400	234,600	425,500 NW CORKI	NEALL AV	8/152/5/		
Q. 1. 2000 1. 0	Chit #:									GIS Ref		
OWNER 1. ZURU, LLU							-			10-0-0		
Owner 3:			Total Card	0.061	190,500	1	234,600		Entered Lot Size	CID Kel		*1. 1 1 1
Street 1: P.O. Box 365		-	Total Parcel	0.061	190,500		234,600	19. 2	-Total Land: 2636	Insn Date	T	Datriot
Street 2:			Source: Market Adj Cost	Adj Cost	Total Value p	Total Value per SQ unit /Card:	391.53	/Parcel: 391.53 Land	Land Unit Type: SF	08/22/23	` ₹ T	Properties Inc.
Twn/City: REVERE			PREVIOUS ASSESSMENT	SSMENT				Parcel ID 8-152-5		100001	USER DEFINED	FINED
	Cntry Own	Own Occ:	Tax Yr Use Cat	1.	Yrd Items Land Size	ze Land Value Total Value	Total Value - Ass		S Date		Prior Id # 1: RC	1: RC
Postal: 02151	Type	لو	101	121			425,500	425,500 Year End Roll	12/26/2023	DDINT	Prior Id # 2:	2:
PREVIOUS OWNER			101	190,500	400	.061 234,600	425,500	425,500 Year End Roll		Date: Time	1	3:
Owner 1: OKEEFE - CLAIRE M	RE M		ē	171,500			376,800	Year end			- i l	
Owner 2: C/O THOMAS M BROWN -	BROWN -		<u>ک</u>	171,500			376,800	Year End Roll		קך	÷-	
Street 1: 91 WILLOWDEAN AVE	I AVE		5	117,500		•	313,500	Year End Roll	,		<u> </u>	÷
ROXBURY				006,717		.061 195,500	313,500	Year End Roll	11/9/2021	1	1	÷ .
StProv MA	Cutry		10 10	109,300	1		281,900	281,900 patch	8/19/2020	70:001 07/07/11	0:07 FIIOFIG # 2:	
12 FOSTI 02 132				TION		V DIOTOIOU			FOC - FIC			
NARRATIVE DESCRIPTION	lon		SALES INFORMATION	9-01					PAI ACCI.	2888	ASK Map:	2.2
This parcel contains .061 Acres of land mainly classified as	res of land mainly clas	ssified as		E Ret	I ype Uate	Uate - Sale Code	Sale		Notes		Fact Dist	st
ONE FAM with a OLD STYLE Building built about 1900, having	E Building built about	1900, having	UNCETE , ULAINE	9-0-6	312/12023			U NO NO	*		Reval Dist	st
primarily ALUMINUM Exteric	Ar and 1087 Square Fe	set, with 1	NIACANNIC	20-120	1/1/1200							Year:
UIII, I Dall, U 3/4 Dall, I Halibari, D Kooms, and 3 Dorms.	aliteath, 6 Kooms, and	1 3 BOIMS.					•				LandReason:	son:
OTHER ASSESSMENTS	0										BldReason:	son:
Code Descrip/No	Amount Service Com Int	.Com Int									CivilDistrict	븅
											S S Ratio:	0
		•										
			BUILDING PERMITS	TS					ACTIVITY INFORMATION	NATION		
	<u> </u>			Descrip	S	Last Visit № Fed Code F. Descrip	de F. Descrip	- Comment			EBy L	Name
CERTY FACTORS			5/18/2009 6945	GEN'L RE	00 C	8/5/2009	turner.	REPLACE WOOD STAIR	~		336 MATT MCGRATH	GRATH
LICEN CODE DESCRIPTION		-Lode Description	12/29/2006 4863	ROOF				REROOF		_		GRATH
	Waler			;					11/1/2007 PERMIT		197 MIKE CASSIDY	SiDY
0.	Sewer								10/17/2007 No change			S
- U	Electri						-	and the second	6/19/2007 INSPECTED		294 DENNIS M	
Census:	Exmpt								3/3/2006 MEASURED			DN
						100 (11,000), 20 (2000), 20 (2000), 20 (2000), 20 (2000), 20 (2000), 20 (2000), 20 (2000), 20 (2000), 20 (2000), 20 (2000), 20 (2000), 20 (2000), 20 (2000), 20 (2000), 20 (2000), 20 (2000), 20 (2000), 20 (2000), 20 (2000), 20 (2000), 20 (2000), 20 (2000), 20 (2000), 20 (2000), 20 (2000), 20 (2000), 20 (2000), 20 (2000), 20 (2000), 20 (2000), 20 (2000), 20 (2000), 20 (2000), 20 (2000), 20 (2000), 20 (2000), 20 (2000), 20 (2000), 20 (2000), 20 (2000), 20 (2000), 20 (2000), 20 (2000), 20 (2000), 20 (2000), 20 (2000), 20 (2000), 20 (2000), 20 (2000), 20 (2000), 20 (2000), 20 (2000), 20 (2000), 20 (2000), 20 (2000), 20 (2000), 20 (2000), 20 (2000), 20 (2000), 20 (2000), 20 (2000), 20 (2000), 20 (2000), 20 (2000), 20 (2000), 20 (2000), 20 (2000), 20 (2000), 20 (2000), 20 (2000), 20 (2000), 20 (2000), 20 (2000), 20 (2000), 20 (2000), 20 (2000), 20 (2000), 20 (2000), 20 (2000), 20 (2000), 20 (2000), 20 (2000), 20 (2000), 20 (2000), 20 (2000), 20 (2000), 20 (2000), 20 (2000), 20 (2000), 20 (2000), 20 (2000), 20 (2000), 20 (2000), 20 (2000), 20 (2000), 20 (2000), 20 (2000), 20 (2000), 20 (2000), 20 (2000), 20 (2000), 20 (2000), 20 (2000), 20 (2000), 20 (2000), 20 (2000), 20 (2000), 20 (2000), 20 (2000), 20 (2000), 20 (2000), 20 (2000), 20 (2000), 20 (2000), 20 (2000), 20 (2000), 20 (2000), 20 (2000), 20 (2000), 20 (2000), 20 (2000), 20 (2000), 20 (2000), 20 (2000), 20 (2000), 20 (2000), 20 (2000), 20 (2000), 20 (2000), 20 (2000), 20 (2000), 20 (2000), 20 (2000), 20 (2000), 20 (2000), 20 (2000), 20 (2000), 20 (2000), 20 (2000), 20 (2000), 20 (2000), 20 (2000), 20 (2000), 20 (2000), 20 (2000), 20 (2000), 20 (2000), 20 (2000), 20 (2000), 20 (2000), 20 (2000), 20 (2000), 20 (2000), 20 (2000), 20 (2000), 20 (2000), 20 (2000), 20 (2000), 20 (2000), 20 (2000), 20 (2000), 20 (2000), 20 (2000), 20 (2000), 20 (2000), 20 (2000), 20 (2000), 20 (2000), 20 (2000), 20 (2000), 20 (2000), 20 (2000), 20 (2000), 20 (2000), 20 (2000), 20 (2000), 20 (2000), 20 (2000), 20 (2000), 20 (2000), 20 (2000), 20 (2000), 20 (2000), 20 (2000), 20 (20		And a second	11/24/2005 INFO AT DOOR	DOR	427 DEREK	
	2000 10					· · · · · · · · · · · · · · · · · · ·			11/22/2004 Change - H		114 SM	
- + 22 22 - + 22	Ollecti								12/6/2001 Change - H		AH	
I AND SECTION (First	7 lines only/			_					Sign: VERFICATIO	VERFICATION OF VISIT NOT DATA	4	
	No of Inde To Depth (-1		LT. Base	、 finit 。 た	Neigh	1 Neigh			Aft			
Code Section Fact NU	PriceUnits Unit Type	nuir i Abe	2.0	Price	had height influ		7 IWI	% Inti 3 % Value	Class % Land	Code Fact Use Value	alue Notes	83
101 ONE FAM	2636 Sq	Sq Feet SITE	1.0	സ	11.87 4 1.00			23	321 0	234	234,600	
				1								
	•		•									
Pa										·		
ick										and a manufacture statement to a state that base to a statement of the sta	and a state of the	
et				****					· · · · · · · · · · · · · · · · · · ·			
Pg												(
T AC/HA:10.06051	©Total SE/SM-12636	2636	Parcel 111C-1101 ONF FAM	ONE FAM	Prime NR Desci A	Joër 4		.T.	221 621 Col Cradit	: Total	23A 600	11.
غ ا						t Acon					201,000	a
	Attac	chment: P	Attachment: PH.C2401.1473NorthShoreRo	NorthShor	ad	-028 : Spec	ial Permit	, C-24-01, 14/3	(24-028 : Special Permit, C-24-01, 1473 North Shore Road)	d)		

	3		- -]			#Units1	HB TO			BMT 25								14				SUB AREA DETAIL	de Description Area - SQ Rate - AV Undepr Value Sub % Description Area - SQ Rate - AV Undepr Value Sub % Descrip	Sale Price Int. Fills FLU <	3/4 STORY 394 221.990	ENCL PRCH 171 30.020	:			Net Sketched Area 1,881	221.99 Size Ad 1086.75 Gross Area 2012 FinArea 1087	IMAGE		Vear Color	PARCEL ID 6-152-5	Appr Value Jood Fact Juris, Value 5,500 Pactors 2,500	00 7									
COMMENTS							FR BR FB	Other				Totals RMs 6 BRs 3 Baths 1		REMODELING RES BREAKDOWN			38.1% Addutoris.	%	۱Q	Electric	Heating:	41.48% General 6	COMPARABLE SALES	Rate Parcel ID Typ Date						Wtav\$/SQ: AvRate: Ind.Val	Juris. Factor Before Deptr 221.99	0 Val/Su Net	Final Total: 190500 Val/Su SzAd 175.29	Serial #		NBFa	8.50 T 40 101	- - - - - - - - - - - - - - - - - - -	• • •				•	· · ·		·
EATURES	A Bath 1 Rating: FAIR A Bath: Rating:	3/4 Bath:		A HRth: Ratin:	% OthrEix 1 Rating FAIR	OTHER FEATURES	Ktts: 1 Rating: FAIR	A Kits: Rating:	3,635	WSFlue: Rating:	CONDO INFORMATION	Location:	Total Units:	Floor	% UMI		air-Avg		Economic: L - LOCATN	Special:		ta !		1004	T	Adi S/SC: 221.995	Other Features: 47750	Grade Factor: 1.00	NBHD Int: 1.00000000			B I	Depreciated Total: 190480	Modelt		SizeDim Qual Con Year Unit Price D/S Dep LUC Fact	X			•						
EXTERIOR INFORMATION	Type: 15 - 0LD STYLE Sty Htt 11 - 1.75 STORIES			Drime Walf 3 . At I IMINI IM	1	Roof Struct 1 - GABLE	•		View/Desir	GENERAL INFORMATION	Grade: C - AVERAGE			Junsdict: Fact.	Const Mod:	Lump Sum Adf.	INTERIOR INFORMATION		Prim Int Wal 2 - PLASTER				12 - CONCRETE				Insulation: 2 - TYPICAL				100	NO	% Com Wal % Sprinkled	MOBILE HOME Make:	SPEC FEATURES/YARD ITEMS	5	2 SHED/FR D Y 1 8X10		X 		F	Pa	cke	et l	, , , , ,	

Ashley Melnik

From:	fstringi@revere.org
Sent:	Wednesday, February 7, 2024 11:18 AM
To:	Ashley Melnik; Louis Cavagnaro; noneil@dambrosiollp.com
Subject:	Application Review Comments
Follow Up Flag:	Follow up
Flag Status:	Flagged

CITY OF REVERE APPLICATION REVIEW

City of Revere Site Plan Review Review Comments

From:	Frank Stringi
Date:	February 07, 2024
Application #:	SPR23-000163
Address:	1473 NORTH SHORE RD
Description:	Proposed Multifamily Residential Building
Review Status:	Pending

Please be advised that the following findings and conditions have been made with respect to the special permit request for 11 redidential units at 1473 North Shore Road:.

Reviewer: Frank Stringi, Community Development

- 1. A sewer connection and water connection permit must be obtained from the DPW for all new construction. The City Engineer and DPW Superintendent must review and approve the proposed sewer service and water service plan as well as storm water management plan and erosion control plan..
- 2. The plans must be reviewed and approved by the Fire Dept.
- Hydrant flow tests shall be conducted to determine the adequacy of both domestic and fire flow and for the proper sizing of domestic and fire flow service lines to the proposed project. Plans for the location of additional hydrants shall be approved by the Revere Fire Dept.
- 4. The project proponent must pay a sewer mitigation fee, which is based on 10 times 110 gallons/bedroom times \$1.30/gallon. Based on the proposed 8 additional bedrooms, the sewer mitigation fee shall be \$\$11,440. The sewer mitigation fee shall be utilized to remove inflow and infiltration from entering the sewer system and shall be paid to the City of Revere in two installments, 50% prior to issuance of building permit and 50% prior to issuance of occupancy permit.
- Concrete sidewalks with granite curbing shall be installed along the full frontage of the property and two street trees (minimum caliper of 2 1/2") shall be planted along the North Shore Road frontage.
- 6. All existing drains, water lines and sewer lines within the site shall be abandoned and shall be capped at the main and removed.

Attachment: Conditions.C2401.1473NorthShoreRoad(24-028:Special Permit, C-24-01, 1473 North Shore Road)

- 7. The building design and materials plan as well as the landscaping and streetscape plan shall be approved by the Site Plan Review Committee.
- 8. All rooftop mechanical units shall be set back from building's perimeter in a manner that limits visibility from the street level and include acoustical mitigation and/or noise baffle devises.
- 9. The developer shall establish a Transportation Demand Management (TDM) Program for the proposed project to be approved by the Site Plan Review Committee. The elements of the TDM program shall include: (a) off street parking shall be limited by leasehold agreements with tenants to the number of off-street parking spaces approved with the project (note that this development shall not be eligible for residential parking stickers); (b) Prior to leasing, building management will commit to exploring available T-pass programs for residents without vehicles; (c) the project shall provide for bicycle parking at no additional charge to the tenants.
- 10. In accordance with Chapter 17.47, the Capital Improvement Trust Fund is applicable to this project. Under the Community Improvement Trust Fund, the developer must contribute 3% of the cost of construction above and beyond what is allowed as of right towards the fund, which must be spent exclusively towards capital improvement projects within the impacted area. For the purpose of the special permit, 3% of the construction costs shall be based on the increased density of the project as a result of the FAR of 3. Therefore, the CIT fee for this development is calculated at \$31, 428.

NOTE: If your application is marked "Resubmittal Required", you do not need to submit a new application. Log back into your account and edit either your Registration or Permit as requested in the comments.

Please do not reply to this automated email. All resubmittals should be done using our online portal at <u>www.citizenserve.com/revere</u> re-review. Furnishing the above requested information will help expedite the approval of your application.

×	·

AN ORDINANCE FURTHER AMENDING TITLE 17, ZONING: REVERE FAMILY HOME-BASED CHILDCARE ZONING ORDINANCE

SECTION 1. Title 17, Chapter 17.08, Section 17.08.150 of the revised ordinances of the City of Revere is hereby amended by removing this section in its entirety.

SECTION 2. Title 17, Chapter 17.08.146 of the revised ordinances of the City of Revere is hereby created by inserting the following new section:

17.08.146 - Cellar

"Cellar" means a story, partly or entirely underground, having more than one-half of its clear height below the average level of the finished outside grade of the lot.

(C.O.83-3 § 17-2(B)(12))

SECTION 3. Title 17, Chapter 17.08, Section 17.08.195 of the revised ordinances of the City of Revere is hereby amended by removing this section in its entirety.

SECTION 4. Title 17, Chapter 17.08, Section 17.08.150 of the revised ordinances of the City of Revere is hereby created by inserting the following new section:

17.08.150 - Child care center.

"Child care center" means any facility operated on a regular basis by an entity licensed by the Massachusetts Department of Early Education and Care under M.G.L c. 15D, § 1A, which may be known as a child nursery, nursery school, kindergarten, child play school, progressive school, child development center, or preschool, or known under any other name, which receives children not of common parentage under 7 years of age, or under 16 years of age if those children have special needs, for nonresidential custody and care during part or all of the day separate from their parents.

Child care center shall not include: any part of a public school system; any part of a private, organized educational system, unless the services of that system are primarily limited to kindergarten, nursery or related preschool services; a Sunday school conducted by a religious institution; a facility operated by a religious organization in which children are cared for during short periods of time while persons responsible for the children are attending religious services; a family child care home; an informal cooperative arrangement among neighbors or relatives; or the occasional care of children with or without compensation.

(C.O.93-30 § 2)

SECTION 5. Title 17, Chapter 17.08, Section 17.08.151 of the revised ordinances of the City of Revere is hereby created by inserting the following new section:

17.08.151- Child care center, Large Group and School Age Child Care

"Large Group and School Age Child Care" means any program that receives on a regular basis more than ten children who are unrelated to their caregivers and are younger than 14 years old, or 16 years, if such children have special needs, during all or part of the day for non-residential care and education outside their own homes. Such programs shall include, but not be limited to, those commonly known as child care centers, day care centers, preschools, nursery schools, child development programs, school age child care programs and before and after school programs, regardless of their location. Such programs shall not include any part of a public school system; any part of a private organized educational system, unless the services of such a system are primarily limited to kindergarten, nursery or related pre-school services; any part of a program operated by an organized educational system for the children enrolled in that particular system, unless the services of such system are primarily limited to a school age child care program; Sunday schools or classes for religious instruction conducted by a religious institution; a facility operated by a religious organization where children are cared for during short periods of time while persons responsible for such children are attending religious services; an informal cooperative arrangement among neighbors or relatives; or the occasional care of children with or without compensation therefore.

SECTION 6. Title 17, Chapter 17.08, Section 17.08.152 of the revised ordinances of the City of Revere is hereby created by inserting the following new section:

17.08.152 - Child care center, Small Group and School Age Child Care

"Small Group and School Age Child Care" means any program that receives on a regular basis ten or fewer children who are unrelated to their caregivers and are younger than 14 years old, or 16 years, if such children have special needs, during all or part of the day for non-residential care and education outside their own homes, when such services are not provided in a private residence. Such programs shall include, but not be limited to, those commonly known as child care centers, preschools, nursery schools, child development programs, school age child care programs and before and after school programs. Such programs shall not include any part of a public school system; any part of a private organized educational system, unless the services of such a system are primarily limited to kindergarten, nursery or related pre-school services; a Sunday school conducted by a religious institution; a facility operated by a religious organization where children are cared for during short periods of time while persons responsible for such children are attending religious services; a family child care home; an informal cooperative arrangement among neighbors or relatives; or the occasional care of children with or without compensation therefore.

SECTION 7. Title 17, Chapter 17.08, Section 17.08.275 of the revised ordinances of the City of Revere is hereby amended by removing this section in its entirety and inserting the following new section:

17.08.275 - Family child care home.

"Family child care home" means any private residence which is licensed by the Massachusetts Department of Early Childhood Education and Care and which, on a regular basis, receives for temporary custody and care during part or all of the day, children under 7 years of age, or children under 16 years of age if those children have special needs, and receives for temporary custody and care for a limited number of hours children of school age under regulations adopted by the board. The total number of children under 16 in a family child care home shall not exceed 6, including participating children living in the residence. Family child care home shall not mean a private residence used for an informal cooperative arrangement among neighbors or relatives, or the occasional care of children with or without compensation.

(C.O.03-298 § 3)

Attachment: Home-Based Childcare Amendments (24-022 : Home-Based Childcare Zoning Ordinance)

SECTION 8. Title 17, Chapter 17.08, Section 17.08.276 of the revised ordinances of the City of Revere is

ZONIN	G DIS	FRICT																
USE	RA	RA1	RB	RB1	RC	RC1	RC2	RC3	PDD1	PDD2	NB	GB	GB1	СВ	HB	TED	LI	IP
A. RES	IDENT	TAL U	SES:															
Child care cente r	yes*	yes*	yes*	yes*	yes*	yes*	yes*	yes*	yes*	yes*	yes*	yes*	yes*	yes*	yes*	yes*	yes*	yes
Family child care home	yes	yes	yes	yes	yes	yes	yes	yes	yes	yes	yes	yes	yes	yes	no	no	no	no
Large family child care home	yes	yes	yes	yes	yes	yes	yes	yes	yes	yes	yes	yes	yes	yes	no	no	no	no

hereby created;

17.08.276 - Family child care home, Large

"Large family child care home" means any private residence which is licensed by the Massachusetts Department of Early Childhood Education and Care and which, on a regular basis, receives for temporary custody and care during part, or all of the day, children under 7 years of age, or children under 16 years of age if such children have special needs, and receives for temporary custody and care for a limited number of hours children of school age under regulations promulgated by the board, but the number of children under the age of 16 in a large family child care home shall not exceed 10, including participating children living in the residence. A large family child care home shall have at least 1 approved assistant when the total number of children participating in child care exceeds 6. Large family child care home shall not mean a private residence used for an informal cooperative arrangement among neighbors or relatives, or the occasional care of children with or without compensation.

SECTION 9. Title 17, Chapter 17.08, Section 17.08.277 of the revised ordinances of the City of Revere is hereby created;

17.08.277 - Family child care system.

"Family child care system" means a person who, through contractual arrangement, provides to family child care homes, which have been approved as members of that system, central administrative functions including, but not limited to: training of operators of family child care homes; technical assistance and consultation to operators of family child care homes; inspection, supervision, monitoring and evaluation of family child care homes; referral of children to available family child care homes; and referral of children to available health and social services. Family child care system shall not mean a placement agency or a child care center.

SECTION 10. Title 17, Chapter 17.16, Section 17.16.040 of the revised ordinances of the City of Revere is hereby amended by removing the rows between "A. RESIDENTIAL USES" and "B. INSTITUTIONAL (EXCEPTING PRISONS AND UTILITY USES)" in their entirety and inserting the following new rows:

12.a

SECTION 11. 4 Title 17, Chapter 17.16, Section 17.16.080 of the revised ordinances of the City of Revere is hereby amended by removing this section in its entirety and inserting the following new section:

17.16.080 - Child Care Center.

A child care center may be allowed in the RA, RA1, RB, RB1, RC, RC1, RC2, RC3, NB, GB, GBI, HB, TED, CB, LI, IP, PDD1 and PDD2 districts in conformance with the following criteria:

A. A child care center shall comply in all respects with the standards for licensure and approval in accordance with Regulation 102 CMF 7.00 of the Office for Children.

B. A child care center located in a residential district shall have outdoor play areas which are fenced on all sides and include screening where such areas abut a residential use. Minimum screening for outdoor play areas which abut a residential use shall include an appropriate landscaping screen and/or stockade fencing.

A child care center located in commercial or industrial districts which have outdoor play areas, shall provide fencing and screening on all sides. Screening areas shall include a five foot landscaped buffer zone where such play areas abut a commercial or industrial district or use.

C. If the child care center is located within a residential district, there shall be no parking allowed within the front yard. If the day nursery is located in a residential structure and/or district, the facility must provide one off-street parking space per two hundred gross square feet of nursery space in addition to the residential requirements.

D. If the child care center is located in a commercial structure and/or district, the facility will be required to provide one off-street parking space per two hundred gross square feet of nursery space in addition to the commercial parking requirements.

E. No swimming pools located on the premises of a family child care home will be allowed unless they comply with all applicable requirements and standards established in 17.24.170 - swimming pool enclosures and 606 CMR 7.00

SECTION 12. Title 17, Chapter 17.16, Section 17.16.085 of the revised ordinances of the City of Revere is hereby amended by removing this section in its entirety and inserting the following new section:

17.16.085 - Family child care home.

A family child care home may be allowed in the RA, RA1, RB, RB1, RC, RC1, RC2, RC3, NB, GB, GB1, CB, PDD1 and PDD2 districts in conformance with the following minimum criteria:

A. Separation between family child care homes. Within a residential district, no other large family child care home shall be located and operating within the same building of an existing large family child-care home or child care center.

B. No swimming pools located on the premises of a family child care home will be allowed unless they comply with all applicable requirements and standards established in 17.24.170 - swimming pool enclosures and 606 CMR 7.00

C. A family child care home shall register as a business with the city clerk's office.

SECTION 13. Title 17, Chapter 17.26, Section 17.26.040(T) of the revised ordinances of the City of Revere is hereby amended by removing this subsection in its entirety and inserting the following new subsection:

T. Religious facility; public or private lodge or club; child care center or elderly care center; family child care home; nursing or convalescent home; public, private or nonprofit school; community or adult education center; and other similar uses and facilities.

SECTION 14. Title 17, Chapter 17.28, Section 17.28.020 of the revised ordinances of the City of Revere is hereby amended by removing the row "Day nursery" in its entirety and inserting the following new row in its place:

Use	Minimum Parking Spaces ^(A)	Minimum Loading Bay	Minimum Loading Space
Institutional and utility			
uses:			
child care center	1 per 200 GSF of child	0	0
	care center area		

SECTION 15. Title 17, Chapter 17.28, Section 17.28.020(Notes)(A) of the revised ordinances of the City of Revere is hereby amended by removing subsection (A) of Notes and inserting in place thereof the following new note:

(A) In the CB district, commercial parking requirements established by this table shall not apply. In the CB district, parking requirements shall be one space for every one thousand two hundred square feet of commercial space. This requirement shall apply to new construction only. Parking requirements associated with developments in the RC, RC1, RC2, NB, CB, GB, HB, IP, LI and TED districts shall be in accordance with the provisions set forth in this title. However, parking lots separate from the lot accommodating the principal use in the RC, RC1, GB, NB, CB, HB, IP and TED districts, but in common ownership, shall be allowed, provided that the lots are within one hundred feet of the building's principal entrance which fronts on a public right-of-way. Parking lots separate from the lot accommodating the principal use in the RC2 district, shall be allowed, provided that the lots are within three hundred feet of the building's principal entrance which fronts on a public right-of-way. The determination of the distance from the principal entrance of the building to the potential parking lot shall be the responsibility of the building inspector, who shall apply the distance criteria in a straight-line method. An agreement shall be recorded dedicating the parcel to parking use for the reasonable life of the building.

SECTION 16. Title 17, Chapter 17.44, Section 17.44.020 of the revised ordinances of the City of Revere is hereby amended by removing this section in its entirety and inserting the following new section:

17.44.020 - Permitted occupations.

Home occupations shall be limited to the following and similar uses:

- A. Artists, sculptors and photographers;
- B. Authors and composers;
- C. Dressmakers, seamstresses and tailors;
- D. Family child care home or babysitting for not more than six (6) children at a time;
- E. Large family child care home or babysitting for not more than ten (10) children at a time;
- F. Telephone soliciting and mailing services;
- G. Home crafts such as model making, rug weaving, jewelry making and woodworking;

12.a

H. Office facility of a salesperson, sales representative or manufacturer's representative, provided that no retail or wholesale transactions are made on the premises, other than by telephone;

I. Office facility of an architect, broker, dentist, physician, engineer, insurance agent, land surveyor, lawyer, musician or real estate agent;

J. School of special education or tutored whose class size does not exceed four pupils at any given time.

AN ORDINANCE AMENDING THE TERM OF THE SUPERINTENDENT OF PUBLIC WORKS OF THE CITY OF REVERE

Be it ordained by the City of Revere as follows:

<u>Section 1.</u> Section 2.63.020 of the Revised Ordinances of the City of Revere is hereby amended by removing the word "five" and inserting in place thereof the word "three."



City of Revere Chief Financial Officer/City Auditor

281 Broadway Revere, MA 02151 Tel: (781) 286-8131

Richard Viscay CFO/City Auditor

February 21, 2024

Anthony Cogliandro, City Council President Revere City Hall 281 Broadway Revere, MA 02151

Dear Council President Cogliandro,

In 2022, the City Council voted to adopt MGL Chapter 40, section 5B to establish a special purpose stabilization fund for the purpose of funding any debt service related to the construction of the new Revere High School. By earmarking a percentage of free cash and/or other dedicated revenue streams, this fund will help offset the cost of the debt service needed to construct the new high school.

With the recent certification of over \$3 million in free cash, I am requesting a transfer of \$366,597, or ten percent, into the RHS Stabilization Fund.

I will be available at the next Council meeting to answer any questions.

Best regards,

Richard Viscay CFO/ City Auditor

Cc

Patrick Keefe, Mayor Assunta Newton, Assistant Budget Director



City of Revere Chief Financial Officer/City Auditor

281 Broadway Revere, MA 02151 Tel: (781) 286-8131

Richard Viscay CFO/City Auditor

	MEMORANDUM
To:	Mayor Patrick Keefe
From:	Richard Viscay
Cc:	Assunta Newton, Assistant Budget Director
Date:	February 21, 2024
RE:	Verification of Available Funds for Authorization and Transfer

The attached request asks that funds be transferred as follows:

FROM:	General Fund Free Cash (01	9909-596000)	\$366,597
	Available Balance:	\$3,665,974	
TO:	High School Stabilization Fr	und (84-104000)	\$366,597
	Current Balance:	0.00	

Based on the amount available as of February 21, 2024, there are sufficient funds to support such a transfer.

Account verified by Reviewed by

For Audit Use Only:

CO#_____ DATE_____ ENTRIES MADE BY____



City of Revere CFO/City Auditor/Budget Director

281 Broadway Revere, MA 02151 Tel: (781) 286-8131

Richard Viscay CFO/City Auditor/Budget Director

February 21, 2024

Anthony Cogliandro, City Council President Revere City Hall 281 Broadway Revere, MA 02151

RE: Certification of Free Cash – June 30, 2023

Dear Council President Cogliandro,

I am pleased to inform you that the City has received its annual certification of Free Cash from the Department of Revenue. The General Fund Free Cash has been certified at \$3,665,974 and the Water and Sewer Enterprise Fund has been certified at \$284,320. As you may know, the certification of free cash is a calculation of available funds to the City as a result of FY2023 operations.

Free cash is a revenue source that results from the calculation, as of July 1, of a community's remaining, unrestricted funds from its operations of the previous fiscal year based on the balance sheet as of June 30. It typically includes actual receipts in excess of revenue estimates and unspent amounts in departmental budget line items for the year just ending, plus unexpended free cash from the previous year.

In accordance with ordinances of the City of Revere, I am requesting transfers from free cash to the following accounts.

- Transfer of \$549,896 to the General Fund Stabilization Fund from General Fund Free Cash.
- Transfer of \$733,195 to the Capital Improvement Stabilization Fund from General Fund Free Cash.
- Transfer of \$250,000 to the Other Post Employment Benefit Trust Fund from General Fund Free Cash.
- Transfer of \$366,597 to the Affordable Housing Trust Fund.
- Transfer of \$42,648 to the Water and Sewer Stabilization Fund from Water and Sewer Free Cash.

These transfers will continue to increase the City's Stabilization Funds and OPEB Trust Fund balances. Specifically, the City will have in excess of \$9.8 million in the General Stabilization Fund, \$5.1 million in the Water and Sewer Stabilization Fund, \$1 million in the Capital Improvement Trust Fund, \$1.1 million in the Affordable Housing Trust Fund, and over \$1.9 million in the OPEB Trust Fund.

I will be in attendance at the next City Council meeting to answer any questions on this matter.

Best regards,

Cc:

Richard Niscay CFO/ City Auditor/ Budget Director

Patrick Keefe, Mayor Assunta Newton, Assistant Budget Director



City of Revere CFO/City Auditor/Budget Director

281 Broadway Revere, MA 02151 Tel: (781) 286-8131

Richard Viscay CFO/City Auditor/Budget Director

MEMORANDUM To: Mayor Patrick Keefe From: Richard Viscay Cc: Assunta Newton, Assistant Budget Director Date: February 21, 2024 RE: Verification of Available Funds for Authorization and Transfer

The attached request asks that funds be transferred as follows:

FROM:	Certified Water/Sewer free cash (604309-596000) Available Balance: \$ 284,320	\$42,648	
TO:	Enterprise Fund Stabilization (84401-497000) Current Balance: \$ 5,146,923		\$42, 648

Based on the amount available as of February 21, 2024, there are sufficient funds to support such a transfer.

Account verified by Reviewed by

15.a

For Audit Use Only:

CO#_____ DATE_____ ENTRIES MADE BY_



City of Revere CFO/City Auditor/Budget Director

281 Broadway Revere, MA 02151 Tel: (781) 286-8131

Richard Viscay CFO/City Auditor/Budget Director

		MEMORANDUM				
To:Mayor Patrick KeefeFrom:Richard ViscayCc:Assunta Newton, Assistant Budget DirectorDate:February 21, 2024RE:Verification of Available Funds for Authorization and Transfer						
The at	ached reque	est asks that funds be transferred as follows:				
	FROM:	Certified free cash (019909-596000) Available Balance: \$ 3,665,974	\$1,899,688			
	TO:	General Fund Stabilization (84151-497000) Current Balance: \$ 9,291,942		\$549,896		
	TO:	Capital Improvement Stabilization (84111-497000) Current Balance: \$ 352,325		\$733,195		
	TO:	Other Post-Employment Benefits Stabilization (84131-497000) Current Balance: \$ 1,673,859		\$250,000		
	TO:	Affordable Housing Trust Fund (84201-497000) Current Balance: \$ 776,345		\$366,597		

Based on the amount available as of February 21, 2024, there are sufficient funds to support such a transfer.

Account verified by
Account vernied by
Reviewed by
\mathbf{V}

For Audit Use Only:

CO#_____ DATE_____ ENTRIES MADE BY___

15.a

An Ordinance Further Amending Food Truck Regulations

Be it ordained by the City of Revere as follows:

<u>Section 1.</u> Section 5.10.050A – Areas and hours of operation, limitations of the Revised Ordinances of the City of Revere is hereby amended by striking the following locations: 6. Broadway, east side only, north of Cheever Street and south of Hyde Street, not to exceed two food trucks at this location at any one time. and 7. Broadway, east side only, north of Hyde Street and South of Pleasant Street, not to exceed one food truck at this location at any one time;

<u>Section 2.</u> Section 5.10.050A - Areas and hours of operation, limitations of the Revised Ordinances of the City of Revere is hereby amended by changing number 8 to 6.

Ashley Melnik

From: Sent:	Julie DeMauro Thursday, February 22, 2024 12:12 PM
То:	Ashley Melnik
Cc:	Tom Skwierawski
Subject:	Council Letter of Support
Attachments:	LOS RAISE COUNCIL.docx
Follow Up Flag:	Follow up
Flag Status:	Flagged

Ashley,

Please forward this letter of support request to Council President Cogliandro,

Council President Cogliandro,

The City of Revere was encouraged to apply for federal funding through the US Department of Transportation's Rebuilding American Infrastructure with Sustainability and Equity (RAISE) discretionary grant program. DPCD is requesting a letter of support from you and the City Council for this application.

The purpose of this grant is similar to the Reconnecting Communities and Neighborhood Grant that Revere submitted in September. The main objective will be to address and eliminate or minimize a number of existing barriers to east-west multimodal connections that run through the Revere community. These primarily involve the Routes 1A and 60 highway corridors that currently separate many of our neighborhoods, from each other, transit, employment and educational opportunities, goods and civic services.

The grant will also look at the connections and impacts that a future commuter rail station can have on regional traffic on the local roadways of Revere and Bell Circle. I have edited the LOS that was drafted for the Council in September for the Reconnecting Communities Grant for your review. The letter that was drafted was not returned in time for the grant submission. Please feel free to edit and or add additional content. If you should have any questions please feel to reach out to me or Tom. If we have the Council's support for this grant application, please return a signed LOS to us by Tuesday February 27th, 2024.

Thank you for your consideration of this request Julie

Attachment: LateCommunicationFromJulieDeMauro02262024(24-098:American Infrastructure Grant Program)

Secretary Pete Buttigieg US Department of Transportation 1200 New Jersey Ave, SE Washington, DC 20590 United States

Dear Secretary, Buttigieg,

As the President of the Revere City Council, I am writing to you on behalf of my constituents in Revere to express our endorsement of the City of Revere's US Department of Transportation Rebuilding American Infrastructure with Sustainability and Equity (RAISE) discretionary grant program application. As elected officials of this diverse City we strive to provide access and opportunities for all our residents that we serve through advocacy on both the state and local level. One area in which the Council consistently advocates for relief on behalf of its residents is related to traffic congestion and reduction. The City of Revere is a Gateway City, and with its place in the Commonwealth's transportation system, our city is plagued with traffic congestion, noise and air pollution that is increasingly problematic along Route 60 and Route 1A corridors.

As our city's population continues to grow, the demand for better infrastructure for all travel modes is necessary to create an equitable and accessible transportation system that provides cross-town connections, safer roadways and reduces pollution. Routes 60 and 1A's placement within the city has divided neighborhoods from each other and has cut off convenient and assessable access to Revere's educational facilities and other civic offices.

A grant award from the Federal Highway Administration would allow for our city planners to identify local and regional solutions to mitigate the negative impacts that the traffic has had on our residents' mobility, health, and economic vitality. It will also reconnect the city with the removal of the barriers within the transportation network, creating safer and convenient crosstown connections that includes multimodal infrastructure.

In closing, I am in full support of the 'City of Revere's US Department of Transportation Rebuilding American Infrastructure with Sustainability and Equity (RAISE) discretionary grant program application. We thank you and your staff for their consideration of this application.

Sincerely

RHS PROJECT SCHEDULE SUMMARY

SCHEMATIC DESIGN / FEASIBILITY STUDY COMPLETION SEQUENCE

1	CONFIRM REIMBURSEMENT RATE W/ MBSA FOR 4C NOTIFICATION	2/12/2024	2/17/2024	Complete
2	SUBMIT PFA VOTE LANGUAGE TO MSBA	2/12/2024	2/17/2024	In review w/ City
3	SUBMIT SCHEMATIC DESIGN SUBMISSION NOTIFICATION (4C)	2/15/2024	2/15/2024	Complete
4	SUBMIT SCHEMATIC DESIGN TO MSBA	2/29/2024	2/29/2024	
5	MSBA ISSUES REVIEW COMMENTS	3/1/2024	3/22/2024	21 day window
6	MSBA FACILITIES ASSESSMENT SUB-COMMITTEE MEETING ("FAS")	3/13/2024	3/27/2024	
7	PROJECT SCOPE & BUDGET CONFERENCE CALL	TBD		
8	MSBA BOARD MEETING	4/24/2024	4/24/2024	
9	MSBA ISSUES BOARD ACTION LETTER	4/25/2024	4/25/2024	Day after Board approval
10	MSBA ISSUES PROJECT SCOPE & BUDGET AGREEMENT ("PS&B")	4/25/2024	5/2/2024	Within a week of Board approval
11	CITY EXECUTES PS&B	5/6/2024	5/13/2024	
12	SUBMIT VOTE RESULTS TO MSBA	5/7/2024	5/14/2024	
13	MSBA ISSUES PROJECT FUNDING AGREEMENT ("PFA")	5/8/2024	5/22/2024	
14	CITY EXECUTES PROJECT FUNDING AGREEMENT	5/13/2024	5/27/2024	Debt authorization
15	SBC EXECUTES CONTRACT AMENDMENTS / NOTICE TO PROCEED	6/1/2024	6/30/2024	

26.a

PERKINS EASTMAN REVERE HIGH SCHOOL



RHS PROJECT SCHEDULE SUMMARY

DESIGN DEVELOPMENT / CONSTRUCTION DOCUMENTS / CONSTRUCTION / CLOSEOUT

PERMITTING (TO BE EXPANDED)	3/1/2024	3/2/2025	
DESIGN DEVELOPMENT	6/1/2024	1/31/2025	
BID PACKAGE 1: SITE ENABLING, DEMO, ABATEMENT	1/31/2025	3/1/2025	
60% CONSTRUCTION DOCUMENTS	2/1/2025	4/30/2025	
BID PACKAGE 2: SITE, FOUNDATIONS, CONCRETE, STEEL	5/1/2025	5/31/2025	
90% CONSTRUCTION DOCUMENTS	5/1/2025	7/31/2025	
FINAL CONSTRUCTION DOCUMENTS	8/1/2025	10/31/2025	
BID PACKAGE 3: ENVELOPE/MEP/INTERIORS/REMAINING	11/1/2025	1/1/2026	
TARGET: FINAL GMP	1/31/2026	3/15/2026	
CONSTRUCTION			
SITE PREP MOBILIZATION	3/2/2025	5/1/2025	
FULL MOBILIZATION	6/1/2025	5/7/2028	
SUBSTANTIAL COMPLETION	6/16/2028	6/16/2028	
FF&E / TECHNOLOGY INSTALLATIONS	5/16/2028	7/31/2028	
SCHOOL OPENING (FULL OCCUPANCY)	8/1/2028	8/1/2028	Exact o



date TBD

RHS PROJECT PENDING VOTE LANGUAGE (PFA/DEBT AUTHORIZATION)

To see if the City will vote to appropriate, borrow or transfer from available funds, an amount of money to be expended under the direction of the Revere High School Building Committee for construction of the new Revere High School at 190 Veterans of Foreign Wars Parkway, [which school facility shall have an anticipated useful life as an educational facility for the instruction of school children of at least 50 years], and for which the City may be eligible for a school construction grant from the Massachusetts School Building Authority ("MSBA"). The City acknowledges that the MSBA's grant program is a non-entitlement, discretionary program based on need, as determined by the MSBA, and any project costs the City incurs in excess of any grant approved by and received from the MSBA shall be the sole responsibility of the City. Any grant that the City may receive from the MSBA for the Project shall not exceed the lesser of (1) 74.52 percent (%) of eligible, approved project costs, as determined by the MSBA, or (2) the total maximum grant amount determined by the MSBA.

MOTION/VOTE/ORDER

That the City of Revere appropriate the amount of four hundred ninety three million, two hundred seventeen thousand, nine hundred and one (\$493,217,901) Dollars for the purpose of paying costs of construction of the new Revere High School at 190 Veterans of Foreign Wars Parkway, including the payment of all costs incidental or related thereto (the "Project"), [which school facility shall have an anticipated useful life as an educational facility for the instruction of school children for at least 50 years], and for which the City of Revere may be eligible for a grant from the Massachusetts School Building Authority ("MSBA"), said amount to be expended under the direction of the Revere High School Building Committee. To meet this appropriation the City of Revere, is authorized to borrow said amount under M.G.L. Chapter 44, or pursuant to any other enabling authority. The City of Revere acknowledges that the MSBA's grant program is a non-entitlement, discretionary program based on need, as determined by the MSBA, and any project costs the City of Revere incurs in excess of any grant approved by and received from the MSBA shall be the sole responsibility of the City of Revere; provided further that any grant that City of Revere may receive from the MSBA for the Project shall not exceed the lesser of (1) 74.52 percent (%) of eligible, approved project costs, as determined by the MSBA, or (2) the total maximum grant amount determined by the MSBA; [provided that any appropriation hereunder shall be subject to and contingent upon an affirmative vote of the City to exempt the amounts required for the payment of interest and principal on said borrowing from the limitations on taxes imposed by M.G.L. 59, Section 21C (Proposition 2½)]; and that the amount of borrowing authorized pursuant to this vote shall be reduced by any grant amount set forth in the Project Funding Agreement that may be executed between the City of Revere and the MSBA.

PERKINS EASTMAN REVERE HIGH SCHOOL



