

TRAIL USE

- Hiking
- **Equestrians**
- Bicycles
- **Dogs Controlled**
- No Campfires
- **No Motor Vehicles**

TRAIL INFORMATION

Approximate Conditions

Round-Trip Length 5.2 mi

Typical Grade 5%

Maximum Grade 15%

Total Elevation Gain 500 ft

Typical Width 24 in

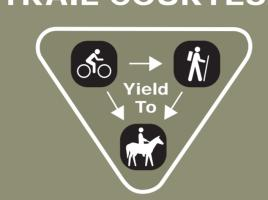
Soil **Surface Type**


LEGEND

Auto & Horse **Trailer Parking**

Distance Interval

TRAIL COURTESY





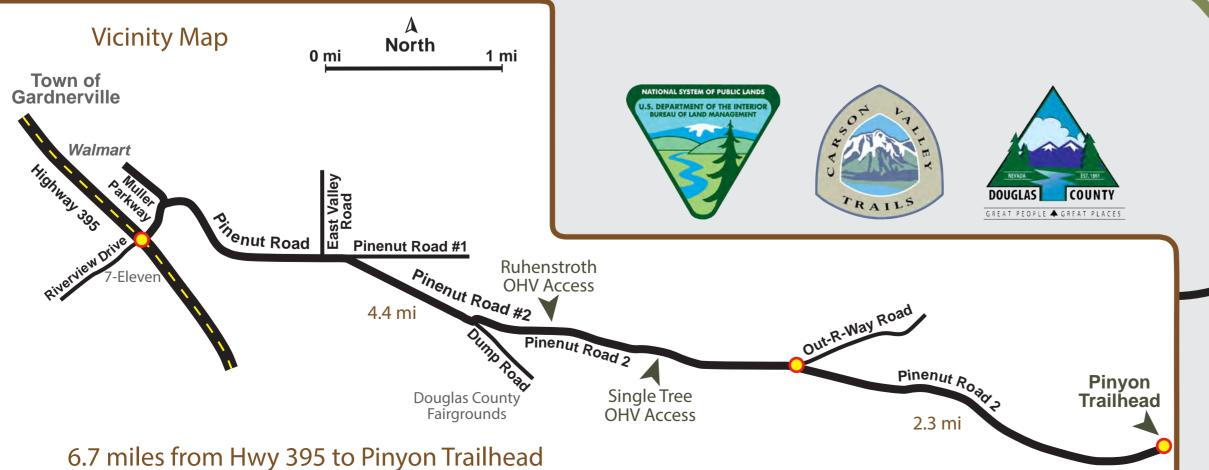
Loop Junction 5860 ft Rocky Poin West Ridge Highest Elevation 6060 ft

> Trailhead to Loop Junction is 1.1 miles

North 500 ft 0 ft



Loop is 3.0 miles



Pinyon Trailhead 5700 ft

Pinenut Road 2 To Hwy 395/ Gardnerville: 6.7 miles